

**PHASE I
ENVIRONMENTAL SITE ASSESSMENT**

**Commercial and Light Industrial Development
Area North of Prairie Street Between Corbin and Shirley Avenues
Northridge, California**

AES Project No. 02-225

**June 13, 2002
Revised
July 15, 2002**

Submitted To:

**PLANNING ASSOCIATES, INC.
4040 Vineland Avenue, Suite 108
Studio City, California 991604**

Prepared By:

**AMERICAN ENVIRONMENTAL SPECIALISTS, INC.
7400 Center Avenue, Suite #113
Huntington Beach, California 92647
(714) 379-3333**

PREPARED BY:

Kristen Williamson, REA No. 06451

REVIEWED BY:

James F. McClung, Jr. - President AES
REA No. 05032

EXECUTIVE SUMMARY

This report describes the results of a Phase I Environmental Site Assessment of the area north of Prairie Street between Corbin and Shirley Avenues in Northridge, California (Figures 1 and 2). The purpose of the assessment was to provide Planning Associates, Inc. with information regarding potential areas of environmental concern that may be associated with past and/or current land use, both on and in the vicinity of the property.

A site and area reconnaissance was conducted on May 28, 2002. The property consists of fourteen parcels developed with several buildings occupied by commercial and light industrial businesses. The interiors of the buildings were not observed during the site reconnaissance. Table 1 summarizes the addresses of the site buildings and the current occupants.

According to the City of Los Angeles Fire Department records, chemical compounds, including hazardous materials are or were used at least nine of the site addresses. The chemical compounds include motor oil, freon, propane, kerosene, paint thinner, lacquer thinner, resins, solvents, ink, and chlorine compounds used in pool maintenance, compounds containing potassium hydroxide, sodium hydroxide, potassium carbonate, sulfuric acid, hexane, photo development chemicals, and isopropyl alcohol. Tables 1 and 2 summarize the hazardous materials in either current or former use at the nine addresses.

Commercial property is west of the site area, across Corbin Avenue, north of the site, and east of the site, across Shirley Avenue. Light Industrial property is south of the site, across Prairie Street. The site and surrounding area were developed in the late 1960s and early 1970s. Prior to development, the site was used for agriculture.

Environmental Data Resources, Inc. (EDR) was retained to perform an environmental database search for locations identified as hazardous substance and/or hazardous waste facilities near the subject property. Two of the site addresses are identified as RCRIS Small Quantity Generators. Aton Laboratory is located at 9345 Melvin Avenue, in the strip mall in the northwest corner of the site and is also on the HAZNET Database. There are no violations reported for the facility. According to the databases, Aton Laboratory has disposed of liquids with chromium VI, metal sludge, alkaline solution with metals, and other inorganic solid waste.

Teledyne Systems is identified at 9300 and 9310 Corbin Avenue, the current location of Modern Wholesale Electric and The Sports Section. The addresses are also on the FINDS and HAZNET databases. No violations have been reported for the facility. According to the databases, Teledyne disposed of oxygenated, halogenated, and hydrocarbon solvents and other off-specification, aged, or surplus organics.

A review of information available at the Los Angeles City Fire Department (LAFD) indicates that underground storage tanks have not been registered at the site addresses.

EDR identified several facilities located within the search distances specified in the American Society for Testing and Materials (ASTM); Standard Practice for Environmental Site Assessments: Phase I Site Assessment Process: ASTM Designation E1527-94. Based on the reported information, the off-site facilities identified by EDR do not constitute a “recognized environmental condition” as defined by ASTM.

Several light industrial operations occur at the site and many hazardous compounds are either currently used or have been used at the site. This assessment did not identify evidence of a reported spill or release of the hazardous compounds used at the site. AES recommends that if the site use changes from light industrial or if the buildings are demolished, that a site assessment that includes soil sampling be conducted.

TABLE OF CONTENTS

1.0	Introduction	1
1.1	Purpose	1
1.2	Limitations and Exceptions of Assessment	1
1.3	Limiting Conditions and Methodology.....	1
2.0	Site Description.....	2
2.1	Site Location.....	2
2.2	Site and Vicinity Characteristics	2
2.3	Site Improvements.....	2
2.4	Environmental Liens	2
2.5	Current Uses of the Property	2
2.6	Past Uses of the Property.....	3
2.7	Current And Past Uses Of Adjoining Property.....	3
3.0	Records Review	3
3.1	Regulatory Agency Database Search.....	3
3.2	Physical Setting.....	6
3.3	Historical Use	6
4.0	Results Of Assessment	6
4.1	Hazardous Substances In Connection with Identified Uses	6
4.2	Hazardous Substances and Unidentified Containers	7
4.3	Indications of Storage Tanks	7
4.4	Indications of PCBs	7
4.5	Indications of Solid Waste	7
4.6	Results Of Suspect ACM Observations.....	7
4.7	Lead-Based Paint.....	7
4.8	Radon.....	7
4.9	Other Conditions of Concern	7
5.0	Summary and Conclusions	8
6.0	References	9
Appendices		
	Appendix “A” Figures	
	Appendix “B” Tables	
	Appendix “C” Site Photographs	
	Appendix “D” EDR Report	

PHASE I ENVIRONMENTAL ASSESSMENT

Commercial and Light Industrial Development

Northridge, California

1.0 INTRODUCTION

This report presents the results of a Phase I Environmental Assessment (ESA) conducted in May and June 2002 of the commercial and light industrial area located north of Prairie Street between Corbin and Shirley Avenues in Northridge, California. The Phase I ESA report was prepared for Ms. Carrie Riordan of Planning Associates, Inc. (client). This assessment was performed in accordance with the "Standard Practice for Environmental Site Assessments: Phase I Environmental Site Assessment Process," issued by the American Society for Testing and Materials (ASTM Standard E1527-00).

1.1 Purpose

The purpose of the Phase I Environmental Assessment was to provide the client with information regarding potential areas of environmental concern that may be associated with past and/or current land use, both on and in the vicinity of the property.

1.2 Limitations and Exceptions of Assessment

American Environmental Specialists, Inc. (AES) is committed to providing quality, consulting services. However, Phase I Site Assessment work is not an exact science. The possibility of field and general conditions, beyond the control of AES, that affect our work or that present a concern for the safety of our employees, our consultants, building occupants, and the public at the site, and insurance constraints, requires that we qualify the services we provide with the following limitations:

Reasonable effort is made by AES personnel to locate all suspect hazardous materials. However, for any facility the existence of unique or concealed hazardous materials and underground storage tanks are a possibility.

This report was based on those conditions observed on the day(s) the field evaluation was accomplished. In the event that changes in the nature of the property have occurred, or additional relevant information about the property is subsequently discovered, the findings and recommendations contained in this report may not be valid unless these changes and additional relevant information are reviewed and the conclusion of this report is modified and verified in writing.

1.3 Limiting Conditions and Methodology Used

The assessment was performed by Kristen Williamson, a California Registered Environmental Assessor with AES. The scope of services for this project was limited to the following tasks:

- A drive-by site reconnaissance performed to identify areas of potential environmental concern on the subject property. Access to the interiors of the buildings was not provided.
- Survey of the site vicinity to see if hazardous substances were observed or if conditions existed which could impact the site;
- A review of U.S. Geological Survey (USGS) topographic maps, aerial photographs, Los Angeles Fire Department records, and other available documents to assess past land usage as it relates to the environmental condition of the property;
- A review of public records to identify sites of environmental concern on or within a radius of the site as determined by ASTM.

2.0 SITE DESCRIPTION

2.1 Site Location

The site area is located north of Prairie Street between Corbin and Shirley Avenues in Northridge, California. Northridge is an unincorporated area in the city of Los Angeles. Figures 1 and 2 show the site location.

2.2 Site and Vicinity Characteristics

The site is comprised of fourteen parcels zoned by the city of Los Angeles for light industrial development. Commercial and light industrial properties are north, east, south, and west of the site.

2.3 Site Improvements

The property is improved with multiple buildings occupied by commercial and light industrial businesses. The buildings are separated by driveways alleyways, and parking areas. Melvin Avenue runs north to south through the center of the site area, dividing the site area approximately in two.

2.4 Environmental Liens

At the present time, California does not have “State Super Lien Regulations”; whereby, there would be a state-imposed priority encumbrance against real property in order for California to recover the costs associated with a hazardous waste cleanup.

2.5 Current Uses of the Property

The site use is light industrial and commercial. Table 1 lists the address, current occupant, and known hazardous materials usage for the site addresses.

2.6 Past Uses of the Subject Property

The site area was originally developed with the current site buildings around 1970. Prior to construction of the current site buildings, the site use was agricultural.

2.7 Current and Past Uses of Adjoining Properties

A K-Mart store is north of the site. The Northridge Fashion Center, a retail shopping mall is east of the site, across Shirley Avenue. Washington Mutual Bank is west of the site, across Corbin Avenue. A Northrop Grumman facility is south of the site, across Prairie Street. The Northrop Grumman facility is used for the design, production, and testing of components for guidance, identification, and control systems used in military aerospace applications.

The Northrop Grumman facility was built in 1966. Prior to 1966, the property use was agricultural. The USGS map shows an oil tank on the Northrop Grumman property in 1952. The oil tank was likely aboveground and associated with the agricultural activities on the property. Previous site assessments of the Northrop Grumman property did not identify records for the tank.

The Northridge Fashion Center buildings and the K-Mart building were constructed between 1967 and 1974. The Washington Mutual Bank Building was constructed between 1975 and 1989. Prior to the development of the adjoining properties, the adjoining property use was agricultural.

3.0 RECORDS REVIEW

3.1 Regulatory Agency Database Search

Environmental Data Resources, Inc. (EDR) was retained to perform an environmental database search for locations identified as hazardous substance and/or hazardous waste sites near the subject property. The search distance from the site was determined by ASTM standards. The EDR report contains additional lists beyond those specified in ASTM, which are discussed below if environmental concerns were noted. The complete EDR report including the names and descriptions of the agency lists searched, the search distance from the site, and the date the list was last updated is presented in Appendix D.

Regulatory List	ASTM Search Distance
Federal NPL	1 mile
Federal CERCLIS List	0.5 mile
Federal CERCLIS-NFRAP List	Property and Adjoining Properties
Federal RCRA CORRACTS TSD Facilities List	1.0 Mile
Federal RCRA Generators List	Property and Adjoining Properties
Federal ERNS List	Site Only
Annual Work Plan	1.0 Mile

CalSites	1.0 Mile
State Landfill or Solid Waste Disposal Lists	0.5 mile
State LUST	0.5 mile
State registered UST List	Property and Adjoining Properties

EDR did not identify properties within the specified search radius on the following lists:

- National Priorities List (NPL)
- CERCLIS and CERCLIS-NFRAP Databases
- Emergency Response Notification System (ERNS)
- Federal RCRA Generators List
- Annual Work Plan Database
- State Registered UST List
- State Landfill or Solid Waste Disposal Lists

Two of the site addresses are identified on the RCRIS Small Quantity Generators List. Aton Laboratory is located at 9345 Melvin Avenue, in the strip mall in the northwest corner of the site and is also on the HAZNET Database. There are no violations reported for the facility. According to the databases, Aton Laboratory has disposed of liquids with chromium VI, metal sludge, alkaline solution with metals, and other inorganic solid waste.

Teledyne Systems Company is identified at 9300 and 9310 Corbin Avenue, the current location of Modern Wholesale Electric and The Sports Section. The addresses are also on the FINDS and HAZNET databases. No violations have been reported for the facility. According to the databases, Teledyne disposed of oxygenated, halogenated, and hydrocarbon solvents and other off-specification, aged, or surplus organics.

A summary of the facilities located within the ASTM-specified search radius identified by EDR search is summarized below.

RCRA TSD and CORRACTS Databases

The RCRA CORRACTS database is a listing of handlers with RCRA corrective action activity. The RCRA TSD database includes selected information for facilities that generate, store, treat, or dispose of hazardous waste. EDR identified one RCRA TSD and RCRA CORRACTS facility within a one-mile radius of the site. The facility, Cirtec Division of Interlink Corporation, is located about a mile southwest of the site area. The facility has been assigned a low corrective action priority.

RCRA Generators Database

Two of the adjacent properties are on the RCRA Generators list. The Northrop Grumman facility (identified as Litton Guidance and Control) is located south of the site area, across Prairie Street and is a large quantity generator. The facility is also on the HAZNET and FINDS databases. No

violations have been reported for the facility. According to the databases, Northrop Grumman has disposed of oxygenated, halogenated, and hydrocarbon solvents and other off-specification, aged, or surplus organics.

Great Western Bank (also identified as Washington Mutual) is located west of the site area, across Corbin Avenue and is identified as a small quantity generator. They are also on the HAZNET, FINDS, and HIST UST databases. The HIST UST database identifies properties where one or more USTs have been removed. No violations are reported for the facility. According to the databases, the facility disposed of liquids with halogenated organic compounds, laboratory waste chemicals, waste oil, and tank bottom waste. Four USTs were previously operated at the facility. Three of the USTs contained gasoline and one contained diesel fuel. The USTs were installed in 1980. The year the USTs were removed is not reported. The facility address is not on the LUST list, indicating that there is not a reported leak associated with the former USTs.

Historical UST (HIST UST)

K-Mart (also identified as Penske Auto center), located north of the site area, is on the HIST UST and HAZNET databases. According to the databases, Penske Auto Center disposed of oil/water sludge, aqueous solutions with organic residue, solvent waste, and other organic compounds. The facility also operated a 500-gallon UST that contained waste oil. The UST was installed in 1968 and it is not reported when the UST was removed.

California Leaking Underground Storage Tank (LUST) Report and Cortese List

The California State Water Resources Control Board, in cooperation with the Office of Emergency Services, compiles lists of all leaks of hazardous substances from underground storage tanks in the State of California. The nine regional boards maintain information on all reported leak cases within their jurisdiction, both for those where the regional board and where other local agencies take the lead in overseeing investigations and remedial actions. The California Environmental Protection Agency's Department of Hazardous Materials Data Management collects the nine regional lists and publishes them as one database named LUST.

EDR identified 14 LUST facilities. Twelve of these facilities are also on the Cortese list. No further action is required at eleven of the LUST facilities. The three active LUST facilities are located more than a half-mile from the site area.

Cal-Sites Database

One facility within one-mile of the site is identified on the Cal-Sites database. The facility, Commercial Recovery is located about three-quarters of a mile southwest of the site area. No further action is required at the facility.

Based on the reported locations and status of the identified facilities, they are unlikely to impact soil or groundwater below the site area at this time.

3.2 Physical Setting

According to the current USGS 7.5-Minute Series, Canoga Park, California Topographic Quadrangle (1952, photorevised 1967), the property is located at an elevation of approximately 855 feet above mean sea level. Topography in the area slopes toward the south-southeast. Depth to groundwater below the site area is unknown but is expected to follow topography and flow toward the south-southeast.

3.3 Historical Use

A history of the property from 1929 to the present was constructed and is based on a review of the USGS topographic map and a review of aerial photos. Aerial photographs were reviewed at the California State University, Northridge map library. Photographs were available for the years 1928, 1938, 1949, 1952, 1960, 1975, and 1989. The following table summarizes the findings of the aerial photograph review:

YEAR	SITE USE	SOURCE
1989	Site area developed in current configuration	Aerial Photo
1975	Site developed with most of the current site buildings	Aerial Photo
1967	Site is undeveloped and used for agriculture	USGS Map
1960	Site is undeveloped and used for agriculture	Aerial Photo
1952	Site is undeveloped and used for agriculture	Aerial Photo, USGS Map
1949	Site is undeveloped and used for agriculture	Aerial Photo
1938	Site is undeveloped and used for agriculture	Aerial Photo
1928	Site is undeveloped and used for agriculture	Aerial Photo

4.0 RESULTS OF ASSESSMENT

On May 28, 2002, Ms. Kristen Williamson performed a site reconnaissance to locate areas of potential environmental concern on the property and in surrounding areas. The site reconnaissance did not include the interiors of the buildings. The buildings were observed from the outside, primarily from the street or public right-of-way. Select features and locations were photographed during the reconnaissance and are included in Appendix “C”..

4.1 Hazardous Substances in Connection With Identified Uses

Because the interiors of the site buildings were not viewed, hazardous substances were not observed during the site reconnaissance. However, chemical compounds, including hazardous substances are known to currently be used or have been used in the past at nine of the site addresses.

LAFD records were requested for the sixteen site addresses. They have records or partial records for nine of the site addresses. A portion of the files for four of those addresses were destroyed because the occupant and user of hazardous materials no longer occupies the address. However, the inventory of compounds used was still available. The site address, current occupant, former occupant, and compounds used are summarized on Table 2. Compounds include motor oil, freon, propane, kerosene, paint thinner, lacquer thinner, resins, solvents, ink, chlorine compounds used in pool maintenance, compounds containing potassium hydroxide, sodium hydroxide, potassium carbonate, sulfuric acid, hexane, photo development chemicals, and isopropyl alcohol.

4.2 Hazardous Substance and Unidentified Containers

Unidentified containers were not observed during the site reconnaissance.

4.3 Storage Tanks

According to the LAFD's records, USTs have never been registered at the sixteen site addresses.

4.4 Indications of PCBs

Indications of PCBs were not observed during the site reconnaissance. Several pole-mounted transformers are located along Prairie Street and Melvin Avenue but are not located on the site properties.

4.5 Indications of Solid Waste

Indications of unauthorized dumping or solid waste disposal were not observed during the site reconnaissance.

4.6 Results of Suspect ACM Observations

An asbestos survey was not part of the scope of services for this assessment.

4.7 Lead-Based Paint

Sampling for lead-based paint was not part of this assessment.

4.8 Radon

Testing for radon was not included in the scope of this site assessment.

4.9 Other Conditions of Concern

Other conditions of concern were not identified.

5.0 SUMMARY AND CONCLUSIONS

The following summary is based on a historical review, a search of federal, state, and local records, and a visual assessment of the site:

A site and area reconnaissance was conducted on May 28, 2002. The property consists of fourteen parcels developed with several buildings occupied by commercial and light industrial businesses. The interiors of the buildings were not observed during the site reconnaissance. Table 1 summarizes the addresses of the site buildings and the current occupants.

According to the City of Los Angeles Fire Department records, chemical compounds, including hazardous materials are or were used at least nine of the site addresses. The chemical compounds include motor oil, freon, propane, kerosene, paint thinner, lacquer thinner, resins, solvents, ink, and chlorine compounds used in pool maintenance, compounds containing potassium hydroxide, sodium hydroxide, potassium carbonate, sulfuric acid, hexane, photo development chemicals, and isopropyl alcohol. Tables 1 and 2 summarize the hazardous materials in either current or former use at the nine addresses.

Commercial property is west of the site area, across Corbin Avenue, north of the site, and east of the site, across Shirley Avenue. Light Industrial property is south of the site, across Prairie Street. The site and surrounding area were developed in the late 1960s and early 1970s. Prior to development, the site was used for agriculture.

Environmental Data Resources, Inc. (EDR) was retained to perform an environmental database search for locations identified as hazardous substance and/or hazardous waste facilities near the subject property. Two of the site addresses are identified as RCRIS Small Quantity Generators. Aton Laboratory is located at 9345 Melvin Avenue, in the strip mall in the northwest corner of the site and is also on the HAZNET Database. There are no violations reported for the facility. According to the databases, Aton Laboratory has disposed of liquids with chromium VI, metal sludge, alkaline solution with metals, and other inorganic solid waste.

Teledyne Systems is identified at 9300 and 9310 Corbin Avenue, the current location of Modern Wholesale Electric and The Sports Section. The addresses are also on the FINDS and HAZNET databases. No violations have been reported for the facility. According to the databases, Teledyne disposed of oxygenated, halogenated, and hydrocarbon solvents and other off-specification, aged, or surplus organics.

A review of information available at the Los Angeles City Fire Department (LAFD) indicates that underground storage tanks have not been registered at the site addresses.

EDR identified several facilities located within the search distances specified in the American Society for Testing and Materials (ASTM); Standard Practice for Environmental Site Assessments: Phase I Site Assessment Process: ASTM Designation E1527-94. Based on the reported

information, the off-site facilities identified by EDR do not constitute a “recognized environmental condition” as defined by ASTM.

Several light industrial operations occur at the site and many hazardous compounds are either currently used or have been used at the site. This assessment did not identify evidence of a reported spill or release of the hazardous compounds used at the site. AES recommends that if the site use changes from light industrial or if the buildings are demolished, that a site assessment that includes soil sampling be conducted.

6.0 REFERENCES

Thomas Bros. Maps, 1998, Los Angeles Street Guide & Directory: Thomas Bros. Maps, Irvine, CA.

U.S. Geological Survey (USGS), 1952 and 1967, Canoga Park Quadrangle, California, 7.5-minute series (topographic): USGS, scale 1:24,000, 1 sheet.

EDR Environmental Solutions, Inc., Report for the Site Area, May 31, 2002.

California State University Map Library, Aerial Photographs for 1929, 1938, 1949, 1952, 1960, 1975, and 1989

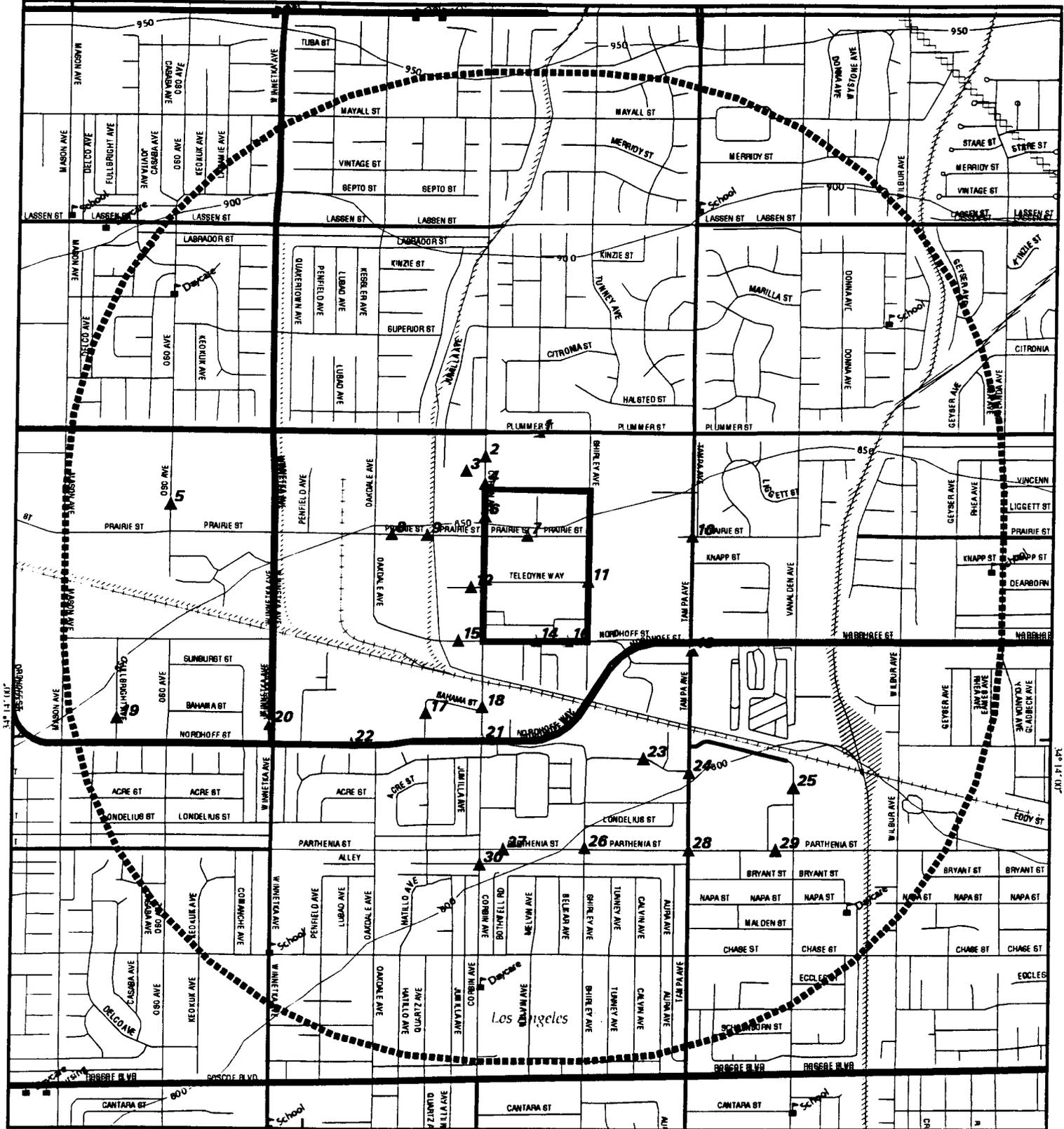
Files available from the Los Angeles City Fire Department, Los Angeles, California

APPENDICES

APPENDIX "A"

SITE FIGURES

118° 34' 00"



118° 34' 00"

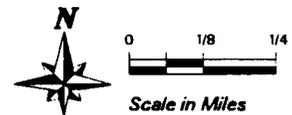
EDR Environmental
Data
Resources, Inc.
100 357 0050

Study Area For Planning Associates



Northridge, CA

- | | | |
|--|---------------|--------------------|
| Listed Sites | Waterways | Water |
| Earthquake Epicenters (Richter 5 or greater) | Railroads | Superfund Sites |
| Search Boundary | Contour Lines | 100-Yr Flood Zones |
| Roads | Pipelines | Wetlands |
| Major Roads | Powerlines | |
| | Fault Lines | |



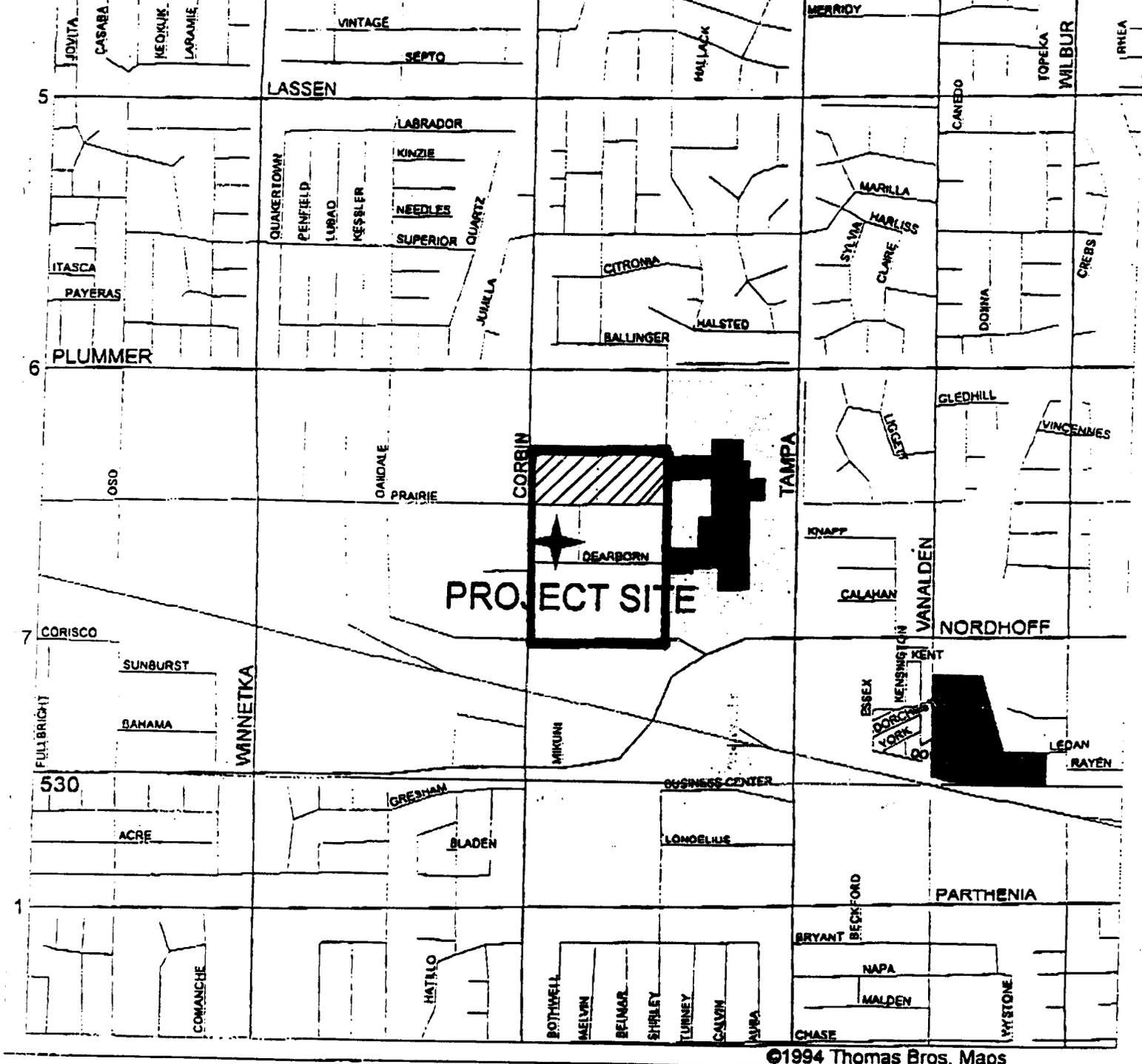
Scale in Miles

APPENDIX "B"

TABLES

TABLE 1
SUMMARY OF SITE ADDRESSES AND CURRENT OCCUPANTS

ADDRESS	CURRENT OCCUPANT	SUMMARY
9300 Corbin Avenue	The Sports Section	Both addresses were formerly occupied by Teledyne Systems and identified as RCRIS Small Quantity Generator (SQG). Teledyne used hazardous materials and disposed of oxygenated, halogenated, and hydrocarbon solvents and other off-specification, aged, or surplus organics
9310 Corbin Avenue	Modern Wholesale Electric	
9324 Corbin Avenue	Northstar Moving Company	Formerly occupied by International Collection and carried a hazardous materials inventory
9330 Corbin Avenue	Kouzoulian's Furniture	Currently uses hazardous materials
19631 Prairie Street	Derco Lithograph Co	Currently uses hazardous materials
19617 - 19619 Prairie Street	Optronics Specialty Co	Currently uses hazardous materials
19607 Prairie Street	Parker Cowling	Formerly occupied by Raphael Studios and used hazardous materials.
19555 Prairie Street	No Sign	
9305 Shirley Avenue	Northridge Arena Soccer/Northridge State Park	
9301 Shirley Avenue	Northridge Tennis Club	
9341 Shirley Avenue	Public Storage	Formerly occupied by Verizon Wireless and stored hazardous materials
9321 Melvin Avenue	Dyna Pump	
9333 Melvin Avenue	Adco Products	Formerly occupied by Northridge Moving and Storage and used/stored motor oil
9345 - 9349 Melvin Avenue	Strip Mall occupied by: Karate Studio JR Carpets Northridge Barber 30-minute income tax Rivadereira Insurance Broker Cigarettes Unlimited Custom Cleaners Custom Signs Savan Filtration P & L Industries Chem Dry Carpet Tech Aton Laboratories Lynch Plumbing APT Security John Watson Landscape Illumination	Swim-Mor Pool and Spa, a former occupant used hazardous materials Aton is identified as a RCRIS-SQG. They have disposed of liquids with chromium VI, metal sludge, alkaline solution with metals, and other inorganic solid waste



VICINITY MAP

SITE: 19601 NORDHOFF STREET

**PLANNING ASSOCIATES, INC.
 4040 VINELAND AVENUE #108
 STUDIO CITY CA 91604**

TABLE 2
SUMMARY OF HAZARDOUS MATERIALS INVENTORY

ADDRESS	CURRENT OCCUPANT	BUSINESS NAME OF INVENTORY USER	INVENTORY				Status		
			Hazardous Material	Type of Material	Annual Quantity				
9300 N. Corbin Ave	The Sport Section	Teledyne Systems	Freon - 1,1,2-Trichloro-1,2,2-Trifluoroethane	Pure Product	240 Gallons	Inactive - 1993			
			Isopropyl Alcohol	Pure Product	240 Gallons	Inactive - 1993			
			Freon - 1,1,2-Trichloro-1,2,2-Trifluoroethane	Waste	160 Gallons	Inactive - 1993			
			Isopropyl Alcohol	Waste	160 Gallons	Inactive - 1993			
9324 N. Corbin Ave	Northstar Moving	International Collection	Water Based Ceramic Glaze (lead oxide)	Pure Product	2500 Gallons	Inactive - 1995			
			Propane	Pure Product	300 Gallons	Inactive - 1995			
			Waste Tile	Waste	550 Pounds	Inactive - 1995			
9330 N. Corbin Ave	Kouzoulian's Furniture	Kouzoulian's Furniture	Lacquer	Pure Product	220 Gallons	Active			
			Lacquer Sealer	Pure Product	110 Gallons	Active			
			Acetone	Pure Product	110 Gallons	Active			
			Motor Oil	Pure Product	50 Gallons	Inactive - 1992			
9349 N. Mevin Ave	Strip Mall	Swim-Mor Pool and Spa	Dry Gantular Chlorine (Calcium Hypochlorite)	Pure Product	12000 Pounds	Inactive - 1991			
			Potassium Monopersulfate	Pure Product	500 Pounds	Inactive - 1991			
			Algazine-80	Pure Product	90 Pounds	Inactive - 1991			
			Muriatic Acid	Pure Product	1200 Gallons	Inactive - 1991			
			Sodium Hypochlorite	Pure Product	2000 Gallons	Inactive - 1991			
			Sodium Dichloro-S-Triazine Trione	Pure Product	6500 Pounds	Inactive - 1991			
			Acetone	Pure Product	55 Gallons	Inactive - 1995			
			Aropol	Pure Product	55 Gallons	Inactive - 1999			
			Naphthalene Distillate Solvent	Pure Product	55 Gallons	Inactive - 1999			
			Resin Ashland	Pure Product	110 Gallons	Inactive - 1999			
			Kerosene	Pure Product	200 Gallons	Inactive - 1994			
			Lacquer Thinner	Pure Product	120 Gallons	Inactive - 1994			
19607 Prairie Street	Parker Cowing	Raphael Studios	Paint Thinner	Pure Product	110 Gallons	Inactive - 1994			
			Liquid Nitrogen	Pure Product	5200 cubic feet	Active			
			Isopropyl Alcohol	Pure Product	12 gallons	Inactive - 1996			
			Cronalar Fixer Concentrate A	Pure Product	45 Gallons	Inactive - 1996			
			Cronalar Fixer Concentrate B	Pure Product	1 gallon	Inactive - 1996			
			Lith 20 Black Satin Opaque	Pure Product	45 Gallons	Inactive - 1996			
			Crovex Activator with Potassium Hydroxide	Pure Product	55 Gallons	Inactive - 1996			
			Hydroquinone	Pure Product	5 Gallons	Inactive - 1996			
			Kodak Developer D8	Pure Product	4 Gallons	Inactive - 1996			
			Ammonium Hydroxide	Pure Product	100 Pounds	Inactive - 1996			
			Sodium Hydroxide Pellets	Pure Product	2 gallons	Inactive - 1996			
			CE 8040-P chrome Etchant 40	Pure Product	Unidentified	Inactive - 1996			
			Besine Solvent	Pure Product	Unknown	Inactive - 1996			
			Household Oil	Pure Product	Unknown	Inactive - 1996			
			19631 Prairie Street	Defco Lithograph	Defco Lithograph	Waste Ink	Waste	110 Gallons	Active
						Super Klene	Mixture	110 Gallons	Active
Blanket Wash	Mixture	100 Gallons				Active			
Oil Base Solvent	Pure Product	100 Gallons				Active			
9341 Shirley Avenue	Public Storage	Verizon Wireless	Battery Electrolyte with sulfuric acid	Pure Product	82 Gallons	Active			

APPENDIX "C"
SITE PHOTOGRAPHS



Photograph 1: Front of Strip Mall at 9345 – 9349 Melvin Avenue



Photograph 2: Rear of Strip Mall



Photograph 3: Kouzouian's Furniture (9330 Corbin Avenue)



Photo 4: Modern Wholesale Electric and The Sports Section (9300 & 9310 Corbin Avenue)



Photograph 5: Defco Lithograph (19631 Prairie Street)



Photograph 6 Parker Cowing (19607 Prairie Street)



Photograph 7: Adco Products (9333 Melvin Avenue)



Photograph 8: Public Storage (9341 Shirley Avenue)

APPENDIX “D”

EDR REPORT

The EDR Area Study Report

Study Area
Planning Associates
Northridge, CA 91325

May 31, 2002

Inquiry number 780548.2r

The Source For Environmental Risk Management Data

3530 Post Road
Southport, Connecticut 06490

Nationwide Customer Service

Telephone: 1-800-352-0050
Fax: 1-800-231-6802
Internet: www.edrnet.com

EXECUTIVE SUMMARY

A search of available environmental records was conducted by Environmental Data Resources, Inc. (EDR).

TARGET PROPERTY INFORMATION

ADDRESS

PLANNING ASSOCIATES
NORTHRIDGE, CA 91325

DATABASES WITH NO MAPPED SITES

No mapped sites were found in EDR's search of available ("reasonably ascertainable ") government records within the requested search area for the following databases:

FEDERAL ASTM STANDARD

NPL..... National Priority List
Proposed NPL..... Proposed National Priority List Sites
CERCLIS..... Comprehensive Environmental Response, Compensation, and Liability Information System
ERNS..... Emergency Response Notification System

STATE ASTM STANDARD

AWP..... Annual Workplan Sites
CHMIRS..... California Hazardous Material Incident Report System
Notify 65..... Proposition 65 Records
Toxic Pits..... Toxic Pits Cleanup Act Sites
SWF/LF..... Solid Waste Information System
WMUDS/SWAT..... Waste Management Unit Database
CA BOND EXP. PLAN..... Bond Expenditure Plan

FEDERAL ASTM SUPPLEMENTAL

CONSENT..... Superfund (CERCLA) Consent Decrees
ROD..... Records Of Decision
Delisted NPL..... National Priority List Deletions
HMIRS..... Hazardous Materials Information Reporting System
MLTS..... Material Licensing Tracking System
MINES..... Mines Master Index File
NPL Liens..... Federal Superfund Liens
PADS..... PCB Activity Database System
RAATS..... RCRA Administrative Action Tracking System
TSCA..... Toxic Substances Control Act
FTTS..... FIFRA/ TSCA Tracking System - FIFRA (Federal Insecticide, Fungicide, & Rodenticide Act)/TSCA (Toxic Substances Control Act)

STATE OR LOCAL ASTM SUPPLEMENTAL

AST..... Aboveground Petroleum Storage Tank Facilities
DEED..... List of Deed Restrictions

EDR PROPRIETARY HISTORICAL DATABASES

Coal Gas..... Former Manufactured Gas (Coal Gas) Sites

EXECUTIVE SUMMARY

SURROUNDING SITES: SEARCH RESULTS

Surrounding sites were identified.

Page numbers and map identification numbers refer to the EDR Radius Map report where detailed data on individual sites can be reviewed.

Sites listed in *bold italics* are in multiple databases.

Unmappable (orphan) sites are not considered in the foregoing analysis.

FEDERAL ASTM STANDARD

CERCLIS-NFRAP: As of February 1995, CERCLIS sites designated "No Further Remedial Action Planned" (NFRAP) have been removed from CERCLIS. NFRAP sites may be sites where, following an initial investigation, no contamination was found, contamination was removed quickly without the need for the site to be placed on the NPL, or the contamination was not serious enough to require Federal Superfund Action or NPL consideration. EPA has removed approximately 25,000 NFRAP sites to lift the unintended barriers to the redevelopment of these properties and has archived them as historical records so EPA does not needlessly repeat the investigations in the future. This policy change is part of the EPA's Brownfields Redevelopment Program to help cities, states, private investors and affected citizens to promote economic redevelopment of unproductive urban sites.

A review of the CERC-NFRAP list, as provided by EDR, and dated 11/21/2001 has revealed that there are 2 CERC-NFRAP sites within the searched area.

<u>Site</u>	<u>Address</u>	<u>Map ID</u>	<u>Page</u>
METALS TECHNOLOGY INC	8955 QUARTZ AVE	17	56
<i>CIRTEC DIV OF INTERLINK CORP</i>	<i>8944 FULLBRIGHT</i>	<i>19</i>	<i>61</i>

CORRACTS: CORRACTS is a list of handlers with RCRA Corrective Action Activity. This report shows which nationally-defined corrective action core events have occurred for every handler that has had corrective action activity.

A review of the CORRACTS list, as provided by EDR, and dated 11/14/2001 has revealed that there is 1 CORRACTS site within the searched area.

<u>Site</u>	<u>Address</u>	<u>Map ID</u>	<u>Page</u>
<i>CIRTEC DIV OF INTERLINK CORP</i>	<i>8944 FULLBRIGHT</i>	<i>19</i>	<i>61</i>

RCRIS: The Resource Conservation and Recovery Act database includes selected information on sites that generate, store, treat, or dispose of hazardous waste as defined by the Act. The source of this database is the U.S. EPA.

A review of the RCRIS-TSD list, as provided by EDR, and dated 12/01/2001 has revealed that there is 1 RCRIS-TSD site within the searched area.

<u>Site</u>	<u>Address</u>	<u>Map ID</u>	<u>Page</u>
<i>CIRTEC DIV OF INTERLINK CORP</i>	<i>8944 FULLBRIGHT</i>	<i>19</i>	<i>61</i>

EXECUTIVE SUMMARY

RCRIS: The Resource Conservation and Recovery Act database includes selected information on sites that generate, store, treat, or dispose of hazardous waste as defined by the Act. The source of this database is the U.S. EPA.

A review of the RCRIS-LQG list, as provided by EDR, and dated 12/01/2001 has revealed that there are 4 RCRIS-LQG sites within the searched area.

<u>Site</u>	<u>Address</u>	<u>Map ID</u>	<u>Page</u>
<i>LITTON GUIDANCE AND CONTROL SY</i>	<i>19601 NORDHOFF STREET</i>	<i>14</i>	<i>48</i>
<i>DRAFT SYSTEMS INC</i>	<i>19791 BAHAMA ST</i>	<i>17</i>	<i>57</i>
<i>3M PHARMACEUTICALS</i>	<i>19901 NORDHOFF ST</i>	<i>22</i>	<i>69</i>
<i>PACIFIC BELL</i>	<i>8707 SHIRLEY AVE</i>	<i>26</i>	<i>83</i>

RCRIS: The Resource Conservation and Recovery Act database includes selected information on sites that generate, store, treat, or dispose of hazardous waste as defined by the Act. The source of this database is the U.S. EPA.

A review of the RCRIS-SQG list, as provided by EDR, and dated 12/01/2001 has revealed that there are 15 RCRIS-SQG sites within the searched area.

<u>Site</u>	<u>Address</u>	<u>Map ID</u>	<u>Page</u>
<i>TELEDYNE SYSTEMS COMPANY</i>	<i>9300 9310 CORBIN</i>	<i>3</i>	<i>11</i>
<i>GREAT WESTERN BANK NORTHRIDGE</i>	<i>9401 CORBIN AVE</i>	<i>4</i>	<i>12</i>
<i>WASTE MANAGEMENT-CHATSWORTH</i>	<i>OSO AVE</i>	<i>5</i>	<i>16</i>
<i>ATON LABS</i>	<i>9345 MELVIN AVE</i>	<i>7</i>	<i>22</i>
<i>LITTON FEDERAL CREDIT UNION</i>	<i>19867 PRAIRIE ST</i>	<i>8</i>	<i>24</i>
<i>EXPRESSLY PORTRAITS INC</i>	<i>9301 TAMPA AVE UNIT 77</i>	<i>10</i>	<i>26</i>
<i>GREAT WESTERN BANK NORTHRIDGE</i>	<i>19735 DEARBORN AVE</i>	<i>12</i>	<i>33</i>
<i>FASHION CARE CLEANERS</i>	<i>9060 TAMPA AVE</i>	<i>13</i>	<i>35</i>
<i>MIRAGE CLEANERS</i>	<i>TAMPA AVE</i>	<i>13</i>	<i>36</i>
<i>NORTHRIDGE AUTO CENTER INC.</i>	<i>19340 NORDHOFF</i>	<i>13</i>	<i>37</i>
<i>NORTHRIDGE TOYOTA</i>	<i>NORDHOFF ST</i>	<i>16</i>	<i>49</i>
<i>TELEDYNE RYAN AERONAUTICAL M S</i>	<i>8920 QUARTZ AVE</i>	<i>17</i>	<i>55</i>
<i>DIODES INCORPORATED</i>	<i>8933 QUARTZ AVE</i>	<i>17</i>	<i>56</i>
<i>CIRTEC DIV OF INTERLINK CORP</i>	<i>8944 FULLBRIGHT</i>	<i>19</i>	<i>61</i>
<i>CHEVRON STATION 90055</i>	<i>CORBIN AVE</i>	<i>21</i>	<i>64</i>

STATE ASTM STANDARD

CAL-SITES: Formerly known as ASPIS, this database contains both known and potential hazardous substance sites. The source is the California Department of Toxic Substance Control.

A review of the Cal-Sites list, as provided by EDR, has revealed that there is 1 Cal-Sites site within the searched area.

<u>Site</u>	<u>Address</u>	<u>Map ID</u>	<u>Page</u>
COMMERCIAL RECOVERY	8933 WINNETKA AVENUE	20	63

EXECUTIVE SUMMARY

CORTESE: This database identifies public drinking water wells with detectable levels of contamination, hazardous substance sites selected for remedial action, sites with known toxic material identified through the abandoned site assessment program, sites with USTs having a reportable release and all solid waste disposal facilities from which there is known migration. The source is the California Environmental Protection Agency/Office of Emergency Information.

A review of the Cortese list, as provided by EDR, has revealed that there are 17 Cortese sites within the searched area.

<u>Site</u>	<u>Address</u>	<u>Map ID</u>	<u>Page</u>
ARCO PRODUCTS COMPANY	9454 CORBIN AVE	2	8
WASTE MANAGEMENT-CHATSWORTH	OSO AVE	5	16
MILLER'S OUTPOST	9301 TAMPA	10	31
EXXON	19260 NORDHOFF ST	13	38
UNOCAL SERVICE STATION #5732	19301 NORDHOFF	13	44
WEST VALLEY TOYOTA INC	19550 NORDHOFF ST	16	52
CHEVRON STATION 9 0055	8900 CORBIN AVE	21	67
3M PHARMACEUTICALS	19901 NORDHOFF ST	22	69
KAHN AIR CONDITIONING	19434 BUSINESS CENTER D	23	76
PRICE CLUB	8801 TAMPA AVE	24	77
PRICE CLUB NORTHRIDGE	8810 TAMPA AVE	24	80
WEST VALLEY REPAIR YARD	8840 VANALDEN AVE	25	82
PACIFIC BELL	8707 SHIRLEY AVE	26	83
MOBIL #11-KAJ	19655 PARTHENIA ST	27	87
1X EXXON USA STORE #73694	19301 PARTHENIA	28	88
RYDER TRANSPORTATION SERVICES	19133 PARTHENIA	29	89
76 PRODUCTS STATION #5740	8659 CORBIN	30	90

LUST: The Leaking Underground Storage Tank Incident Reports contain an inventory of reported leaking underground storage tank incidents. The data come from the State Water Resources Control Board Leaking Underground Storage Tank Information System.

A review of the LUST list, as provided by EDR, and dated 01/17/2002 has revealed that there are 14 LUST sites within the searched area.

<u>Site</u>	<u>Address</u>	<u>Map ID</u>	<u>Page</u>
ARCO #1992	9454 CORBIN AVE	2	9
WASTE MANAGEMENT-CHATSWORTH	OSO AVE	5	16
NORTHRIDGE FASHION CENTER	9301 TAMPA AVE N	10	27
EXXON #7-3417 (FORMER)	19260 NORDHOFF ST	13	40
UNION OIL SERVICE STATION 5732	19301 NORDHOFF ST	13	42
MALIBU GRAND PRIX	19550 NORDHOFF ST	16	50
CHEVRON STATION 90055	CORBIN AVE	21	64
3M PHARMACEUTICALS	19901 NORDHOFF ST	22	69
KAHN AIR CONDITIONING	19434 BUSINESS CENTER D	23	76
PRICE CLUB	8801 TAMPA AVE	24	77
PRICE CLUB SITE	8810 TAMPA AVE	24	80
WEST VALLEY REPAIR YARD	8840 VANALDEN AVE	25	82
PACIFIC BELL	8707 SHIRLEY AVE	26	83
MOBIL #11-KAJ	19655 PARTHENIA ST	27	87

EXECUTIVE SUMMARY

UST: The Underground Storage Tank database contains registered USTs. USTs are regulated under Subtitle I of the Resource Conservation and Recovery Act (RCRA). The data come from the State Water Resources Control Board's Hazardous Substance Storage Container Database.

A review of the UST list, as provided by EDR, and dated 01/17/2002 has revealed that there are 6 UST sites within the searched area.

<u>Site</u>	<u>Address</u>	<u>Map ID</u>	<u>Page</u>
ATLANTIC RICHFIELD CO.--#1992	9454 CORBIN AVE	2	7
TAMPA VENTURES, LTD.	19340 NORDHOFF ST	13	38
TOSCO CORPORATION #30966	19301 NORDHOFF ST	13	41
CHEVRON STATION #9-0055	8900 CORBIN AVE	21	69
3M PHARMACEUTICALS	19901 NORDHOFF ST	22	69
PACIFIC BELL	8707 SHIRLEY AVE	26	83

CA FID: The Facility Inventory Database contains active and inactive underground storage tank locations. The source is the State Water Resource Control Board.

A review of the CA FID UST list, as provided by EDR, has revealed that there are 12 CA FID UST sites within the searched area.

<u>Site</u>	<u>Address</u>	<u>Map ID</u>	<u>Page</u>
K-MART ENTERPRISES	19600 PLUMMER ST	1	5
GREAT WESTERN SAVINGS	9451 CORBIN AVE	2	6
ATLANTIC RICHFIELD CO.	9454 CORBIN AVE	2	8
WASTE MANAGEMENT-CHATSWORTH	OSO AVE	5	16
U K NORTHRIDE INC	9301 TAMPA AVE	10	31
161107C STATION 5732	19301 NORDHOFF ST	13	41
VINCENT F BITETTO JR/RANDEE	19303 NORDHOFF ST	13	46
NORTHRIDGE MGPC	19550 NORDHOFF ST	16	49
CANTEEN CORPORATION	19761 BAHAMA ST	17	57
CORBIN CHEVRON	8900 CORBIN AVE	21	66
WEST VALLEY REPAIR YARD	8840 VANALDEN AVE	25	82
PACIFIC BELL	8707 SHIRLEY AVE	26	83

HIST UST: Historical UST Registered Database.

A review of the HIST UST list, as provided by EDR, and dated 10/15/1990 has revealed that there are 11 HIST UST sites within the searched area.

<u>Site</u>	<u>Address</u>	<u>Map ID</u>	<u>Page</u>
KMART ENTERPRISES	19600 PLUMMER ST	1	5
KIANMAHD/SEPARZADEH/DELIJANI	9454 CORBIN AVE	2	7
GREAT WESTERN SAVINGS	9401 CORBIN AV, NORTHRI	4	14
WASTE MANAGEMENT-CHATSWORTH	OSO AVE	5	16
FIRESTONE	9301 TAMPA AVE	10	30
UNION OIL SERVICE STATION 5732	19301 NORDHOFF ST	13	42
SERVICE STATION 5732	19301 NORDHOFF ST	13	43
MALIBU GRAND PRIX #4	19550 NORDHOFF ST	16	49
90055	8900 CORBIN AVE	21	68
3M PHARMACEUTICALS	19901 NORDHOFF ST	22	69
PACIFIC BELL	8707 SHIRLEY AVE	26	83

EXECUTIVE SUMMARY

FEDERAL ASTM SUPPLEMENTAL

FINDS: The Facility Index System contains both facility information and "pointers" to other sources of information that contain more detail. These include: RCRIS; Permit Compliance System (PCS); Aerometric Information Retrieval System (AIRS); FATES (FIFRA [Federal Insecticide Fungicide Rodenticide Act] and TSCA Enforcement System, FTTS [FIFRA/TSCA Tracking System]; CERCLIS; DOCKET (Enforcement Docket used to manage and track information on civil judicial enforcement cases for all environmental statutes); Federal Underground Injection Control (FURS); Federal Reporting Data System (FRDS); Surface Impoundments (SIA); TSCA Chemicals in Commerce Information System (CICS); PADS; RCRA-J (medical waste transporters/disposers); TRIS; and TSCA. The source of this database is the U.S. EPA/NTIS.

A review of the FINDS list, as provided by EDR, and dated 10/29/2001 has revealed that there are 18 FINDS sites within the searched area.

<u>Site</u>	<u>Address</u>	<u>Map ID</u>	<u>Page</u>
TELEDYNE SYSTEMS COMPANY	9300 9310 CORBIN	3	11
GREAT WESTERN BANK NORTHRIDGE	9401 CORBIN AVE	4	12
ATON LABS	9345 MELVIN AVE	7	22
LITTON FEDERAL CREDIT UNION	19867 PRAIRIE ST	8	24
EXPRESSLY PORTRAITS INC	9301 TAMPA AVE UNIT 77	10	26
GREAT WESTERN BANK NORTHRIDGE	19735 DEARBORN AVE	12	33
FASHION CARE CLEANERS	9060 TAMPA AVE	13	35
MIRAGE CLEANERS	TAMPA AVE	13	36
NORTHRIDGE AUTO CENTER INC.	19340 NORDHOFF	13	37
LITTON GUIDANCE AND CONTROL SY	19601 NORDHOFF STREET	14	48
NORTHRIDGE TOYOTA	NORDHOFF ST	16	49
TELEDYNE RYAN AERONAUTICAL M S	8920 QUARTZ AVE	17	55
DIODES INCORPORATED	8933 QUARTZ AVE	17	56
DRAFT SYSTEMS INC	19791 BAHAMA ST	17	57
CIRTEC DIV OF INTERLINK CORP	8944 FULLBRIGHT	19	61
CHEVRON STATION 90055	CORBIN AVE	21	64
3M PHARMACEUTICALS	19901 NORDHOFF ST	22	69
PACIFIC BELL	8707 SHIRLEY AVE	26	83

TRIS: The Toxic Chemical Release Inventory System identifies facilities that release toxic chemicals to the air, water, and land in reportable quantities under SARA Title III, Section 313. The source of this database is the U.S. EPA.

A review of the TRIS list, as provided by EDR, and dated 12/31/1999 has revealed that there are 2 TRIS sites within the searched area.

<u>Site</u>	<u>Address</u>	<u>Map ID</u>	<u>Page</u>
DRAFT SYSTEMS INC	19791 BAHAMA ST	17	57
3M PHARMACEUTICALS	19901 NORDHOFF ST	22	69

EXECUTIVE SUMMARY

STATE OR LOCAL ASTM SUPPLEMENTAL

DRYCLEANERS: A list of drycleaner related facilities that have EPA ID numbers. These are facilities with certain SIC codes: power laundries, family and commercial; garment pressing and cleaners' agents; linen supply; coin-operated laundries and cleaning; drycleaning plants except rugs; carpet and upholster cleaning; industrial launderers; laundry and garment services.

A review of the CLEANERS list, as provided by EDR, and dated 03/18/2002 has revealed that there are 6 CLEANERS sites within the searched area.

<u>Site</u>	<u>Address</u>	<u>Map ID</u>	<u>Page</u>
FASHION CARE CLEANERS	9060 TAMPA AVE.	13	35
FASHION CARE CLEANERS	9060 TAMPA AVE	13	35
MIRAGE CLEANERS	TAMPA AVE	13	36
DOC MILGROMS CLEANERS	19524 NORDHOFF ST #4	16	49
DOC MILGROM'S CLEANERS	19524 NORDHOFF ST #4	16	49
EURO CLEANERS	8962 CORBIN AVE	18	60

WDS: California Water Resources Control Board - Waste Discharge System.

A review of the CA WDS list, as provided by EDR, and dated 03/18/2002 has revealed that there is 1 CA WDS site within the searched area.

<u>Site</u>	<u>Address</u>	<u>Map ID</u>	<u>Page</u>
3M PHARMACEUTICALS	19901 NORDHOFF ST	22	69

CA SLIC: SLIC Region comes from the California Regional Water Quality Control Board.

A review of the CA SLIC list, as provided by EDR, has revealed that there are 2 CA SLIC sites within the searched area.

<u>Site</u>	<u>Address</u>	<u>Map ID</u>	<u>Page</u>
MICRO MATIC USA, INC.	17991 BAHAMA ST	17	58
3M PHARMACEUTICALS	19901 NORDHOFF ST	22	69

HAZNET: The data is extracted from the copies of hazardous waste manifests received each year by the DTSC. The annual volume of manifests is typically 700,000-1,000,000 annually, representing approximately 350,000-500,000 shipments. Data from non-California manifests & continuation sheets are not included at the present time. Data are from the manifests submitted without correction, and therefore many contain some invalid values for data elements such as generator ID, TSD ID, waste category, & disposal method. The source is the Department of Toxic Substance Control is the agency

A review of the HAZNET list, as provided by EDR, has revealed that there are 53 HAZNET sites within the searched area.

<u>Site</u>	<u>Address</u>	<u>Map ID</u>	<u>Page</u>
PENSKE AUTO CENTER #4240	19600 PLUMMER STREET	1	3
KMART #4240	19600 PLUMMER ST	1	4
KMART STORE #4240	19600 PLUMMER STREET	1	5

EXECUTIVE SUMMARY

<u>Site</u>	<u>Address</u>	<u>Map ID</u>	<u>Page</u>
GREAT WESTERN BANK	9451 CORBIN AVENUE	2	6
ARCO PRODUCTS COMPANY	9454 CORBIN AVE	2	8
TELEDYNE SYSTEMS COMPANY	9300 9310 CORBIN	3	11
GREAT WESTERN BANK NORTHRIDGE	9401 CORBIN AVE	4	12
WASHINGTON MUTUAL BANK	9401 CORBIN AVENUE	4	15
WASTE MANAGEMENT-CHATSWORTH	OSO AVE	5	16
DAN MALOY CO	9324 CORBIN AVE	6	19
USHA TANDON DDS	9346 CORBIN AVE	6	19
VALLEY URGENT CARE	9346 CORBIN AVE	6	20
DEFECO INDUSTRIES INC-DEFECO LIT	19631 PRAIRIE ST.	7	20
DYNAPUMP	9321 MELVIN AVE	7	21
THE WALT DISNEY CO-THE ROCK	9321 MELVIN	7	21
A&R PLATING EXPRESS	9345 MELVIN AV #2	7	22
ATON LABS	9345 MELVIN AVE	7	22
PREMIER AMERICA FEDERAL CREDIT	19867 PRAIRIE ST	8	24
C B RICHARD ELLIS	19808 PRAIRIE	9	25
1X GREAT WESTERN BANK	19809 PRARIE STREET	9	26
PHOTO MAKERS	9301 TAMPA AVE STE 46	10	26
MACY'S WEST INC	9301 TAMPA AVE	10	28
CORPORATE GOODYEAR/JUST TIRES	9301 TAMPA AVE, UNIT #3	10	28
RITZ CAMERA CENTER #61	9301 TAMPA AVE	10	29
UK NORTHRIDGE INC	9301 TAMPA AVE	10	29
MILLER'S OUTPOST	9301 TAMPA	10	31
NORTHRIDGE FASHION CTR	9301 TAMPA AVE	10	32
ROBINSON MAY INC	9200 SHIRLEY AVENUE	11	32
HILL INDUSTRIES INC	19734 DEARBORN ST	12	33
WASHINGTON MUTUAL BANK	19735 DEARBORN AVE	12	34
MIRAGE CLEANERS	TAMPA AVE	13	36
TAMPA VENTURES LTD	19340 NORDHOFF ST	13	38
EXXON	19260 NORDHOFF ST	13	38
UNOCAL SERVICE STATION #5732	19301 NORDHOFF	13	44
TOSCO CORPORATION SS#30966	19301 NORDHOFF	13	45
LITTON GUIDANCE AND CONTROL SY	19601 NORDHOFF ST	14	46
TRANSWORLD INC	19755 NORDHOFF PLACE	15	48
NORTHRIDGE MGPC INC	19550 NORDHOFF STREET	16	51
WEST VALLEY TOYOTA INC	19550 NORDHOFF ST	16	52
TELEDYNE ELECTRONIC TECHNOLOGI	8920 QUARTZ AVE	17	54
SIEGER ENGINEERING LOS ANGELES	8933 QUARTZ AVE	17	56
MICRO MATIC USA, INC.	19791 BAHAMA ST	17	58
B K P CHIROPRACTIC	8940 CORBIN AVE	18	59
EURO CLEANERS	8962 CORBIN AVE	18	60
RAFIS CHEVRON SERVICE	8900 CORBIN AVENUE	21	64
CHEVRON 90055	8900 CORBIN AVE	21	66
CHEVRON STATION 9 0055	8900 CORBIN AVE	21	67
3M PHARMACEUTICALS	19901 NORDHOFF ST	22	69
PRICE CLUB	8801 TAMPA AVE	24	77
PRICE CLUB NORTHRIDGE	8810 TAMPA AVE	24	80
PACIFIC BELL	8707 SHIRLEY AVE	26	83
1X EXXON USA STORE #73694	19301 PARTHENIA	28	88
RYDER TRANSPORTATION SERVICES	19133 PARTHENIA	29	89

EXECUTIVE SUMMARY

Please refer to the end of the findings report for unmapped orphan sites due to poor or inadequate address information.

MAP FINDINGS SUMMARY

<u>Database</u>	<u>Total Plotted</u>
<u>FEDERAL ASTM STANDARD</u>	
NPL	0
Proposed NPL	0
CERCLIS	0
CERC-NFRAP	2
CORRACTS	1
RCRIS-TSD	1
RCRIS Lg. Quan. Gen.	4
RCRIS Sm. Quan. Gen.	15
ERNS	0
<u>STATE ASTM STANDARD</u>	
AWP	0
Cal-Sites	1
CHMIRS	0
Cortese	17
Notify 65	0
Toxic Pits	0
State Landfill	0
WMUDS/SWAT	0
LUST	14
CA Bond Exp. Plan	0
UST	6
CA FID UST	12
HIST UST	11
<u>FEDERAL ASTM SUPPLEMENTAL</u>	
CONSENT	0
ROD	0
Delisted NPL	0
FINDS	18
HMIRS	0
MLTS	0
MINES	0
NPL Liens	0
PADS	0
RAATS	0
TRIS	2
TSCA	0
FTTS	0
<u>STATE OR LOCAL ASTM SUPPLEMENTAL</u>	
AST	0
CLEANERS	6

MAP FINDINGS SUMMARY

<u>Database</u>	<u>Total Plotted</u>
CA WDS	1
DEED	0
CA SLIC	2
HAZNET	53

EDR PROPRIETARY HISTORICAL DATABASES

Coal Gas	0
----------	---

* Sites may be listed in more than one database

MAP FINDINGS

Map ID
 Direction
 Distance
 Distance (ft.)Site

EDR ID Number

Database(s) EPA ID Number

Coal Gas Site Search: No site was found in a search of Real Property Scan's ENVIROHAZ database.

1	PENSKE AUTO CENTER #4240 19600 PLUMMER STREET NORTHRIDGE, CA 91324	HAZNET	S103981416 N/A
---	---	--------	-------------------

HAZNET:

Gepaid: CAL000124943
 Tepaid: CAT000613893
 Gen County: Los Angeles
 Tsd County: Los Angeles
 Tons: .1625
 Category: Aqueous solution with less than 10% total organic residues
 Disposal Method: Transfer Station
 Contact: PENSKE AUTO CENTER
 Telephone: (810) 643-2973
 Mailing Address: 3270 W BIG BEAVER RD STE 130
 TROY, MI 48084 - 3163
 County Los Angeles

Gepaid: CAL000124943
 Tepaid: CAD099452708
 Gen County: Los Angeles
 Tsd County: Los Angeles
 Tons: 3.9448
 Category: Oil/water separation sludge
 Disposal Method: Transfer Station
 Contact: PENSKE AUTO CENTER
 Telephone: (810) 643-2973
 Mailing Address: 3270 W BIG BEAVER RD STE 130
 TROY, MI 48084 - 3163
 County Los Angeles

Gepaid: CAL000124943
 Tepaid: CAD099452708
 Gen County: Los Angeles
 Tsd County: Los Angeles
 Tons: 1.5512
 Category: Unspecified organic liquid mixture
 Disposal Method: Recycler
 Contact: PENSKE AUTO CENTER
 Telephone: (810) 643-2973
 Mailing Address: 3270 W BIG BEAVER RD STE 130
 TROY, MI 48084 - 3163
 County Los Angeles

Gepaid: CAL000124943
 Tepaid: CAD099452708
 Gen County: Los Angeles
 Tsd County: Los Angeles
 Tons: .0000
 Category:
 Disposal Method: Recycler
 Contact: PENSKE AUTO CENTER
 Telephone: (810) 643-2973
 Mailing Address: 3270 W BIG BEAVER RD STE 130
 TROY, MI 48084 - 3163
 County Los Angeles

MAP FINDINGS

Map ID
 Direction
 Distance
 Distance (ft.)Site

EDR ID Number

Database(s) EPA ID Number

PENSKE AUTO CENTER #4240 (Continued)

S103981416

Gepaid: CAL000124943
 Tepaid: CAD099452708
 Gen County: Los Angeles
 Tsd County: Los Angeles
 Tons: 1.3176
 Category: Unspecified organic liquid mixture
 Disposal Method: Transfer Station
 Contact: PENSKE AUTO CENTER
 Telephone: (810) 643-2973
 Mailing Address: 3270 W BIG BEAVER RD STE 130
 TROY, MI 48084 - 3163
 County: Los Angeles

The CA HAZNET database contains 7 additional records for this site.
 Please contact your EDR Account Executive for more information.

1

**KMART #4240
 19600 PLUMMER ST
 NORTHRIDGE, CA 91324**

**HAZNET S102810282
 N/A**

HAZNET:

Gepaid: CAL000018640
 Tepaid: CAT000613893
 Gen County: Los Angeles
 Tsd County: Los Angeles
 Tons: .6000
 Category: Unspecified organic liquid mixture
 Disposal Method: Transfer Station
 Contact: KMART CORPORATION
 Telephone: (000) 000-0000
 Mailing Address: 19600 PLUMMER ST
 NORTHRIDGE, CA 91324
 County: Los Angeles

Gepaid: CAL000018640
 Tepaid: CAD009452657
 Gen County: Los Angeles
 Tsd County: San Mateo
 Tons: .4795
 Category: Unspecified organic liquid mixture
 Disposal Method: Recycler
 Contact: KMART CORPORATION
 Telephone: (000) 000-0000
 Mailing Address: 19600 PLUMMER ST
 NORTHRIDGE, CA 91324
 County: Los Angeles

Gepaid: CAL000018640
 Tepaid: CAD093459485
 Gen County: Los Angeles
 Tsd County: Fresno
 Tons: .0541
 Category: Unspecified solvent mixture Waste
 Disposal Method: Transfer Station
 Contact: KMART CORPORATION
 Telephone: (000) 000-0000
 Mailing Address: 19600 PLUMMER ST
 NORTHRIDGE, CA 91324
 County: Los Angeles

MAP FINDINGS

Map ID
 Direction
 Distance
 Distance (ft.)Site

EDR ID Number

Database(s) EPA ID Number

K-MART ENTERPRISES (Continued)

S101584043

FID:
 Facility ID: 19008067 Regulate ID: 00004891
 Reg By: Inactive Underground Storage Tank Location
 Cortese Code: Not reported SIC Code: Not reported
 Status: Inactive Facility Tel: (818) 886-2523
 Mail To: Not reported
 P O BOX
 NORTHRIDGE, CA 91324
 Contact: Not reported Contact Tel: Not reported
 DUNs No: Not reported NPDES No: Not reported
 Creation: 10/22/93 Modified: 00/00/00
 EPA ID: Not reported
 Comments: Not reported

2 **GREAT WESTERN SAVINGS**
9451 CORBIN AVE
NORTHRIDGE, CA 91326

CA FID UST S101587454
N/A

FID:
 Facility ID: 19055649 Regulate ID: Not reported
 Reg By: Active Underground Storage Tank Location
 Cortese Code: Not reported SIC Code: Not reported
 Status: Active Facility Tel: (818) 701-8173
 Mail To: Not reported
 9451 CORBIN AVE
 NORTHRIDGE, CA 91326
 Contact: Not reported Contact Tel: Not reported
 DUNs No: Not reported NPDES No: Not reported
 Creation: 10/22/93 Modified: 00/00/00
 EPA ID: Not reported
 Comments: Not reported

2 **GREAT WESTERN BANK**
9451 CORBIN AVENUE
NORTHRIDGE, CA 91324

HAZNET S102797466
N/A

HAZNET:
 Gepaid: CAC001035736
 Tepaid: CAD980883177
 Gen County: Los Angeles
 Tsd County: Kern
 Tons: 1.0425
 Category: Tank bottom waste
 Disposal Method: Recycler
 Contact: GREAT WESTERN BANK
 Telephone: (415) 853-2670
 Mailing Address: 285 HAMILTON AVE, #325
 PALO ALTO, CA 94301
 County: Los Angeles

MAP FINDINGS

Map ID
 Direction
 Distance
 Distance (ft.)Site

EDR ID Number
 EPA ID Number

Database(s)

GREAT WESTERN BANK (Continued)

S102797466

Gepaid: CAC000919744
 Tepad: CAT080013352
 Gen County: Los Angeles
 Tsd County: Los Angeles
 Tons: 3.7530
 Category: Tank bottom waste
 Disposal Method: Not reported
 Contact: Not reported
 Telephone: (000) 000-0000
 Mailing Address: 9451 CORBIN AVENUE
 NORTHRIDGE, CA 91324
 County: Los Angeles

2

ATLANTIC RICHFIELD CO.--#1992
9454 CORBIN AVE
NORTHRIDGE, CA 91324

UST U003781039
N/A

State UST:
 Facility ID: 24651
 Total Tanks: 1
 Region: STATE
 Local Agency: Los Angeles, Los Angeles County

2

KIANMAHD/SEPARZADEH/DELIJANI
9454 CORBIN AVE
NORTHRIDGE, CA 91324

HIST UST U001567371
N/A

UST HIST:

Facility ID: 26697	Container Num: 000000001
Tank Num: 1	Year Installed: 1983
Tank Capacity: 12000	Tank Construction: Not reported
Tank Used for: PRODUCT	Telephone: (000) 000-0000
Type of Fuel: Not Reported	Region: STATE
Leak Detection: Stock Inventor	Other Type: Not reported
Contact Name: Not reported	
Total Tanks: 4	
Facility Type: 1	
Facility ID: 26697	Container Num: 000000002
Tank Num: 2	Year Installed: 1983
Tank Capacity: 12000	Tank Construction: Not reported
Tank Used for: PRODUCT	Telephone: (000) 000-0000
Type of Fuel: Not Reported	Region: STATE
Leak Detection: Stock Inventor	Other Type: Not reported
Contact Name: Not reported	
Total Tanks: 4	
Facility Type: 1	
Facility ID: 26697	Container Num: 000000003
Tank Num: 3	Year Installed: 1983
Tank Capacity: 12000	Tank Construction: Not reported
Tank Used for: PRODUCT	Telephone: (000) 000-0000
Type of Fuel: Not Reported	Region: STATE
Leak Detection: Stock Inventor	Other Type: Not reported
Contact Name: Not reported	
Total Tanks: 4	
Facility Type: 1	

MAP FINDINGS

Map ID		EDR ID Number
Direction		
Distance		
Distance (ft.)Site	Database(s)	EPA ID Number

KIANMAHD/SEPARZADEH/DELIJANI (Continued) U001567371

Facility ID:	26697	Container Num:	000000004
Tank Num:	4	Year Installed:	Not reported
Tank Capacity:	550	Tank Construction:	0000093 inches
Tank Used for:	PRODUCT		
Type of Fuel:	WASTE OIL		
Leak Detection:	Stock Inventor		
Contact Name:	Not reported	Telephone:	(000) 000-0000
Total Tanks:	4	Region:	STATE
Facility Type:	1	Other Type:	Not reported

**2 ATLANTIC RICHFIELD CO. CA FID UST S101583428
9454 CORBIN AVE N/A
NORTHRIDGE, CA 91324**

FID:			
Facility ID:	19003715	Regulate ID:	00026697
Reg By:	Active Underground Storage Tank Location	SIC Code:	Not reported
Cortese Code:	Not reported	Facility Tel:	(818) 993-7120
Status:	Active		
Mail To:	Not reported		
	17315 STUDEBAKER ROAD		
	NORTHRIDGE, CA 91324		
Contact:	Not reported	Contact Tel:	Not reported
DUNs No:	Not reported	NPDES No:	Not reported
Creation:	10/22/93	Modified:	00/00/00
EPA ID:	Not reported		
Comments:	Not reported		

**2 ARCO PRODUCTS COMPANY HAZNET S103676943
9454 CORBIN AVE Cortese N/A
NORTHRIDGE, CA 91324**

HAZNET:			
Gepaid:	CAL000042291		
Tepaid:	CAT080013352		
Gen County:	Los Angeles		
Tsd County:	Los Angeles		
Tons:	0.0208		
Category:	Aqueous solution with less than 10% total organic residues		
Disposal Method:	Recycler		
Contact:	ATLANTIC RICHFIELD CORP		
Telephone:	(714) 670-5366		
Mailing Address:	PO BOX 6038		
	ARTESIA, CA 90702 - 6038		
County	Los Angeles		
Gepaid:	CAL000042291		
Tepaid:	CAD982444481		
Gen County:	Los Angeles		
Tsd County:	San Bernardino		
Tons:	.1000		
Category:	Other organic solids		
Disposal Method:	Transfer Station		
Contact:	ATLANTIC RICHFIELD CORP		
Telephone:	(714) 670-5366		
Mailing Address:	PO BOX 6038		
	ARTESIA, CA 90702 - 6038		
County	Los Angeles		

MAP FINDINGS

Map ID
 Direction
 Distance
 Distance (ft.)Site

EDR ID Number
 EPA ID Number

Database(s)

ARCO PRODUCTS COMPANY (Continued)

S103676943

Gepaid: CAL000042291
 Tepaid: CAT080013352
 Gen County: Los Angeles
 Tsd County: Los Angeles
 Tons: .4837
 Category: Aqueous solution with less than 10% total organic residues
 Disposal Method: Recycler
 Contact: ATLANTIC RICHFIELD CORP
 Telephone: (714) 670-5366
 Mailing Address: PO BOX 6038
 ARTESIA, CA 90702 - 6038
 County: Los Angeles

Gepaid: CAL000042291
 Tepaid: CAT080013352
 Gen County: Los Angeles
 Tsd County: Los Angeles
 Tons: .0083
 Category: Aqueous solution with less than 10% total organic residues
 Disposal Method: Recycler
 Contact: ATLANTIC RICHFIELD CORP
 Telephone: (714) 670-5366
 Mailing Address: PO BOX 6038
 ARTESIA, CA 90702 - 6038
 County: Los Angeles

Gepaid: CAL000042291
 Tepaid: CAD008252405
 Gen County: Los Angeles
 Tsd County: Los Angeles
 Tons: .2293
 Category: Liquids with halogenated organic compounds > 1000 mg/l
 Disposal Method: Recycler
 Contact: ATLANTIC RICHFIELD CORP
 Telephone: (714) 670-5366
 Mailing Address: PO BOX 6038
 ARTESIA, CA 90702 - 6038
 County: Los Angeles

The CA HAZNET database contains 3 additional records for this site.
 Please contact your EDR Account Executive for more information.

CORTESE:
 Reg Id: 913240707
 Region: CORTESE
 Reg By: Leaking Underground Storage Tanks

2

**ARCO #1992
 9454 CORBIN AVE
 NORTHRIDGE, CA 91324**

**LUST S102424198
 N/A**

State LUST:
 Cross Street: PLUMMERS
 Qty Leaked: Not reported
 Case Number: 913240707
 Reg Board: Los Angeles Region
 Chemical: Gasoline
 Lead Agency: Regional Board
 Local Agency: 19050
 Case Type: Other ground water affected

MAP FINDINGS

Map ID
 Direction
 Distance
 Distance (ft.)Site

EDR ID Number
 EPA ID Number

Database(s)

ARCO #1992 (Continued)

S102424198

Status: Signed off, remedial action completed or deemed unnecessary
 County: Los Angeles
 Review Date: Not reported
 Workplan: 7/20/1992
 Pollution Char: Not reported
 Remed Action: 10/31/1996
 Close Date: 1/14/1997
 Release Date: 7/20/1992
 Cleanup Fund Id : Not reported
 Discover Date : 7/16/1992
 Enforcement Dt : Not reported
 Enf Type: Not reported
 Enter Date : 8/8/1992
 Funding: Not reported
 Staff Initials: UNK
 How Discovered: Subsurface Monitoring
 How Stopped: Other Means
 Interim : Not reported
 Leak Cause: Unknown
 Leak Source: Unknown
 MTBE Date : Not reported
 Max MTBE GW : Not reported
 MTBE Tested: Site NOT Tested for MTBE.Includes Unknown and Not Analyzed.
 Priority: Not reported
 Local Case # : Not reported
 Beneficial: Not reported
 Staff : JH
 GW Qualifies : Not reported
 Max MTBE Soil : Not reported
 Soil Qualifies : Not reported
 Hydr Basin #: Not reported
 Operator : OLD CASE #024459
 Oversight Prgm: RB Lead Underground Storage Tank
 Oversight Prgm : UST
 Review Date : 2/28/1997
 Stop Date : Not reported
 Work Suspended :Not reported
 Responsible Party:ARCO PRODUCTS COMPANY
 RP Address: P.O. BOX 5077, BUENA PARK, CA 90622-5077
 Global Id: T0603702170
 Org Name: Not reported
 Contact Person: Not reported
 MTBE Conc: 0
 Mtbe Fuel: 1
 Water System Name: LOS ANGELES DEPARTMENT OF WATER AND POWER
 Well Name: RESEDA WELL 08 - INACTIVE
 Distance To Lust: 6506.01819859089867869533164
 Waste Discharge Global ID: W0603710067
 Waste Disch Assigned Name: 02N/16W-27F02 S

LUST Region 4:

Report Date: 7/20/1992
 Lead Agency: Regional Board
 Local Agency: 19050
 Case Number: 913240707
 Substance: Gasoline
 Case Type: Groundwater
 Status: Signed off, remedial action completed or deemed unnecessary

MAP FINDINGS

Map ID		EDR ID Number
Direction		
Distance		
Distance (ft.)Site		Database(s) EPA ID Number

ARCO #1992 (Continued)

S102424198

Region: 4
Staff: Not reported

**3 TELEDYNE SYSTEMS COMPANY
9300 9310 CORBIN
NORTHRIDGE, CA 91324**

**RCRIS-SQG 1000201849
FINDS CAD981574650
HAZNET**

RCRIS:

Owner: TELEDYNE INC
(415) 555-1212
EPA ID: CAD981574650
Contact: ENVIRONMENTAL MANAGER
(818) 886-2211
Classification: Small Quantity Generator
Used Oil Recyc: No
TSD Activities: Not reported
Violation Status: No violations found

FINDS:

Other Pertinent Environmental Activity Identified at Site:
Facility Registry System (FRS)
Resource Conservation and Recovery Act Information system (RCRAINFO)

HAZNET:

Gepaid: CAD981574650
Tepaid: CAD008364432
Gen County: Los Angeles
Tsd County: Los Angeles
Tons: .0500
Category: Oxygenated solvents (acetone, butanol, ethyl acetate, etc.)
Disposal Method: Treatment, Tank
Contact: TELEDYNE SYSTEMS CO
Telephone: (818) 717-6902
Mailing Address: 9300 CORBIN
NORTHRIDGE, CA 91324
County: Los Angeles
Gepaid: CAD981574650
Tepaid: CAD008364432
Gen County: Los Angeles
Tsd County: Los Angeles
Tons: .0834
Category: Halogenated solvents (chloroform, methyl chloride, perchloroethylene, etc.)
Disposal Method: Recycler
Contact: TELEDYNE SYSTEMS CO
Telephone: (818) 717-6902
Mailing Address: 9300 CORBIN
NORTHRIDGE, CA 91324
County: Los Angeles

MAP FINDINGS

Map ID			EDR ID Number
Direction			
Distance			
Distance (ft.)Site		Database(s)	EPA ID Number

TELEDYNE SYSTEMS COMPANY (Continued)

1000201849

Gepaid: CAD981574650
 Tepad: CAD009452657
 Gen County: Los Angeles
 Tsd County: San Mateo
 Tons: .1876
 Category: Liquids with halogenated organic compounds > 1000 mg/l
 Disposal Method: Disposal, Other
 Contact: TELEDYNE SYSTEMS CO
 Telephone: (818) 717-6902
 Mailing Address: 9300 CORBIN
 NORTHRIDGE, CA 91324
 County: Los Angeles

Gepaid: CAD981574650
 Tepad: CAD009452657
 Gen County: Los Angeles
 Tsd County: San Mateo
 Tons: .4587
 Category: Hydrocarbon solvents (benzene, hexane, Stoddard, etc.)
 Disposal Method: Disposal, Other
 Contact: TELEDYNE SYSTEMS CO
 Telephone: (818) 717-6902
 Mailing Address: 9300 CORBIN
 NORTHRIDGE, CA 91324
 County: Los Angeles

Gepaid: CAD981574650
 Tepad: CAD009452657
 Gen County: Los Angeles
 Tsd County: San Mateo
 Tons: .1750
 Category: Off-specification, aged, or surplus organics
 Disposal Method: Disposal, Other
 Contact: TELEDYNE SYSTEMS CO
 Telephone: (818) 717-6902
 Mailing Address: 9300 CORBIN
 NORTHRIDGE, CA 91324
 County: Los Angeles

4

**GREAT WESTERN BANK NORTHRIDGE
 9401 CORBIN AVE
 NORTHRIDGE, CA 91324**

**RCRIS-SQG 1000818340
 FINDS CAD983642059
 HAZNET**

RCRIS:
 Owner: W AND K INVESTMENT CO
 (310) 314-2548
 EPA ID: CAD983642059
 Contact: VINCENT ROTHEMICH
 (818) 775-7139
 Classification: Small Quantity Generator
 Used Oil Recyc: No
 TSD Activities: Not reported

MAP FINDINGS

Map ID
 Direction
 Distance
 Distance (ft.)Site

EDR ID Number
 EPA ID Number

Database(s)

GREAT WESTERN BANK NORTHRIDGE (Continued)

1000818340

Violation Status: No violations found

FINDS:

Other Pertinent Environmental Activity Identified at Site:
 Facility Registry System (FRS)
 Resource Conservation and Recovery Act Information system (RCRAINFO)

HAZNET:

Gepaid: CAD983642059
 Tepaid: AZD049318009
 Gen County: Los Angeles
 Tsd County: 99
 Tons: .7964
 Category: Laboratory waste chemicals
 Disposal Method: Transfer Station
 Contact: GREAT WESTERN BANK ADMIN FACIL
 Telephone: (818) 775-8171
 Mailing Address: 9401 CORBIN AVE ENGINEERING DE
 NORTHRIDGE, CA 91324
 County Los Angeles

Gepaid: CAD983642059
 Tepaid: CAD009452708
 Gen County: Los Angeles
 Tsd County: 0
 Tons: .3127
 Category: Tank bottom waste
 Disposal Method: Not reported
 Contact: GREAT WESTERN BANK ADMIN FACIL
 Telephone: (818) 775-8171
 Mailing Address: 9401 CORBIN AVE ENGINEERING DE
 NORTHRIDGE, CA 91324
 County Los Angeles

Gepaid: CAD983642059
 Tepaid: CAT080025711
 Gen County: Los Angeles
 Tsd County: San Bernardino
 Tons: .1876
 Category: Waste oil and mixed oil
 Disposal Method: Recycler
 Contact: GREAT WESTERN BANK ADMIN FACIL
 Telephone: (818) 775-8171
 Mailing Address: 9401 CORBIN AVE ENGINEERING DE
 NORTHRIDGE, CA 91324
 County Los Angeles

Gepaid: CAD983642059
 Tepaid: CAD099452708
 Gen County: Los Angeles
 Tsd County: Los Angeles
 Tons: .6672
 Category: Tank bottom waste
 Disposal Method: Not reported
 Contact: GREAT WESTERN BANK ADMIN FACIL
 Telephone: (818) 775-8171
 Mailing Address: 9401 CORBIN AVE ENGINEERING DE
 NORTHRIDGE, CA 91324
 County Los Angeles

MAP FINDINGS

Map ID			EDR ID Number
Direction			
Distance			
Distance (ft.)	Site	Database(s)	EPA ID Number

GREAT WESTERN BANK NORTHRIDGE (Continued)

1000818340

Gepaid: CAD983642059
 Tepad: CAT080013352
 Gen County: Los Angeles
 Tsd County: Los Angeles
 Tons: .4587
 Category: Oil/water separation sludge
 Disposal Method: Recycler
 Contact: GREAT WESTERN BANK ADMIN FACIL
 Telephone: (818) 775-8171
 Mailing Address: 9401 CORBIN AVE ENGINEERING DE
 NORTHRIDGE, CA 91324
 County: Los Angeles

4

**GREAT WESTERN SAVINGS
 9401 CORBIN AV, NORTHRIDGE, CA
 NORTHRIDGE, CA 91326**

**HIST UST U001567411
 N/A**

UST HIST:

Facility ID: 5077	
Tank Num: 1	Container Num: 1
Tank Capacity: 10000	Year Installed: 1980
Tank Used for: PRODUCT	
Type of Fuel: UNLEADED	Tank Construction: Not reported
Leak Detection: None	
Contact Name: FACILITY MGR, L. WEINER	Telephone: (818) 701-8172
Total Tanks: 4	Region: STATE
Facility Type: 1	Other Type: SAVINGS & LOAN

Facility ID: 5077	
Tank Num: 2	Container Num: 2
Tank Capacity: 10000	Year Installed: 1980
Tank Used for: PRODUCT	
Type of Fuel: UNLEADED	Tank Construction: Not reported
Leak Detection: None	
Contact Name: FACILITY MGR, L. WEINER	Telephone: (818) 701-8172
Total Tanks: 4	Region: STATE
Facility Type: 1	Other Type: SAVINGS & LOAN

Facility ID: 5077	
Tank Num: 3	Container Num: 3
Tank Capacity: 10000	Year Installed: 1980
Tank Used for: PRODUCT	
Type of Fuel: UNLEADED	Tank Construction: Not reported
Leak Detection: None	
Contact Name: FACILITY MGR, L. WEINER	Telephone: (818) 701-8172
Total Tanks: 4	Region: STATE
Facility Type: 1	Other Type: SAVINGS & LOAN

Facility ID: 5077	
Tank Num: 4	Container Num: 4
Tank Capacity: 10000	Year Installed: 1980
Tank Used for: PRODUCT	
Type of Fuel: DIESEL	Tank Construction: Not reported
Leak Detection: None	
Contact Name: FACILITY MGR, L. WEINER	Telephone: (818) 701-8172
Total Tanks: 4	Region: STATE
Facility Type: 1	Other Type: SAVINGS & LOAN

MAP FINDINGS

Map ID			EDR ID Number
Direction			
Distance			
Distance (ft.)	Site	Database(s)	EPA ID Number

4	WASHINGTON MUTUAL BANK 9401 CORBIN AVENUE NORTHRIDGE, CA 91324	HAZNET	S104575881 N/A
----------	---	---------------	---------------------------------

HAZNET:

Gepaid: CAL000030444
 Tepaid: CAT000613893
 Gen County: Los Angeles
 Tsd County: Los Angeles
 Tons: 0.0834
 Category: Aqueous solution with less than 10% total organic residues
 Disposal Method: Transfer Station
 Contact: WASHINGTON MUTUAL BANK
 Telephone: (818) 775-4009
 Mailing Address: 9401 CORBIN AVENUE MS N020202
 NORTHRIDGE, CA 91324 - 2400
 County: Los Angeles

Gepaid: CAL000030444
 Tepaid: CAT080013352
 Gen County: Los Angeles
 Tsd County: Los Angeles
 Tons: 0.1251
 Category: Waste oil and mixed oil
 Disposal Method: Recycler
 Contact: WASHINGTON MUTUAL BANK
 Telephone: (818) 775-4009
 Mailing Address: 9401 CORBIN AVENUE MS N020202
 NORTHRIDGE, CA 91324 - 2400
 County: Los Angeles

Gepaid: CAL000030444
 Tepaid: AZD049318009
 Gen County: Los Angeles
 Tsd County: 99
 Tons: .3375
 Category: Waste oil and mixed oil
 Disposal Method: Transfer Station
 Contact: WASHINGTON MUTUAL BANK
 Telephone: (818) 775-4009
 Mailing Address: 9401 CORBIN AVENUE MS N020202
 NORTHRIDGE, CA 91324 - 2400
 County: Los Angeles

Gepaid: CAL000030444
 Tepaid: CAD050806850
 Gen County: Los Angeles
 Tsd County: Los Angeles
 Tons: .2085
 Category: Liquids with halogenated organic compounds > 1000 mg/l
 Disposal Method: Transfer Station
 Contact: WASHINGTON MUTUAL BANK
 Telephone: (818) 775-4009
 Mailing Address: 9401 CORBIN AVENUE MS N020202
 NORTHRIDGE, CA 91324 - 2400
 County: Los Angeles

MAP FINDINGS

Map ID
 Direction
 Distance
 Distance (ft.)Site

EDR ID Number
 EPA ID Number

Database(s)

WASHINGTON MUTUAL BANK (Continued)

S104575881

Gepaid: CAL000030444
 Tepaid: AZD049318009
 Gen County: Los Angeles
 Tsd County: 99
 Tons: .6255
 Category:
 Disposal Method: Disposal, Other
 Contact: WASHINGTON MUTUAL BANK
 Telephone: (818) 775-4009
 Mailing Address: 9401 CORBIN AVENUE MS N020202
 NORTHRIDGE, CA 91324 - 2400
 County: Los Angeles

The CA HAZNET database contains 9 additional records for this site.
 Please contact your EDR Account Executive for more information.

5

**WASTE MANAGEMENT-CHATSWORTH
 OSO AVE
 CHATSWORTH, CA 91311**

**RCRIS-SQG 1000397421
 HAZNET CAD981455967
 LUST
 Cortese
 CA FID UST
 HIST UST**

RCRIS:
 Owner: WASTE MGMT INC
 (415) 555-1212
 EPA ID: CAD981455967
 Contact: ENVIRONMENTAL MANAGER
 (818) 886-7500

Classification: Small Quantity Generator
 Used Oil Recyc: No
 TSD Activities: Not reported
 Violation Status: No violations found

State LUST:

Cross Street: PLUMMER
 Qty Leaked: Not reported
 Case Number: 913111116
 Reg Board: Los Angeles Region
 Chemical: Gasoline
 Lead Agency: Local Agency
 Local Agency : 19050
 Case Type: Soil only
 Status: Signed off, remedial action completed or deemed unnecessary
 County: Los Angeles
 Review Date: Not reported
 Workplan: Not reported
 Pollution Char: Not reported
 Remed Action: Not reported
 Close Date: 9/28/1989
 Release Date: 4/18/1988
 Cleanup Fund Id : Not reported
 Discover Date : Not reported
 Enforcement Dt : Not reported
 Enf Type: Not reported
 Enter Date : 6/14/1988

Confirm Leak: Not reported
 Prelim Assess: Not reported
 Remed Plan: Not reported
 Monitoring: Not reported

MAP FINDINGS

Map ID
 Direction
 Distance
 Distance (ft.)Site

EDR ID Number

Database(s) EPA ID Number

WASTE MANAGEMENT-CHATSWORTH (Continued)

1000397421

Funding: Not reported
 Staff Initials: UNK
 How Discovered: Tank Closure
 How Stopped: Close Tank
 Interim : Not reported
 Leak Cause: Unknown
 Leak Source: Unknown
 MTBE Date : Not reported
 Max MTBE GW : Not reported
 MTBE Tested: Site NOT Tested for MTBE.Includes Unknown and Not Analyzed.
 Priority: Not reported
 Local Case # : Not reported
 Beneficial: Not reported
 Staff : JH
 GW Qualifies : Not reported
 Max MTBE Soil : Not reported
 Soil Qualifies : Not reported
 Hydr Basin #: Not reported
 Operator : Not reported
 Oversight Prgm: Local Implementing Agency UST (includes non-LOP cases within LOP jurisdiction)
 Oversight Prgm : LIA
 Review Date : 9/28/1989
 Stop Date : 7/27/1988
 Work Suspended :Not reported
 Responsible Party:BLANK RP
 RP Address: Not reported
 Global Id: T0603702140
 Org Name: Not reported
 Contact Person: Not reported
 MTBE Conc: 0
 Mtbe Fuel: 1
 Water System Name: ALLAN GREEN
 Well Name: LPA REPORTED PRIMARY SOURCE
 Distance To Lust: 7557.8791375608975769520982759
 Waste Discharge Global ID: W0605100510
 Waste Disch Assigned Name: 2600510-001GEN

LUST Region 4:

Report Date: 4/18/1988
 Lead Agency: Local Agency
 Local Agency: 19050
 Case Number: 913111116
 Substance: Gasoline
 Case Type: Soil
 Status: Signed off, remedial action completed or deemed unnecessary
 Region: 4
 Staff: Not reported

HAZNET:

Gepaid: CAD981455967
 Tepaid: CAT000646117
 Gen County: Los Angeles
 Tsd County: Kings
 Tons: .1000
 Category: Other organic solids
 Disposal Method: Disposal, Land Fill
 Contact: Not reported

MAP FINDINGS

Map ID
 Direction
 Distance
 Distance (ft.)Site

EDR ID Number

Database(s) EPA ID Number

WASTE MANAGEMENT-CHATSWORTH (Continued)

1000397421

Telephone: (000) 000-0000
 Mailing Address: 9354 OSO AVE
 CHATSWORTH, CA 91311
 County Los Angeles

CORTESE:

Reg Id: 913111116
 Region: CORTESE
 Reg By: Leaking Underground Storage Tanks

FID:

Facility ID:	19001706	Regulate ID:	00046866
Reg By:	Active Underground Storage Tank Location		
Cortese Code:	Not reported	SIC Code:	Not reported
Status:	Active	Facility Tel:	(818) 886-7500
Mail To:	Not reported 9354 OSO AVE CHATSWORTH, CA 91311		
Contact:	Not reported	Contact Tel:	Not reported
DUNs No:	Not reported	NPDES No:	Not reported
Creation:	10/22/93	Modified:	00/00/00
EPA ID:	Not reported		
Comments:	Not reported		

UST HIST:

Facility ID:	46866	Container Num:	101
Tank Num:	1	Year Installed:	Not reported
Tank Capacity:	10000		
Tank Used for:	PRODUCT	Tank Construction:	Not reported
Type of Fuel:	DIESEL		
Leak Detection:	Stock Inventor	Telephone:	(818) 886-7500
Contact Name:	CARROL HILL	Region:	STATE
Total Tanks:	4	Other Type:	WASTE HAULER
Facility Type:	2		
Facility ID:	46866	Container Num:	102
Tank Num:	2	Year Installed:	Not reported
Tank Capacity:	10000		
Tank Used for:	PRODUCT	Tank Construction:	Not reported
Type of Fuel:	DIESEL		
Leak Detection:	Stock Inventor	Telephone:	(818) 886-7500
Contact Name:	CARROL HILL	Region:	STATE
Total Tanks:	4	Other Type:	WASTE HAULER
Facility Type:	2		
Facility ID:	46866	Container Num:	103
Tank Num:	3	Year Installed:	Not reported
Tank Capacity:	1000		
Tank Used for:	PRODUCT	Tank Construction:	Not reported
Type of Fuel:	UNLEADED		
Leak Detection:	Stock Inventor	Telephone:	(818) 886-7500
Contact Name:	CARROL HILL	Region:	STATE
Total Tanks:	4	Other Type:	WASTE HAULER
Facility Type:	2		
Facility ID:	46866	Container Num:	104
Tank Num:	4	Year Installed:	1984
Tank Capacity:	1500		
Tank Used for:	WASTE		

MAP FINDINGS

Map ID		EDR ID Number
Direction		
Distance		
Distance (ft.)Site	Database(s)	EPA ID Number

WASTE MANAGEMENT-CHATSWORTH (Continued)

1000397421

Type of Fuel:	WASTE OIL	Tank Construction:	6 inches
Leak Detection:	Visual	Telephone:	(818) 886-7500
Contact Name:	CARROL HILL	Region:	STATE
Total Tanks:	4	Other Type:	WASTE HAULER
Facility Type:	2		

**6 DAN MALOY CO
9324 CORBIN AVE
NORTHRIDGE, CA 91324**

**HAZNET S103676608
N/A**

HAZNET:

Gepaid:	CAC001264952
Tepaid:	CAD089446710
Gen County:	Los Angeles
Tsd County:	Los Angeles
Tons:	3.5000
Category:	Other inorganic solid waste
Disposal Method:	Transfer Station
Contact:	DAN MALOY
Telephone:	(000) 000-0000
Mailing Address:	9324 CORBIN AVE NORTHRIDGE, CA 91324
County	Los Angeles

Gepaid:	CAC001264952
Tepaid:	CAD089446710
Gen County:	Los Angeles
Tsd County:	Los Angeles
Tons:	.2500
Category:	Unspecified organic liquid mixture
Disposal Method:	Transfer Station
Contact:	DAN MALOY
Telephone:	(000) 000-0000
Mailing Address:	9324 CORBIN AVE NORTHRIDGE, CA 91324
County	Los Angeles

**6 USHA TANDON DDS
9346 CORBIN AVE
NORTHRIDGE, CA 91324**

**HAZNET S103993861
N/A**

HAZNET:

Gepaid:	CAL000178121
Tepaid:	CAL000121946
Gen County:	Los Angeles
Tsd County:	Marin
Tons:	.0175
Category:	Photochemicals/photoprocessing waste
Disposal Method:	Recycler
Contact:	DR USHA TANDON
Telephone:	(818) 349-9966
Mailing Address:	9346 CORBIN AVE NORTHRIDGE, CA 91324 - 2405
County	Los Angeles

MAP FINDINGS

Map ID			EDR ID Number
Direction			
Distance			
Distance (ft.)	Site	Database(s)	EPA ID Number

6	VALLEY URGENT CARE 9346 CORBIN AVE NORTHRIDGE, CA 91324	HAZNET	S102817084 N/A
----------	--	---------------	---------------------------------

HAZNET:

Gepaid: CAL000092471
Tepaid: CAL000013493
Gen County: Los Angeles
Tsd County: Los Angeles
Tons: .0100
Category: Metal sludge - Alkaline solution (pH <UN-> 12.5) with metals (antimony, arsenic, barium, beryllium, cadmium, chromium, cobalt, copper, lead, mercury, molybdenum, nickel, selenium, silver, thallium, vanadium, and zinc)
Disposal Method: Not reported
Contact: SURINDERE P PURI MD
Telephone: (818) 349-9966
Mailing Address: 9346 CORBIN AVE
NORTHRIDGE, CA 91324 - 2405
County Los Angeles

Gepaid: CAL000092471
Tepaid: CAL000121946
Gen County: Los Angeles
Tsd County: Marin
Tons: .0200
Category: Photochemicals/photoprocessing waste
Disposal Method: Recycler
Contact: SURINDERE P PURI MD
Telephone: (818) 349-9966
Mailing Address: 9346 CORBIN AVE
NORTHRIDGE, CA 91324 - 2405
County Los Angeles

7	DEFCO INDUSTRIES INC-DEFCO LITHO CO. 19631 PRAIRIE ST. NORTHRIDGE, CA 91324	HAZNET	S103960211 N/A
----------	--	---------------	---------------------------------

HAZNET:

Gepaid: CAL000104780
Tepaid: CAD981402522
Gen County: Los Angeles
Tsd County: Kern
Tons: .1251
Category: Photochemicals/photoprocessing waste
Disposal Method: Recycler
Contact: JEFF FINLEY
Telephone: (818) 349-6006
Mailing Address: 19631 PRAIRIE ST.
NORTHRIDGE, CA 91324
County Los Angeles

Gepaid: CAL000104780
Tepaid: CAD982433575
Gen County: Los Angeles
Tsd County: Los Angeles
Tons: .1251
Category: Photochemicals/photoprocessing waste
Disposal Method: Recycler
Contact: JEFF FINLEY
Telephone: (818) 349-6006
Mailing Address: 19631 PRAIRIE ST.

MAP FINDINGS

Map ID
 Direction
 Distance
 Distance (ft.)Site

EDR ID Number

Database(s) EPA ID Number

DEFCO INDUSTRIES INC-DEFCO LITHO CO. (Continued)

S103960211

County NORTHTRIDGE, CA 91324
 Los Angeles
 Gepaid: CAL000104780
 Tepaid: CAD981402522
 Gen County: Los Angeles
 Tsd County: Kern
 Tons: .5004
 Category: Photochemicals/photoprocessing waste
 Disposal Method: Recycler
 Contact: JEFF FINLEY
 Telephone: (818) 349-6006
 Mailing Address: 19631 PRAIRIE ST.
 NORTHTRIDGE, CA 91324
 County Los Angeles
 Los Angeles
 Gepaid: CAL000104780
 Tepaid: CAD981402522
 Gen County: Los Angeles
 Tsd County: Kern
 Tons: 0.4587
 Category: Photochemicals/photoprocessing waste
 Disposal Method: Recycler
 Contact: JEFF FINLEY
 Telephone: (818) 349-6006
 Mailing Address: 19631 PRAIRIE ST.
 NORTHTRIDGE, CA 91324
 County Los Angeles

7

**DYNAPUMP
 9321 MELVIN AVE
 NORTHTRIDGE, CA 91324**

**HAZNET S105090599
 N/A**

HAZNET:
 Gepaid: CAL000153692
 Tepaid: CAT000613893
 Gen County: Los Angeles
 Tsd County: Los Angeles
 Tons: .4210
 Category: Aqueous solution with less than 10% total organic residues
 Disposal Method: Transfer Station
 Contact: ALLAN ROSMAN/PRESIDENT
 Telephone: (818) 407-7577
 Mailing Address: 9321 MELVIN AVE
 NORTHTRIDGE, CA 91324
 County Los Angeles

7

**THE WALT DISNEY CO-THE ROCK
 9321 MELVIN
 NORTHTRIDGE, CA 91324**

**HAZNET S103676604
 N/A**

MAP FINDINGS

Map ID
 Direction
 Distance
 Distance (ft.)Site

EDR ID Number
 Database(s) EPA ID Number

THE WALT DISNEY CO-THE ROCK (Continued)

S103676604

HAZNET:
 Gepaid: CAC001205312
 Tepaid: AZD049318009
 Gen County: Los Angeles
 Tsd County: 99
 Tons: .1000
 Category: Laboratory waste chemicals
 Disposal Method: Transfer Station
 Contact: THE WALT DISNEY CO
 Telephone: (000) 000-0000
 Mailing Address: 500 SO BUENA VISTA
 BURBANK, CA 91521 - 2628
 County Los Angeles

7

**A&R PLATING EXPRESS
 9345 MELVIN AV #2
 NORTHRIDGE, CA 91324**

**HAZNET S103948313
 N/A**

HAZNET:
 Gepaid: CAL000030864
 Tepaid: CAD044429835
 Gen County: Los Angeles
 Tsd County: Los Angeles
 Tons: .1250
 Category: Other inorganic solid waste
 Disposal Method: Disposal, Other
 Contact: GEORGE ULFERS
 Telephone: (818) 993-4345
 Mailing Address: 9345 MELVIN AVE STE 2
 NORTHRIDGE, CA 91324 - 2411
 County Los Angeles

7

**ATON LABS
 9345 MELVIN AVE
 NORTHRIDGE, CA 91324**

**RCRIS-SQG 1000305418
 FINDS CAD981662109
 HAZNET**

RCRIS:
 Owner: GEORGE ULFERS
 (415) 555-1212
 EPA ID: CAD981662109
 Contact: ENVIRONMENTAL MANAGER
 (415) 555-1212
 Classification: Small Quantity Generator
 Used Oil Recyc: No
 TSDF Activities: Not reported
 Violation Status: No violations found

FINDS:
 Other Pertinent Environmental Activity Identified at Site:
 Facility Registry System (FRS)
 Resource Conservation and Recovery Act Information system (RCRAINFO)

MAP FINDINGS

Map ID
 Direction
 Distance
 Distance (ft.)Site

EDR ID Number

Database(s) EPA ID Number

ATON LABS (Continued)

1000305418

HAZNET:

Gepaid: CAD981662109
 Tepaid: CAT080033681
 Gen County: Los Angeles
 Tsd County: Los Angeles
 Tons: .6880
 Category: Liquids with chromium (VI) > 500 mg/l
 Disposal Method: Recycler
 Contact: GEORGE ULFERS
 Telephone: (818) 993-5775
 Mailing Address: 9345 MELVIN AVE STE 7
 NORTHRIDGE, CA 91324 - 2411
 County: Los Angeles

Gepaid: CAD981662109
 Tepaid: CAT080010101
 Gen County: Los Angeles
 Tsd County: San Diego
 Tons: 6107
 Category: Metal sludge - Alkaline solution (pH <UN-> 12.5) with metals (antimony, arsenic, barium, beryllium, cadmium, chromium, cobalt, copper, lead, mercury, molybdenum, nickel, selenium, silver, thallium, vanadium, and zinc)
 Disposal Method: Transfer Station
 Contact: GEORGE ULFERS
 Telephone: (818) 993-5775
 Mailing Address: 9345 MELVIN AVE STE 7
 NORTHRIDGE, CA 91324 - 2411
 County: Los Angeles

Gepaid: CAD981662109
 Tepaid: CAD097030993
 Gen County: Los Angeles
 Tsd County: Los Angeles
 Tons: 9.1740
 Category: Liquids with chromium (VI) > 500 mg/l
 Disposal Method: Recycler
 Contact: GEORGE ULFERS
 Telephone: (818) 993-5775
 Mailing Address: 9345 MELVIN AVE STE 7
 NORTHRIDGE, CA 91324 - 2411
 County: Los Angeles

Gepaid: CAD981662109
 Tepaid: CAT080033681
 Gen County: Los Angeles
 Tsd County: Los Angeles
 Tons: 0.525
 Category: Other inorganic solid waste
 Disposal Method: Disposal, Land Fill
 Contact: GEORGE ULFERS
 Telephone: (818) 993-5775
 Mailing Address: 9345 MELVIN AVE STE 7
 NORTHRIDGE, CA 91324 - 2411
 County: Los Angeles

MAP FINDINGS

Map ID
 Direction
 Distance
 Distance (ft.)Site

EDR ID Number

Database(s) EPA ID Number

ATON LABS (Continued)

1000305418

Gepaid: CAD981662109
 Tepaid: CAT080033681
 Gen County: Los Angeles
 Tsd County: Los Angeles
 Tons: .4000
 Category: Other inorganic solid waste
 Disposal Method: Disposal, Other
 Contact: GEORGE ULFERS
 Telephone: (818) 993-5775
 Mailing Address: 9345 MELVIN AVE STE 7
 NORTHBRIDGE, CA 91324 - 2411
 County: Los Angeles

The CA HAZNET database contains 6 additional records for this site.
 Please contact your EDR Account Executive for more information.

**8 LITTON FEDERAL CREDIT UNION
 19867 PRAIRIE ST
 CHATSWORTH, CA 91311**

**RCRIS-SQG 1000819482
 FINDS CAD983654674**

RCRIS:

Owner: LITTON FEDERAL CREDIT UNION
 (818) 772-4000
 EPA ID: CAD983654674
 Contact: MICHAEL CROSBY
 (818) 772-4079

Classification: Small Quantity Generator
 Used Oil Recyc: No
 TSD Activities: Not reported
 Violation Status: No violations found

FINDS:

Other Pertinent Environmental Activity Identified at Site:
 Facility Registry System (FRS)
 Resource Conservation and Recovery Act Information system (RCRAINFO)

**8 PREMIER AMERICA FEDERAL CREDIT UNION
 19867 PRAIRIE ST
 CHATSWORTH, CA 91311**

**HAZNET S102808752
 N/A**

HAZNET:

Gepaid: CAD983654674
 Tepaid: CAT000613976
 Gen County: Los Angeles
 Tsd County: Orange
 Tons: .5421
 Category: Photochemicals/photoprocessing waste
 Disposal Method: Transfer Station
 Contact: PREMIER AMERICA FEDERAL C U
 Telephone: (818) 772-4000
 Mailing Address: 19867 PRAIRIE ST
 CHATSWORTH, CA 91311 - 6504
 County: Los Angeles

MAP FINDINGS

Map ID
 Direction
 Distance
 Distance (ft.)Site

EDR ID Number

Database(s) EPA ID Number

PREMIER AMERICA FEDERAL CREDIT UNION (Continued)

S102808752

Gepaid: CAD983654674
 Tepaid: CAT000613976
 Gen County: Los Angeles
 Tsd County: Orange
 Tons: .1251
 Category: Photochemicals/photoprocessing waste
 Disposal Method: Transfer Station
 Contact: PREMIER AMERICA FEDERAL C U
 Telephone: (818) 772-4000
 Mailing Address: 19867 PRAIRIE ST
 CHATSWORTH, CA 91311 - 6504
 County Los Angeles

Gepaid: CAD983654674
 Tepaid: CAT000613976
 Gen County: Los Angeles
 Tsd County: Orange
 Tons: .0417
 Category: Photochemicals/photoprocessing waste
 Disposal Method: Transfer Station
 Contact: PREMIER AMERICA FEDERAL C U
 Telephone: (818) 772-4000
 Mailing Address: 19867 PRAIRIE ST
 CHATSWORTH, CA 91311 - 6504
 County Los Angeles

Gepaid: CAD983654674
 Tepaid: CAT000613976
 Gen County: Los Angeles
 Tsd County: Orange
 Tons: .3753
 Category: Photochemicals/photoprocessing waste
 Disposal Method: Transfer Station
 Contact: PREMIER AMERICA FEDERAL C U
 Telephone: (818) 772-4000
 Mailing Address: 19867 PRAIRIE ST
 CHATSWORTH, CA 91311 - 6504
 County Los Angeles

9

**C B RICHARD ELLIS
 19808 PRAIRIE
 NORTHRIDGE, CA 91311**

**HAZNET S103953745
 N/A**

HAZNET:
 Gepaid: CAC001463304
 Tepaid: CAT080013352
 Gen County: Los Angeles
 Tsd County: Los Angeles
 Tons: .1668
 Category: Tank bottom waste
 Disposal Method: Recycler
 Contact: C B RICHARD ELLIS
 Telephone: (818) 775-8494
 Mailing Address: 9401 CORBIN AVE MS N020202
 NORTHRIDGE, CA 91324
 County Los Angeles

MAP FINDINGS

Map ID			EDR ID Number
Direction			
Distance			
Distance (ft.)Site		Database(s)	EPA ID Number

9	1X GREAT WESTERN BANK 19809 PRARIE STREET CHATSWORTH, CA 91311	HAZNET	S103947185 N/A
---	---	--------	-------------------

HAZNET:

Gepaid: CAC001076296
 Tepaid: CAT080013352
 Gen County: Los Angeles
 Tsd County: Los Angeles
 Tons: .2085
 Category: Tank bottom waste
 Disposal Method: Recycler
 Contact: GREAT WESTERN BANK
 Telephone: (000) 000-0000
 Mailing Address: 19809 PRARIE STREET
 CHATSWORTH, CA 91311
 County: Los Angeles

10	EXPRESSLY PORTRAITS INC 9301 TAMPA AVE UNIT 77 NORTHRIDGE, CA 91324	RCRIS-SQG FINDS	1000857307 CAD983667205
----	--	--------------------	----------------------------

RCRIS:

Owner: EXPRESSLY PORTRAITS INC
 (415) 578-9291
 EPA ID: CAD983667205
 Contact: MEL ORCHARD
 (415) 578-9291
 Classification: Small Quantity Generator
 Used Oil Recyc: No
 TSD Activities: Not reported
 Violation Status: No violations found

FINDS:

Other Pertinent Environmental Activity Identified at Site:
 Facility Registry System (FRS)
 Resource Conservation and Recovery Act Information system (RCRAINFO)

10	PHOTO MAKERS 9301 TAMPA AVE STE 46 NORTHRIDGE, CA 91324	HAZNET	S103981844 N/A
----	--	--------	-------------------

HAZNET:

Gepaid: CAL000161782
 Tepaid: CAD981402522
 Gen County: Los Angeles
 Tsd County: Kern
 Tons: .0225
 Category: Photochemicals/photoprocessing waste
 Disposal Method: Recycler
 Contact: PHOTO MAKERS INC
 Telephone: (714) 994-2284
 Mailing Address: 6481 ORANGETHORPE AVE #20
 BUENA PARK, CA 90620 - 1318
 County: Los Angeles

MAP FINDINGS

Map ID
 Direction
 Distance
 Distance (ft.)Site

EDR ID Number
 EPA ID Number

Database(s)

10

**NORTHRIDGE FASHION CENTER
 9301 TAMPA AVE N
 NORTHRIDGE, CA 91324**

**LUST S101297646
 N/A**

State LUST:

Cross Street:	PLUMMER	Confirm Leak:	Not reported
Qty Leaked:	Not reported	Prelim Assess:	Not reported
Case Number	913240389	Remed Plan:	Not reported
Reg Board:	Los Angeles Region	Monitoring:	4/18/1997
Chemical:	Gasoline		
Lead Agency:	Regional Board		
Local Agency :	19050		
Case Type:	Other ground water affected		
Status:	Signed off, remedial action completed or deemed unnecessary		
County:	Los Angeles		
Abate Method:	Pump and Treat Ground Water - generally employed to remove dissolved contaminants		
Review Date:	Not reported		
Workplan:	Not reported		
Pollution Char:	Not reported		
Remed Action:	4/18/1997		
Close Date:	7/11/1997		
Release Date:	7/17/1987		
Cleanup Fund Id :	Not reported		
Discover Date :	Not reported		
Enforcement Dt :	Not reported		
Enf Type:	Not reported		
Enter Date :	9/9/1987		
Funding:	Not reported		
Staff Initials:	UNK		
How Discovered:	Not reported		
How Stopped:	Not reported		
Interim :	Yes		
Leak Cause:	Unknown		
Leak Source:	Unknown		
MTBE Date :	1/1/1965		
Max MTBE GW :	ND		
MTBE Tested:	MTBE Detected. Site tested for MTBE & MTBE detected		
Priority:	Not reported		
Local Case # :	Not reported		
Beneficial:	Not reported		
Staff :	JH		
GW Qualifies :	Not reported		
Max MTBE Soil :	Not reported		
Soil Qualifies :	Not reported		
Hydr Basin #:	Not reported		
Operator :	HAWLEY, ROBERT F.		
Oversight Prgm:	RB Lead Underground Storage Tank		
Oversight Prgm :	UST		
Review Date :	7/2/1997		
Stop Date :	Not reported		
Work Suspended :	Not reported		
Responsible Party:	NORTHRIDGE FASHION CENTER		
RP Address:	9301 TAMPA AVE., NORTHRIDGE, CA 91324-2501		
Global Id:	T0603702159		
Org Name:	Not reported		
Contact Person:	Not reported		
MTBE Conc:	1		
Mtbe Fuel:	1		

MAP FINDINGS

Map ID
 Direction
 Distance
 Distance (ft.)Site

EDR ID Number
 EPA ID Number

Database(s)

NORTHRIDGE FASHION CENTER (Continued)

S101297646

Water System Name: LOS ANGELES DEPARTMENT OF WATER AND POWER
 Well Name: RESEDA WELL 08 - INACTIVE
 Distance To Lust: 4193.7503970037939456496589594
 Waste Discharge Global ID: W0603710067
 Waste Disch Assigned Name: 02N/16W-27F02 S

LUST Region 4:

Report Date: 7/17/1987
 Lead Agency: Regional Board
 Local Agency: 19050
 Case Number: 913240389
 Substance: Gasoline
 Case Type: Groundwater
 Status: Signed off, remedial action completed or deemed unnecessary
 Region: 4
 Staff: JH

**10 MACY'S WEST INC
 9301 TAMPA AVE
 NORTHRIDGE, CA 91324**

**HAZNET S104576010
 N/A**

HAZNET:

Gepaid: CAL000035227
 Tepaid: CAD050806850
 Gen County: Los Angeles
 Tsd County: Los Angeles
 Tons: 0.35
 Category: Off-specification, aged, or surplus organics
 Disposal Method: Transfer Station
 Contact: FEDERATED DEPT STORES
 Telephone: (523) 579-7078
 Mailing Address: PO BOX 7888
 SAN FRANCISCO, CA 94120

County Los Angeles

Gepaid: CAL000035227
 Tepaid: CAD050806850
 Gen County: Los Angeles
 Tsd County: Los Angeles
 Tons: .5585
 Category: Off-specification, aged, or surplus organics
 Disposal Method: Transfer Station
 Contact: FEDERATED DEPT STORES
 Telephone: (523) 579-7078
 Mailing Address: PO BOX 7888
 SAN FRANCISCO, CA 94120

County Los Angeles

**10 CORPORATE GOODYEAR/JUST TIRES
 9301 TAMPA AVE, UNIT #300
 NORTHRIDGE, CA 91324**

**HAZNET S103958618
 N/A**

MAP FINDINGS

Map ID
 Direction
 Distance
 Distance (ft.) Site

EDR ID Number

Database(s) EPA ID Number

UK NORTHRIDGE INC (Continued)

S103993049

HAZNET:

Gepaid:	CAC000772864
Tepaid:	CAD009007626
Gen County:	Los Angeles
Tsd County:	Los Angeles
Tons:	.8428
Category:	Asbestos-containing waste
Disposal Method:	Disposal, Land Fill
Contact:	UK NORTHRIDGE INC
Telephone:	(000) 000-0000
Mailing Address:	9301 TAMPA AVE NORTHRIDGE, CA 91324
County	Los Angeles
Gepaid:	CAC000772864
Tepaid:	AZR000005454
Gen County:	Los Angeles
Tsd County:	0
Tons:	0.1653
Category:	Polychlorinated biphenyls and material containing PCB's
Disposal Method:	Not reported
Contact:	UK NORTHRIDGE INC
Telephone:	(000) 000-0000
Mailing Address:	9301 TAMPA AVE NORTHRIDGE, CA 91324
County	Los Angeles
Gepaid:	CAC000772864
Tepaid:	CAD009007626
Gen County:	Los Angeles
Tsd County:	Los Angeles
Tons:	160.1320
Category:	Asbestos-containing waste
Disposal Method:	Disposal, Land Fill
Contact:	UK NORTHRIDGE INC
Telephone:	(000) 000-0000
Mailing Address:	9301 TAMPA AVE NORTHRIDGE, CA 91324
County	Los Angeles

10

**FIRESTONE
 9301 TAMPA AVE
 NORTHRIDGE, CA 91324**

**HIST UST U001567365
 N/A**

UST HIST:

Facility ID:	60977	Container Num:	1
Tank Num:	1	Year Installed:	Not reported
Tank Capacity:	0	Tank Construction:	Not reported
Tank Used for:	WASTE	Telephone:	(818) 993-7734
Type of Fuel:	WASTE OIL	Region:	STATE
Leak Detection:	None	Other Type:	Not reported
Contact Name:	C.W. MELLOR		
Total Tanks:	4		
Facility Type:	1		
Facility ID:	60977	Container Num:	2
Tank Num:	2	Year Installed:	Not reported
Tank Capacity:	0		
Tank Used for:	PRODUCT		

MAP FINDINGS

Map ID
 Direction
 Distance
 Distance (ft.)Site

EDR ID Number
 EPA ID Number

Database(s)

FIRESTONE (Continued)

U001567365

Type of Fuel:	UNLEADED	Tank Construction:	Not reported
Leak Detection:	None	Telephone:	(818) 993-7734
Contact Name:	C.W. MELLOR	Region:	STATE
Total Tanks:	4	Other Type:	Not reported
Facility Type:	1		
Facility ID:	60977	Container Num:	3
Tank Num:	3	Year Installed:	Not reported
Tank Capacity:	0		
Tank Used for:	PRODUCT	Tank Construction:	Not reported
Type of Fuel:	REGULAR	Telephone:	(818) 993-7734
Leak Detection:	None	Region:	STATE
Contact Name:	C.W. MELLOR	Other Type:	Not reported
Total Tanks:	4		
Facility Type:	1		
Facility ID:	60977	Container Num:	4
Tank Num:	4	Year Installed:	Not reported
Tank Capacity:	0		
Tank Used for:	PRODUCT	Tank Construction:	Not reported
Type of Fuel:	PREMIUM	Telephone:	(818) 993-7734
Leak Detection:	None	Region:	STATE
Contact Name:	C.W. MELLOR	Other Type:	Not reported
Total Tanks:	4		
Facility Type:	1		

10

U K NORTHRIDE INC
9301 TAMPA AVE
NORTHRIDGE, CA 91324

CA FID UST S101582784
N/A

FID:

Facility ID:	19001392	Regulate ID:	00060977
Reg By:	Inactive Underground Storage Tank Location	SIC Code:	Not reported
Cortese Code:	Not reported	Facility Tel:	(818) 885-9700
Status:	Inactive		
Mail To:	Not reported		
	1200 FIRESTONE PKY		
	NORTHRIDGE, CA 91324		
Contact:	Not reported	Contact Tel:	Not reported
DUNs No:	Not reported	NPDES No:	Not reported
Creation:	10/22/93	Modified:	00/00/00
EPA ID:	Not reported		
Comments:	Not reported		

10

MILLER'S OUTPOST
9301 TAMPA
NORTHRIDGE, CA 91324

HAZNET S100943670
Cortese N/A

HAZNET:

Gepaid:	CAC000976120
Tepaid:	CAD067786749
Gen County:	Los Angeles
Tsd County:	Los Angeles
Tons:	4.6354
Category:	Asbestos-containing waste
Disposal Method:	Disposal, Land Fill
Contact:	HUB DISTRIBUTING
Telephone:	(000) 000-0000

MAP FINDINGS

Map ID
 Direction
 Distance
 Distance (ft.)Site

EDR ID Number

Database(s) EPA ID Number

MILLER'S OUTPOST (Continued)

S100943670

Mailing Address: P.O. BOX 5996
 ONTARIO, CA 91761
 County Los Angeles
 Gepaid: CAC000976120
 Tepaid: CAD009007626
 Gen County: Los Angeles
 Tsd County: Los Angeles
 Tons: 27.8124
 Category: Asbestos-containing waste
 Disposal Method: Disposal, Land Fill
 Contact: HUB DISTRIBUTING
 Telephone: (000) 000-0000
 Mailing Address: P.O. BOX 5996
 ONTARIO, CA 91761
 County Los Angeles

CORTESE:

Reg Id: 913240389
 Region: CORTESE
 Reg By: Leaking Underground Storage Tanks

10

**NORTHRIDGE FASHION CTR
 9301 TAMPA AVE
 NORTHRIDGE, CA 91324**

**HAZNET S103979581
 N/A**

HAZNET:

Gepaid: CAC000950808
 Tepaid: WAD009477175
 Gen County: Los Angeles
 Tsd County: 99
 Tons: 2.0000
 Category: Other organic solids
 Disposal Method: Recycler
 Contact: MEPC/JOHN GRAHAM
 Telephone: (214) 986-5000
 Mailing Address: 725 S FIGUEROA AVE, #1590
 LOS ANGELES, CA 90017
 County Los Angeles

11

**ROBINSON MAY INC
 9200 SHIRLEY AVENUE
 NORTHRIDGE, CA 91234**

**HAZNET S105087620
 N/A**

HAZNET:

Gepaid: CAC002298153
 Tepaid: AZD983473539
 Gen County: Los Angeles
 Tsd County: 99
 Tons: 1.4204
 Category:
 Disposal Method: Disposal, Land Fill
 Contact: ROBINSON MAY INC
 Telephone: (314) 342-6395
 Mailing Address: 611 OLIVE STREET 14TH FLOOR
 ST LOUIS, MO 63101
 County Los Angeles

MAP FINDINGS

Map ID			EDR ID Number
Direction			
Distance			
Distance (ft.)	Site	Database(s)	EPA ID Number

12	GREAT WESTERN BANK NORTHRIDGE 19735 DEARBORN AVE NORTHRIDGE, CA 91311	RCRIS-SQG FINDS	1000857476 CAD983669136
----	--	----------------------------------	--

RCRIS:

Owner: W AND K INVESTMENT CO
(310) 314-2548

EPA ID: CAD983669136

Contact: VINCENT ROTHEMICH
(818) 775-4028

Classification: Small Quantity Generator
Used Oil Recyc: No
TSDF Activities: Not reported

Violation Status: No violations found

FINDS:

Other Pertinent Environmental Activity Identified at Site:
Facility Registry System (FRS)
Resource Conservation and Recovery Act Information system (RCRAINFO)

12	HILL INDUSTRIES INC 19734 DEARBORN ST CHATSWORTH, CA 91311	HAZNET	S100616152 N/A
----	---	---------------	---------------------------------

HAZNET:

Gepaid: CAL000020755
Tepaid: CAD099452708
Gen County: Los Angeles
Tsd County: Los Angeles
Tons: .8006
Category: Waste oil and mixed oil
Disposal Method: Recycler
Contact: HARRY LEBOVITZ
Telephone: (000) 000-0000
Mailing Address: 19734 DEARBORN ST
CHATSWORTH, CA 91311

County: Los Angeles

Gepaid: CAL000020755
Tepaid: CAD099452708
Gen County: Los Angeles
Tsd County: Los Angeles
Tons: .4587
Category: Oil/water separation sludge
Disposal Method: Recycler
Contact: HARRY LEBOVITZ
Telephone: (000) 000-0000
Mailing Address: 19734 DEARBORN ST
CHATSWORTH, CA 91311

County: Los Angeles

MAP FINDINGS

Map ID
 Direction
 Distance
 Distance (ft.)Site

EDR ID Number

Database(s) EPA ID Number

HILL INDUSTRIES INC (Continued)

S100616152

Gepaid: CAL000020755
 Tepaid: CAD099452708
 Gen County: Los Angeles
 Tsd County: Los Angeles
 Tons: .5004
 Category: Oil/water separation sludge
 Disposal Method: Recycler
 Contact: HARRY LBOVITZ
 Telephone: (000) 000-0000
 Mailing Address: 19734 DEARBORN ST
 CHATSWORTH, CA 91311
 County: Los Angeles

12

**WASHINGTON MUTUAL BANK
 19735 DEARBORN AVE
 NORTHRIDGE, CA 91311**

**HAZNET S103995092
 N/A**

HAZNET:

Gepaid: CAD983669136
 Tepaid: AZD049318009
 Gen County: Los Angeles
 Tsd County: 99
 Tons: 1.2510
 Category: Unspecified organic liquid mixture
 Disposal Method: Transfer Station
 Contact: WASHINGTON MUTUAL BANK
 Telephone: (818) 775-4009
 Mailing Address: 9401 CORBIN AVENUE MS N020202
 NORTHRIDGE, CA 91324
 County: Los Angeles

Gepaid: CAD983669136
 Tepaid: AZD049318009
 Gen County: Los Angeles
 Tsd County: 99
 Tons: .5117
 Category: Laboratory waste chemicals
 Disposal Method: Transfer Station
 Contact: WASHINGTON MUTUAL BANK
 Telephone: (818) 775-4009
 Mailing Address: 9401 CORBIN AVENUE MS N020202
 NORTHRIDGE, CA 91324
 County: Los Angeles

Gepaid: CAD983669136
 Tepaid: AZD049318009
 Gen County: Los Angeles
 Tsd County: 99
 Tons: .4170
 Category: Unspecified aqueous solution
 Disposal Method: Transfer Station
 Contact: WASHINGTON MUTUAL BANK
 Telephone: (818) 775-4009
 Mailing Address: 9401 CORBIN AVENUE MS N020202
 NORTHRIDGE, CA 91324
 County: Los Angeles

MAP FINDINGS

Map ID
 Direction
 Distance
 Distance (ft.)Site

EDR ID Number

Database(s) EPA ID Number

WASHINGTON MUTUAL BANK (Continued)

S103995092

Gepaid: CAD983669136
 Tepaid: AZD049318009
 Gen County: Los Angeles
 Tsd County: 99
 Tons: .6255
 Category:
 Disposal Method: Transfer Station
 Contact: WASHINGTON MUTUAL BANK
 Telephone: (818) 775-4009
 Mailing Address: 9401 CORBIN AVENUE MS N020202
 NORTHBRIDGE, CA 91324
 County: Los Angeles

Gepaid: CAD983669136
 Tepaid: AZD049318009
 Gen County: Los Angeles
 Tsd County: 99
 Tons: 1.0425
 Category: Photochemicals/photoprocessing waste
 Disposal Method: Not reported
 Contact: WASHINGTON MUTUAL BANK
 Telephone: (818) 775-4009
 Mailing Address: 9401 CORBIN AVENUE MS N020202
 NORTHBRIDGE, CA 91324
 County: Los Angeles

The CA HAZNET database contains 54 additional records for this site.
 Please contact your EDR Account Executive for more information.

13 **FASHION CARE CLEANERS**
9060 TAMPA AVE.
NORTHBRIDGE, CA 91321

CLEANERS S105266488
N/A

CA Cleaners:
 Create Date: 09/27/1984
 Inactive Date: 04/30/1986
 EPA Id: CAX000115618
 County: Los Angeles

13 **FASHION CARE CLEANERS**
9060 TAMPA AVE
NORTHBRIDGE, CA 91324

RCRIS-SQG 1000242055
FINDS CAD981456767
CLEANERS

RCRIS:
 Owner: LEE JOHN AND K. CHAN
 (415) 555-1212
 EPA ID: CAD981456767
 Contact: ENVIRONMENTAL MANAGER
 (818) 993-3807
 Classification: Small Quantity Generator
 Used Oil Recyc: No
 TSDF Activities: Not reported

MAP FINDINGS

Map ID
Direction
Distance
Distance (ft.)Site

EDR ID Number
Database(s) EPA ID Number

FASHION CARE CLEANERS (Continued)

1000242055

Violation Status: No violations found

FINDS:

Other Pertinent Environmental Activity Identified at Site:
Facility Registry System (FRS)
Resource Conservation and Recovery Act Information system (RCRAINFO)

CA Cleaners:

Create Date: 05/09/1990
Inactive Date: 01/01/1995
EPA Id: CAL000022386
County : Los Angeles

Create Date: 04/10/1987
Inactive Date: 01/01/1995
EPA Id: CAD981456767
County : Los Angeles

13

**MIRAGE CLEANERS
TAMPA AVE
NORTHRIDGE, CA 91324**

**RCRIS-SQG 1001023143
FINDS CAR000005017
HAZNET
CLEANERS**

RCRIS:

Owner: HYRO VELIK
(818) 772-1179
EPA ID: CAR000005017
Contact: HYRO VELIK
(818) 772-1179
Classification: Small Quantity Generator
Used Oil Recyc: No
TSDF Activities: Not reported
Violation Status: No violations found

FINDS:

Other Pertinent Environmental Activity Identified at Site:
Facility Registry System (FRS)
Resource Conservation and Recovery Act Information system (RCRAINFO)

CA Cleaners:

Create Date: 12/08/1995
Inactive Date: 0
EPA Id: CAR000005017
County : Los Angeles

HAZNET:

Gepaid: CAR000005017
Tepaid: CAD981397417
Gen County: Los Angeles
Tsd County: Los Angeles
Tons: .1917
Category: Halogenated solvents (chloroform, methyl chloride, perchloroethylene, etc.)
Disposal Method: Recycler
Contact: HYRO VELIK
Telephone: (818) 772-1179
Mailing Address: 9074 TAMPA AVE
NORTHRIDGE, CA 91324 - 3523
County Los Angeles

MAP FINDINGS

Map ID
 Direction
 Distance
 Distance (ft.)Site

EDR ID Number

Database(s) EPA ID Number

MIRAGE CLEANERS (Continued)

1001023143

Gepaid: CAR000005017
 Tepaid: CAD981397417
 Gen County: Los Angeles
 Tsd County: Los Angeles
 Tons: 1.2118
 Category: Halogenated solvents (chloroform, methyl chloride, perchloroethylene, etc.)
 Disposal Method: Recycler
 Contact: HYRO VELIK
 Telephone: (818) 772-1179
 Mailing Address: 9074 TAMPA AVE
 NORTHRIDGE, CA 91324 - 3523
 County: Los Angeles

Gepaid: CAR000005017
 Tepaid: CAD981397417
 Gen County: Los Angeles
 Tsd County: Los Angeles
 Tons: .1376
 Category: Halogenated solvents (chloroform, methyl chloride, perchloroethylene, etc.)
 Disposal Method: Recycler
 Contact: HYRO VELIK
 Telephone: (818) 772-1179
 Mailing Address: 9074 TAMPA AVE
 NORTHRIDGE, CA 91324 - 3523
 County: Los Angeles

Gepaid: CAR000005017
 Tepaid: CAD981397417
 Gen County: Los Angeles
 Tsd County: Los Angeles
 Tons: .1667
 Category: Halogenated solvents (chloroform, methyl chloride, perchloroethylene, etc.)
 Disposal Method: Recycler
 Contact: HYRO VELIK
 Telephone: (818) 772-1179
 Mailing Address: 9074 TAMPA AVE
 NORTHRIDGE, CA 91324 - 3523
 County: Los Angeles

Gepaid: CAR000005017
 Tepaid: CAD981397417
 Gen County: Los Angeles
 Tsd County: Los Angeles
 Tons: .4631
 Category: Halogenated solvents (chloroform, methyl chloride, perchloroethylene, etc.)
 Disposal Method: Not reported
 Contact: HYRO VELIK
 Telephone: (818) 772-1179
 Mailing Address: 9074 TAMPA AVE
 NORTHRIDGE, CA 91324 - 3523
 County: Los Angeles

The CA HAZNET database contains 2 additional records for this site.
 Please contact your EDR Account Executive for more information.

13

**NORTHRIDGE AUTO CENTER INC.
 19340 NORDHOFF
 NORTHRIDGE, CA 91324**

**RCRIS-SQG 1000409915
 FINDS CAD982371924**

MAP FINDINGS

Map ID			EDR ID Number
Direction			
Distance			
Distance (ft.)	Site	Database(s)	EPA ID Number

NORTHRIDGE AUTO CENTER INC. (Continued)

1000409915

RCRIS:

Owner: HULON R FULLER
(415) 555-1212
EPA ID: CAD982371924
Contact: ENVIRONMENTAL MANAGER
(818) 993-0944

Classification: Small Quantity Generator
Used Oil Recyc: No
TSDF Activities: Not reported
Violation Status: No violations found

FINDS:

Other Pertinent Environmental Activity Identified at Site:
Facility Registry System (FRS)
Resource Conservation and Recovery Act Information system (RCRAINFO)

13 **TAMPA VENTURES LTD**
19340 NORDHOFF ST
NORTHRIDGE, CA 91326

HAZNET S102804280
N/A

HAZNET:

Gepaid: CAC001052936
Tepaid: CAT080013352
Gen County: Los Angeles
Tsd County: Los Angeles
Tons: 7.5060
Category: Tank bottom waste
Disposal Method: Recycler
Contact: TAMPA VENTURE LTD
Telephone: (000) 000-0000
Mailing Address: 2029 CENTURY PARK EAST
LOS ANGELES, CA 90067
County: Los Angeles

13 **TAMPA VENTURES, LTD.**
19340 NORDHOFF ST
NORTHRIDGE, CA 91324

UST U003781260
N/A

State UST:

Facility ID: 24932
Total Tanks: 1
Region: STATE
Local Agency: Los Angeles, Los Angeles County

13 **EXXON**
19260 NORDHOFF ST
NORTHRIDGE, CA 91324

HAZNET S105034347
Cortese N/A

MAP FINDINGS

Map ID
 Direction
 Distance
 Distance (ft.)Site

EDR ID Number

Database(s) EPA ID Number

EXXON (Continued)

S105034347

HAZNET:

Gepaid: CAD983604570
 Tepaid: CAD980883177
 Gen County: Los Angeles
 Tsd County: Kern
 Tons: .4587
 Category: Unspecified oil-containing waste
 Disposal Method: Recycler
 Contact: TAMPA EXXON
 Telephone: (818) 701-1919
 Mailing Address: 19260 NORDHOFF ST
 NORTHRIDGE, CA 91324
 County Los Angeles

Gepaid: CAD983604570
 Tepaid: CAT000613893
 Gen County: Los Angeles
 Tsd County: Los Angeles
 Tons: 0.35
 Category: Aqueous solution with less than 10% total organic residues
 Disposal Method: Transfer Station
 Contact: TAMPA EXXON
 Telephone: (818) 701-1919
 Mailing Address: 19260 NORDHOFF ST
 NORTHRIDGE, CA 91324
 County Los Angeles

Gepaid: CAD983604570
 Tepaid: CAT000613976
 Gen County: Los Angeles
 Tsd County: Orange
 Tons: 0.1125
 Category: Liquids with halogenated organic compounds > 1000 mg/l
 Disposal Method: Transfer Station
 Contact: TAMPA EXXON
 Telephone: (818) 701-1919
 Mailing Address: 19260 NORDHOFF ST
 NORTHRIDGE, CA 91324
 County Los Angeles

Gepaid: CAD983604570
 Tepaid: CAT000613893
 Gen County: Los Angeles
 Tsd County: Los Angeles
 Tons: .1250
 Category: Aqueous solution with less than 10% total organic residues
 Disposal Method: Transfer Station
 Contact: TAMPA EXXON
 Telephone: (818) 701-1919
 Mailing Address: 19260 NORDHOFF ST
 NORTHRIDGE, CA 91324
 County Los Angeles

MAP FINDINGS

Map ID
 Direction
 Distance
 Distance (ft.)Site

EDR ID Number
 EPA ID Number

Database(s)

EXXON (Continued)

S105034347

Gepaid: CAD983604570
 Tepad: CAT000613893
 Gen County: Los Angeles
 Tsd County: Los Angeles
 Tons: .1042
 Category: Aqueous solution with less than 10% total organic residues
 Disposal Method: Transfer Station
 Contact: TAMPA EXXON
 Telephone: (818) 701-1919
 Mailing Address: 19260 NORDHOFF ST
 NORTHBRIDGE, CA 91324
 County: Los Angeles

CORTESE:

Reg Id: 913240670
 Region: CORTESE
 Reg By: Leaking Underground Storage Tanks

13

**EXXON #7-3417 (FORMER)
 19260 NORDHOFF ST
 NORTHBRIDGE, CA 91324**

**LUST S101297636
 N/A**

State LUST:

Cross Street:	TAMPA AVE	Confirm Leak:	Not reported
Qty Leaked:	Not reported	Prelim Assess:	Not reported
Case Number:	913240670	Remed Plan:	Not reported
Reg Board:	Los Angeles Region	Monitoring:	Not reported
Chemical:	Gasoline		
Lead Agency:	Regional Board		
Local Agency :	19050		
Case Type:	Other ground water affected		
Status:	Signed off, remedial action completed or deemed unnecessary		
County:	Los Angeles		
Review Date:	Not reported		
Workplan:	Not reported		
Pollution Char:	Not reported		
Remed Action:	Not reported		
Close Date:	7/19/1996		
Release Date:	3/13/1990		
Cleanup Fund Id :	Not reported		
Discover Date :	Not reported		
Enforcement Dt :	Not reported		
Enf Type:	Not reported		
Enter Date :	3/5/1990		
Funding:	Not reported		
Staff Initials:	UNK		
How Discovered:	Not reported		
How Stopped:	Not reported		
Interim :	Not reported		
Leak Cause:	Not reported		
Leak Source:	Not reported		
MTBE Date :	Not reported		
Max MTBE GW :	Not reported		
MTBE Tested:	Site NOT Tested for MTBE.Includes Unknown and Not Analyzed.		
Priority:	Not reported		
Local Case # :	Not reported		
Beneficial:	Not reported		
Staff :	JH		
GW Qualifies :	Not reported		

MAP FINDINGS

Map ID
 Direction
 Distance
 Distance (ft.) Site

EDR ID Number

Database(s) EPA ID Number

EXXON #7-3417 (FORMER) (Continued)

S101297636

Max MTBE Soil : Not reported
 Soil Qualifies : Not reported
 Hydr Basin #: Not reported
 Operator : OLD CASE #032090-01
 Oversight Prgm: RB Lead Underground Storage Tank
 Oversight Prgm : UST
 Review Date : 8/27/1996
 Stop Date : Not reported
 Work Suspended : Not reported
 Responsible Party EXXON COMPANY, USA
 RP Address: 23101 LAKE CENTER DR, SUITE 250, LAKE FOREST CA 92630 D
 Global Id: T0603702167
 Org Name: Not reported
 Contact Person: Not reported
 MTBE Conc: 0
 Mtbe Fuel: 1
 Water System Name: LOS ANGELES DEPARTMENT OF WATER AND POWER
 Well Name: RESEDA WELL 08 - INACTIVE
 Distance To Lust: 2882.1841038503313687398365114
 Waste Discharge Global ID: W0603710067
 Waste Disch Assigned Name: 02N/16W-27F02 S

LUST Region 4:

Report Date: 3/13/1990
 Lead Agency: Regional Board
 Local Agency: 19050
 Case Number: 913240670
 Substance: Gasoline
 Case Type: Groundwater
 Status: Signed off, remedial action completed or deemed unnecessary
 Region: 4
 Staff: Not reported

13

**161107C STATION 5732
 19301 NORDHOFF ST
 NORTHRIDGE, CA 91324**

**CA FID UST S101582741
 N/A**

FID:

Facility ID:	19001254	Regulate ID:	00007565
Reg By:	Active Underground Storage Tank Location		
Cortese Code:	Not reported	SIC Code:	Not reported
Status:	Active	Facility Tel:	(818) 349-0100
Mail To:	Not reported 3701 WILSHIRE BOULEVARD-S NORTHRIDGE, CA 91324		
Contact:	Not reported	Contact Tel:	Not reported
DUNs No:	Not reported	NPDES No:	Not reported
Creation:	10/22/93	Modified:	00/00/00
EPA ID:	Not reported		
Comments:	Not reported		

13

**TOSCO CORPORATION #30966
 19301 NORDHOFF ST
 NORTHRIDGE, CA 91324**

**UST U003780739
 N/A**

State UST:

Facility ID: 24292
 Total Tanks: 1
 Region: STATE

MAP FINDINGS

Map ID		EDR ID Number
Direction		
Distance		
Distance (ft.)Site	Database(s)	EPA ID Number

TOSCO CORPORATION #30966 (Continued)

U003780739

Local Agency: Los Angeles, Los Angeles County

13 **UNION OIL SERVICE STATION 5732
19301 NORDHOFF ST
NORTHRIDGE, CA 91324**

**LUST 1000166987
HIST UST N/A**

State LUST:

Cross Street:	TAMPA		
Qty Leaked:	Not reported	Confirm Leak:	Not reported
Case Number	913240698	Prelim Assess:	Not reported
Reg Board:	Los Angeles Region	Remed Plan:	Not reported
Chemical:	Diesel	Monitoring:	Not reported
Lead Agency:	Regional Board		
Local Agency :	19050		
Case Type:	Other ground water affected		
Status:	Signed off, remedial action completed or deemed unnecessary		
County:	Los Angeles		
Review Date:	Not reported		
Workplan:	Not reported		
Pollution Char:	Not reported		
Remed Action:	Not reported		
Close Date:	10/2/2000		
Release Date:	4/22/1986		
Cleanup Fund Id :	Not reported		
Discover Date :	4/22/1986		
Enforcement Dt :	Not reported		
Enf Type:	Not reported		
Enter Date :	8/11/1987		
Funding:	Not reported		
Staff Initials:	UNK		
How Discovered:	Not reported		
How Stopped:	Not reported		
Interim :	Not reported		
Leak Cause:	Unknown		
Leak Source:	Unknown		
MTBE Date :	1/1/1965		
Max MTBE GW :	17		
MTBE Tested:	MTBE Detected. Site tested for MTBE & MTBE detected		
Priority:	1C		
Local Case # :	Not reported		
Beneficial:	Not reported		
Staff :	CEC		
GW Qualifies :	Not reported		
Max MTBE Soil :	0.8		
Soil Qualifies :	Not reported		
Hydr Basin #:	Not reported		
Operator :	OLD CASE #003025		
Oversight Prgm:	RB Lead Underground Storage Tank		
Oversight Prgm :	UST		
Review Date :	1/15/2001		
Stop Date :	Not reported		
Work Suspended :	Not reported		
Responsible Party	TOSCO/76 PRODUCTS TEAM		
RP Address:	P.O. BOX 25376, SANTA ANA, CA 92799-5376		
Global Id:	T0603702169		
Org Name:	Not reported		
Contact Person:	Not reported		
MTBE Conc:	2		
Mtbe Fuel:	0		

MAP FINDINGS

Map ID
 Direction
 Distance
 Distance (ft.)Site

EDR ID Number

Database(s) EPA ID Number

UNION OIL SERVICE STATION 5732 (Continued)

1000166987

Water System Name: LOS ANGELES DEPARTMENT OF WATER AND POWER
 Well Name: RESEDA WELL 08 - INACTIVE
 Distance To LUST: 3088.0071130673108895565959225
 Waste Discharge Global ID: W0603710067
 Waste Disch Assigned Name: 02N/16W-27F02 S

LUST Region 4:

Report Date: 4/22/1986
 Lead Agency: Regional Board
 Local Agency: 19050
 Case Number: 913240698
 Substance: Diesel
 Case Type: Groundwater
 Status: Signed off, remedial action completed or deemed unnecessary
 Region: 4
 Staff: CEC

UST HIST:

Facility ID:	55395		
Tank Num:	1	Container Num:	5732-00
Tank Capacity:	0	Year Installed:	Not reported
Tank Used for:	WASTE		
Type of Fuel:	WASTE OIL	Tank Construction:	Not reported
Leak Detection:	None		
Contact Name:	VINCE BITETTO, JR.	Telephone:	(818) 349-0100
Total Tanks:	1	Region:	STATE
Facility Type:	1	Other Type:	Not reported

13

**SERVICE STATION 5732
 19301 NORDHOFF ST
 NORTHRIDGE, CA 91324**

**HIST UST U001567390
 N/A**

UST HIST:

Facility ID:	7565		
Tank Num:	1	Container Num:	5732-4
Tank Capacity:	280	Year Installed:	1967
Tank Used for:	WASTE		
Type of Fuel:	WASTE OIL	Tank Construction:	Not reported
Leak Detection:	Stock Inventor, Pressure Test		
Contact Name:	VINCE BITETTO JR.	Telephone:	(818) 349-0100
Total Tanks:	4	Region:	STATE
Facility Type:	1	Other Type:	Not reported

Facility ID:	7565		
Tank Num:	2	Container Num:	5732-3
Tank Capacity:	10000	Year Installed:	1981
Tank Used for:	PRODUCT		
Type of Fuel:	DIESEL	Tank Construction:	Not reported
Leak Detection:	Stock Inventor, Pressure Test		
Contact Name:	VINCE BITETTO JR.	Telephone:	(818) 349-0100
Total Tanks:	4	Region:	STATE
Facility Type:	1	Other Type:	Not reported

Facility ID:	7565		
Tank Num:	3	Container Num:	5732-2
Tank Capacity:	9950	Year Installed:	1967
Tank Used for:	PRODUCT		
Type of Fuel:	PREMIUM	Tank Construction:	Not reported
Leak Detection:	Stock Inventor, Pressure Test		
Contact Name:	VINCE BITETTO JR.	Telephone:	(818) 349-0100

MAP FINDINGS

Map ID
 Direction
 Distance
 Distance (ft.)Site

EDR ID Number

Database(s) EPA ID Number

SERVICE STATION 5732 (Continued)

U001567390

Total Tanks:	4	Region:	STATE
Facility Type:	1	Other Type:	Not reported
Facility ID:	7565		
Tank Num:	4	Container Num:	5732-1
Tank Capacity:	9950	Year Installed:	1967
Tank Used for:	PRODUCT		
Type of Fuel:	UNLEADED	Tank Construction:	Not reported
Leak Detection:	Stock Inventor, Pressure Test		
Contact Name:	VINCE BITETTO JR.	Telephone:	(818) 349-0100
Total Tanks:	4	Region:	STATE
Facility Type:	1	Other Type:	Not reported

13

**UNOCAL SERVICE STATION #5732
 19301 NORDHOFF
 NORTHRIDGE, CA 91324**

**HAZNET S103638756
 Cortese N/A**

HAZNET:

Gepaid:	CAD982338386
Tepaid:	CAD028409019
Gen County:	Los Angeles
Tsd County:	Los Angeles
Tons:	1.2301
Category:	Aqueous solution with less than 10% total organic residues
Disposal Method:	Treatment, Tank
Contact:	UNION OIL COMPANY OF CALIFORNI
Telephone:	(714) 428-6560
Mailing Address:	PO BOX 25376 SANTA ANA, CA 92799 - 5376
County	Los Angeles
Gepaid:	CAD982338386
Tepaid:	CAD099452708
Gen County:	Los Angeles
Tsd County:	Los Angeles
Tons:	.9174
Category:	Oil/water separation sludge
Disposal Method:	Recycler
Contact:	UNION OIL COMPANY OF CALIFORNI
Telephone:	(714) 428-6560
Mailing Address:	PO BOX 25376 SANTA ANA, CA 92799 - 5376
County	Los Angeles
Gepaid:	CAD982338386
Tepaid:	CAD099452708
Gen County:	Los Angeles
Tsd County:	Los Angeles
Tons:	.1668
Category:	Unspecified aqueous solution
Disposal Method:	Recycler
Contact:	UNION OIL COMPANY OF CALIFORNI
Telephone:	(714) 428-6560
Mailing Address:	PO BOX 25376 SANTA ANA, CA 92799 - 5376
County	Los Angeles

MAP FINDINGS

Map ID
 Direction
 Distance
 Distance (ft.)Site

EDR ID Number

Database(s) EPA ID Number

UNOCAL SERVICE STATION #5732 (Continued)

S103638756

Gepaid: CAD982338386
 Tepaid: CAT080013352
 Gen County: Los Angeles
 Tsd County: Los Angeles
 Tons: .6880
 Category: Tank bottom waste
 Disposal Method: Recycler
 Contact: UNION OIL COMPANY OF CALIFORNI
 Telephone: (714) 428-6560
 Mailing Address: PO BOX 25376
 SANTA ANA, CA 92799 - 5376
 County Los Angeles

Gepaid: CAD982338386
 Tepaid: CAD028409019
 Gen County: Los Angeles
 Tsd County: Los Angeles
 Tons: .8840
 Category: Aqueous solution with less than 10% total organic residues
 Disposal Method: Treatment, Tank
 Contact: UNION OIL COMPANY OF CALIFORNI
 Telephone: (714) 428-6560
 Mailing Address: PO BOX 25376
 SANTA ANA, CA 92799 - 5376
 County Los Angeles

The CA HAZNET database contains 1 additional record for this site.
 Please contact your EDR Account Executive for more information.

CORTESE:

Reg Id: 913240698
 Region: CORTESE
 Reg By: Leaking Underground Storage Tanks

Reg Id: 3025
 Region: CORTESE
 Reg By: Leaking Underground Storage Tanks

13

**TOSCO CORPORATION SS#30966
 19301 NORDHOFF
 NORTHRIDGE, CA 91324**

**HAZNET S103991807
 N/A**

HAZNET:

Gepaid: CAL000161466
 Tepaid: CAT080013352
 Gen County: Los Angeles
 Tsd County: Los Angeles
 Tons: 1.0591
 Category: Aqueous solution with less than 10% total organic residues
 Disposal Method: Recycler
 Contact: TOSCO MARKETING
 Telephone: (602) 728-4180
 Mailing Address: P O BOX 52085
 PHOENIX, AZ 85072 - 2085
 County Los Angeles

MAP FINDINGS

Map ID
 Direction
 Distance
 Distance (ft.)Site

EDR ID Number
 EPA ID Number

Database(s)

TOSCO CORPORATION SS#30966 (Continued)

S103991807

Gepaid: CAL000161466
 Tepaid: CAD028409019
 Gen County: Los Angeles
 Tsd County: Los Angeles
 Tons: .2293
 Category: Aqueous solution with less than 10% total organic residues
 Disposal Method: Not reported
 Contact: TOSCO MARKETING
 Telephone: (602) 728-4180
 Mailing Address: P O BOX 52085
 PHOENIX, AZ 85072 - 2085
 County: Los Angeles

Gepaid: CAL000161466
 Tepaid: CAD028409019
 Gen County: Los Angeles
 Tsd County: Los Angeles
 Tons: 1.5929
 Category: Aqueous solution with 10% or more total organic residues
 Disposal Method: Treatment, Tank
 Contact: TOSCO MARKETING
 Telephone: (602) 728-4180
 Mailing Address: P O BOX 52085
 PHOENIX, AZ 85072 - 2085
 County: Los Angeles

13

**VINCENT F BITETTO JR/RANDEE
 19303 NORDHOFF ST
 NORTHRIDGE, CA 91324**

**CA FID UST S101586688
 N/A**

FID:
 Facility ID: 19054358 Regulate ID: Not reported
 Reg By: Inactive Underground Storage Tank Location
 Cortese Code: Not reported SIC Code: Not reported
 Status: Inactive Facility Tel: (213) 000-0000
 Mail To: Not reported
 19303 NORDHOFF ST
 NORTHRIDGE, CA 91324

Contact: Not reported Contact Tel: Not reported
 DUNs No: Not reported NPDES No: Not reported
 Creation: 10/22/93 Modified: 00/00/00
 EPA ID: Not reported
 Comments: Not reported

14

**LITTON GUIDANCE AND CONTROL SYSTEM
 19601 NORDHOFF ST
 NORTHRIDGE, CA 91324**

**HAZNET S103639141
 N/A**

HAZNET:
 Gepaid: CAD044429025
 Tepaid: CAD009007626
 Gen County: Los Angeles
 Tsd County: Los Angeles
 Tons: 20.4800
 Category: Asbestos-containing waste
 Disposal Method: Disposal, Land Fill
 Contact: LITTON GUIDANCE & CONTROL SYST
 Telephone: (000) 000-0000

MAP FINDINGS

Map ID
 Direction
 Distance
 Distance (ft.)Site

EDR ID Number

Database(s) EPA ID Number

LITTON GUIDANCE AND CONTROL SYSTEM (Continued)

S103639141

Mailing Address: 19601 NORDHOFF ST
 NORTHRIDGE, CA 91324 - 2422

County Los Angeles

Gepaid: CAD044429025
 Tepaid: CAD009452657
 Gen County: Los Angeles
 Tsd County: San Mateo
 Tons: 18.3684
 Category: Liquids with halogenated organic compounds > 1000 mg/l
 Disposal Method: Recycler
 Contact: LITTON GUIDANCE & CONTROL SYST
 Telephone: (000) 000-0000
 Mailing Address: 19601 NORDHOFF ST
 NORTHRIDGE, CA 91324 - 2422

County Los Angeles

Gepaid: CAD044429025
 Tepaid: CAD009452657
 Gen County: Los Angeles
 Tsd County: San Mateo
 Tons: .1740
 Category: Other empty containers 30 gallons or more
 Disposal Method: Recycler
 Contact: LITTON GUIDANCE & CONTROL SYST
 Telephone: (000) 000-0000
 Mailing Address: 19601 NORDHOFF ST
 NORTHRIDGE, CA 91324 - 2422

County Los Angeles

Gepaid: CAD044429025
 Tepaid: CAD009452657
 Gen County: Los Angeles
 Tsd County: San Mateo
 Tons: .0900
 Category: Off-specification, aged, or surplus organics
 Disposal Method: Recycler
 Contact: LITTON GUIDANCE & CONTROL SYST
 Telephone: (000) 000-0000
 Mailing Address: 19601 NORDHOFF ST
 NORTHRIDGE, CA 91324 - 2422

County Los Angeles

Gepaid: CAD044429025
 Tepaid: CAD009452657
 Gen County: Los Angeles
 Tsd County: San Mateo
 Tons: 1.1467
 Category: Hydrocarbon solvents (benzene, hexane, Stoddard, etc.)
 Disposal Method: Recycler
 Contact: LITTON GUIDANCE & CONTROL SYST
 Telephone: (000) 000-0000
 Mailing Address: 19601 NORDHOFF ST
 NORTHRIDGE, CA 91324 - 2422

County Los Angeles

The CA HAZNET database contains 125 additional records for this site.
 Please contact your EDR Account Executive for more information.

MAP FINDINGS

Map ID
 Direction
 Distance
 Distance (ft.)Site

EDR ID Number

Database(s) EPA ID Number

**14 LITTON GUIDANCE AND CONTROL SYSTEMS
 19601 NORDHOFF STREET
 NORTHRIDGE, CA 91324**

**FINDS 1000201833
 RCRIS-LQG CAD044429025**

RCRIS:

Owner: LITTON SYSTEMS INC
 (818) 678-8839
 EPA ID: CAD044429025
 Contact: ENVIRONMENTAL MANAGER

Classification: Large Quantity Generator
 Used Oil Recyc: No
 TSDF Activities: Not reported

BIENNIAL REPORTS:

Last Biennial Reporting Year: 1999

<u>Waste</u>	<u>Quantity (Lbs)</u>	<u>Waste</u>	<u>Quantity (Lbs)</u>
D001	1150.00	D002	47.00
D008	11.00	D018	296.00
D035	5.00	F002	1.00

Violation Status: No violations found

FINDS:

Other Pertinent Environmental Activity Identified at Site:
 Biennial Reporting System (BRS)
 Facility Registry System (FRS)
 Resource Conservation and Recovery Act Information system (RCRAINFO)
 Toxic Chemical Release Inventory System (TRIS)

**15 TRANSWORLD INC
 19755 NORDHOFF PLACE
 CHATSWORTH, CA 91311**

**HAZNET S103639278
 N/A**

HAZNET:

Gepaid: CAL000125451
 Tepaid: CAD981402522
 Gen County: Los Angeles
 Tsd County: Kern
 Tons: .0625
 Category: Photochemicals/photoprocessing waste
 Disposal Method: Recycler
 Contact: TRANS WORLD INC
 Telephone: (818) 886-6203
 Mailing Address: 19755 NORDHOFF PL
 CHATSWORTH, CA 91311 - 6606

County Los Angeles

Gepaid: CAL000125451
 Tepaid: CAD981402522
 Gen County: Los Angeles
 Tsd County: Kern
 Tons: .0625
 Category: Photochemicals/photoprocessing waste
 Disposal Method: Recycler
 Contact: TRANS WORLD INC
 Telephone: (818) 886-6203
 Mailing Address: 19755 NORDHOFF PL
 CHATSWORTH, CA 91311 - 6606

County Los Angeles

MAP FINDINGS

Map ID	Direction	Distance	Distance (ft.)	Site	Database(s)	EPA ID Number	EDR ID Number
16				DOC MILGROMS CLEANERS 19524 NORDHOFF ST #4 NORTHRIDGE, CA 91324	CLEANERS	S105265682 N/A	
CA Cleaners: Create Date: 06/17/1988 Inactive Date: 01/01/1995 EPA Id: CAD982340200 County: Los Angeles							
16				DOC MILGROM'S CLEANERS 19524 NORDHOFF ST #4 NORTHRIDGE, CA 91324	CLEANERS	S105265706 N/A	
CA Cleaners: Create Date: 11/14/1989 Inactive Date: 01/01/1995 EPA Id: CAL000001326 County: Los Angeles							
16				MALIBU GRAND PRIX #4 19550 NORDHOFF ST NORTHRIDGE, CA 91324	HIST UST	U001567374 N/A	
UST HIST: Facility ID: 50773 Tank Num: 1 Tank Capacity: 6000 Tank Used for: PRODUCT Type of Fuel: REGULAR Leak Detection: Stock Inventor Contact Name: TOM WILKE Total Tanks: 1 Facility Type: 2 Container Num: 00477 Year Installed: 1977 Tank Construction: 91 gauge Telephone: (818) 886-3262 Region: STATE Other Type: SCALE DOWN RACE CARS							
16				NORTHRIDGE MGPC 19550 NORDHOFF ST NORTHRIDGE, CA 91324	CA FID UST	S101582868 N/A	
FID: Facility ID: 19001687 Reg By: Active Underground Storage Tank Location Cortese Code: Not reported Status: Active Mail To: Not reported 19550 NORDHOFF ST NORTHRIDGE, CA 91324 Regulate ID: Not reported SIC Code: Not reported Facility Tel: (818) 886-3262 Contact: Not reported DUNs No: Not reported Creation: 10/22/93 EPA ID: Not reported Comments: Not reported Contact Tel: Not reported NPDES No: Not reported Modified: 00/00/00							
16				NORTHRIDGE TOYOTA NORDHOFF ST NORTHRIDGE, CA 91324	RCRIS-SQG FINDS	1001115473 CAR000014084	

MAP FINDINGS

Map ID		EDR ID Number
Direction		
Distance		
Distance (ft.)	Site	Database(s) EPA ID Number

NORTHRIDGE TOYOTA (Continued)

1001115473

RCRIS:

Owner: FREDERICK E HITCHCOCK JR
(626) 839-8401
EPA ID: CAR000014084
Contact: ENVIRONMENTAL MANAGER
Classification: Small Quantity Generator
Used Oil Recyc: No
TSDF Activities: Not reported
Violation Status: No violations found

FINDS:

Other Pertinent Environmental Activity Identified at Site:
Facility Registry System (FRS)
Resource Conservation and Recovery Act Information system (RCRAINFO)

16

**MALIBU GRAND PRIX
19550 NORDHOFF ST
NORTHRIDGE, CA 91324**

**LUST S105035516
N/A**

State LUST:

Cross Street: SHIRLEY	
Qty Leaked: Not reported	
Case Number: 913240516	
Reg Board: Los Angeles Region	
Chemical: Gasoline	
Lead Agency: Regional Board	
Local Agency: 19050	
Case Type: Other ground water affected	
Status: Signed off, remedial action completed or deemed unnecessary	
County: Los Angeles	
Abate Method: Remove Free Product - remove floating product from water table, Pump and Treat Ground Water - generally employed to remove dissolved contaminants	
Review Date: Not reported	Confirm Leak: Not reported
Workplan: Not reported	Prelim Assess: Not reported
Pollution Char: Not reported	Remed Plan: Not reported
Remed Action: Not reported	Monitoring: Not reported
Close Date: 10/28/1993	
Release Date: 5/2/1988	
Cleanup Fund Id: Not reported	
Discover Date: Not reported	
Enforcement Dt: Not reported	
Enf Type: Not reported	
Enter Date: 6/3/1988	
Funding: Not reported	
Staff Initials: UNK	
How Discovered: Not reported	
How Stopped: Not reported	
Interim: Yes	
Leak Cause: Not reported	
Leak Source: Not reported	
MTBE Date: Not reported	
Max MTBE GW: Not reported	
MTBE Tested: Site NOT Tested for MTBE. Includes Unknown and Not Analyzed.	
Priority: Not reported	
Local Case #: Not reported	

MAP FINDINGS

Map ID
 Direction
 Distance
 Distance (ft.)Site

EDR ID Number
 EPA ID Number

Database(s)

MALIBU GRAND PRIX (Continued)

S105035516

Beneficial: Not reported
 Staff : JH
 GW Qualifies : Not reported
 Max MTBE Soil : Not reported
 Soil Qualifies : Not reported
 Hydr Basin #: Not reported
 Operator : DAVID E. FULTON
 Oversight Prgm: RB Lead Underground Storage Tank
 Oversight Prgm : UST
 Review Date : 3/27/1992
 Stop Date : Not reported
 Work Suspended :Not reported
 Responsible Party:BLANK RP
 RP Address: 7301 TOPANGA CANYON BLVD., STE#202, CANOGA PARK, CA 90303
 Global Id: T0603702161
 Org Name: Not reported
 Contact Person: Not reported
 MTBE Conc: 0
 Mtbe Fuel: 1
 Water System Name: LOS ANGELES DEPARTMENT OF WATER AND POWER
 Well Name: RESEDA WELL 08 - INACTIVE
 Distance To Lust: 4308.7594100311035251570946209
 Waste Discharge Global ID: W0603710067
 Waste Disch Assigned Name: 02N/16W-27F02 S

LUST Region 4:

Report Date: 5/2/1988
 Lead Agency: Regional Board
 Local Agency: 19050
 Case Number: 913240516
 Substance: Gasoline
 Case Type: Groundwater
 Status: Signed off, remedial action completed or deemed unnecessary
 Region: 4
 Staff: Not reported

16

**NORTHRIDGE MGPC INC
 19550 NORDHOFF STREET
 NORTHRIDGE, CA 91324**

**HAZNET S100940864
 N/A**

HAZNET:

Gepaid: CAL000028267
 Tepaid: CAD028409019
 Gen County: Los Angeles
 Tsd County: Los Angeles
 Tons: .4170
 Category: Unspecified aqueous solution
 Disposal Method: Treatment, Tank
 Contact: Not reported
 Telephone: (000) 000-0000
 Mailing Address: 19550 NORDHOFF STREET
 NORTHRIDGE, CA 91324
 County: Los Angeles

MAP FINDINGS

Map ID
 Direction
 Distance
 Distance (ft.)Site

EDR ID Number
 EPA ID Number

Database(s)

NORTHRIDGE MGPC INC (Continued)

S100940864

Gepaid: CAL000028267
 Tepaid: CAD000088252
 Gen County: Los Angeles
 Tsd County: Los Angeles
 Tons: .2293
 Category: Liquids with halogenated organic compounds > 1000 mg/l
 Disposal Method: Transfer Station
 Contact: Not reported
 Telephone: (000) 000-0000
 Mailing Address: 19550 NORDHOFF STREET
 NORTHRIDGE, CA 91324
 County Los Angeles

Gepaid: CAL000028267
 Tepaid: WAD009477175
 Gen County: Los Angeles
 Tsd County: 99
 Tons: 6.6120
 Category: Other organic solids
 Disposal Method: Recycler
 Contact: Not reported
 Telephone: (000) 000-0000
 Mailing Address: 19550 NORDHOFF STREET
 NORTHRIDGE, CA 91324
 County Los Angeles

Gepaid: CAL000028267
 Tepaid: WQD009477175
 Gen County: Los Angeles
 Tsd County: 0
 Tons: .6250
 Category: Other organic solids
 Disposal Method: Not reported
 Contact: Not reported
 Telephone: (000) 000-0000
 Mailing Address: 19550 NORDHOFF STREET
 NORTHRIDGE, CA 91324
 County Los Angeles

Gepaid: CAL000028267
 Tepaid: WAD009477175
 Gen County: Los Angeles
 Tsd County: 99
 Tons: .6250
 Category: Other organic solids
 Disposal Method: Recycler
 Contact: Not reported
 Telephone: (000) 000-0000
 Mailing Address: 19550 NORDHOFF STREET
 NORTHRIDGE, CA 91324
 County Los Angeles

16

**WEST VALLEY TOYOTA INC
 19550 NORDHOFF ST
 NORTHRIDGE, CA 91324**

**HAZNET S103995457
 Cortese N/A**

MAP FINDINGS

Map ID
 Direction
 Distance
 Distance (ft.)Site

EDR ID Number

Database(s) EPA ID Number

WEST VALLEY TOYOTA INC (Continued)

S103995457

HAZNET:

Gepaid: CAR000014084
 Tepaid: CAD093459485
 Gen County: Los Angeles
 Tsd County: Fresno
 Tons: .2334
 Category: Unspecified solvent mixture Waste
 Disposal Method: Transfer Station
 Contact: NORTHRIDGE TOYOTA
 Telephone: (818) 734-5600
 Mailing Address: PO BOX 280280
 NORTHRIDGE, CA 91328 - 0280
 County Los Angeles

Gepaid: CAR000014084
 Tepaid: CAT080013352
 Gen County: Los Angeles
 Tsd County: Los Angeles
 Tons: 11.4963
 Category: Aqueous solution with 10% or more total organic residues
 Disposal Method: Recycler
 Contact: NORTHRIDGE TOYOTA
 Telephone: (818) 734-5600
 Mailing Address: PO BOX 280280
 NORTHRIDGE, CA 91328 - 0280
 County Los Angeles

Gepaid: CAR000014084
 Tepaid: CAT080013352
 Gen County: Los Angeles
 Tsd County: Los Angeles
 Tons: 1.5429
 Category: Aqueous solution with 10% or more total organic residues
 Disposal Method: Recycler
 Contact: NORTHRIDGE TOYOTA
 Telephone: (818) 734-5600
 Mailing Address: PO BOX 280280
 NORTHRIDGE, CA 91328 - 0280
 County Los Angeles

Gepaid: CAR000014084
 Tepaid: CAT080013352
 Gen County: Los Angeles
 Tsd County: Los Angeles
 Tons: 2.2935
 Category: Aqueous solution with 10% or more total organic residues
 Disposal Method: Recycler
 Contact: NORTHRIDGE TOYOTA
 Telephone: (818) 734-5600
 Mailing Address: PO BOX 280280
 NORTHRIDGE, CA 91328 - 0280
 County Los Angeles

MAP FINDINGS

Map ID
 Direction
 Distance
 Distance (ft.)Site

EDR ID Number
 EPA ID Number

Database(s)

WEST VALLEY TOYOTA INC (Continued)

S103995457

Gepaid: CAR000014084
 Tepaid: CAT080013352
 Gen County: Los Angeles
 Tsd County: Los Angeles
 Tons: 6.9013
 Category: Aqueous solution with 10% or more total organic residues
 Disposal Method: Recycler
 Contact: NORTHRIDGE TOYOTA
 Telephone: (818) 734-5600
 Mailing Address: PO BOX 280280
 NORTHRIDGE, CA 91328 - 0280
 County: Los Angeles

The CA HAZNET database contains 9 additional records for this site.
 Please contact your EDR Account Executive for more information.

CORTESE:
 Reg Id: 913240516
 Region: CORTESE
 Reg By: Leaking Underground Storage Tanks

17

**TELEDYNE ELECTRONIC TECHNOLOGIES
 8920 QUARTZ AVE
 NORTHRIDGE, CA 91324**

**HAZNET S104574858
 N/A**

HAZNET:
 Gepaid: CAD982506495
 Tepaid: CAD008364432
 Gen County: Los Angeles
 Tsd County: Los Angeles
 Tons: 0.1876
 Category: Liquids with halogenated organic compounds > 1000 mg/l
 Disposal Method: Recycler
 Contact: TELEDYNE INDUSTRIES INC
 Telephone: (310) 551-4306
 Mailing Address: 8920 QUARTZ AVE
 NORTHRIDGE, CA 91324 - 3339
 County: Los Angeles

Gepaid: CAD982506495
 Tepaid: CAD050806850
 Gen County: Los Angeles
 Tsd County: Los Angeles
 Tons: 0.09
 Category: Laboratory waste chemicals
 Disposal Method: Transfer Station
 Contact: TELEDYNE INDUSTRIES INC
 Telephone: (310) 551-4306
 Mailing Address: 8920 QUARTZ AVE
 NORTHRIDGE, CA 91324 - 3339
 County: Los Angeles

MAP FINDINGS

Map ID
 Direction
 Distance
 Distance (ft.)Site

EDR ID Number
 EPA ID Number

Database(s)

TELEDYNE ELECTRONIC TECHNOLOGIES (Continued)

S104574858

Gepaid: CAD982506495
 Tepaid: AZD049318009
 Gen County: Los Angeles
 Tsd County: 99
 Tons: .0700
 Category: Laboratory waste chemicals
 Disposal Method: Transfer Station
 Contact: TELEDYNE INDUSTRIES INC
 Telephone: (310) 551-4306
 Mailing Address: 8920 QUARTZ AVE
 NORTHRIDGE, CA 91324 - 3339
 County Los Angeles

Gepaid: CAD982506495
 Tepaid: CAD008364432
 Gen County: Los Angeles
 Tsd County: Los Angeles
 Tons: .4503
 Category: Halogenated solvents (chloroform, methyl chloride, perchloroethylene, etc.)
 Disposal Method: Recycler
 Contact: TELEDYNE INDUSTRIES INC
 Telephone: (310) 551-4306
 Mailing Address: 8920 QUARTZ AVE
 NORTHRIDGE, CA 91324 - 3339
 County Los Angeles

Gepaid: CAD982506495
 Tepaid: CAD008364432
 Gen County: Los Angeles
 Tsd County: Los Angeles
 Tons: .2085
 Category: Halogenated solvents (chloroform, methyl chloride, perchloroethylene, etc.)
 Disposal Method: Recycler
 Contact: TELEDYNE INDUSTRIES INC
 Telephone: (310) 551-4306
 Mailing Address: 8920 QUARTZ AVE
 NORTHRIDGE, CA 91324 - 3339
 County Los Angeles

The CA HAZNET database contains 7 additional records for this site.
 Please contact your EDR Account Executive for more information.

17

TELEDYNE RYAN AERONAUTICAL M S E
8920 QUARTZ AVE
NORTHRIDGE, CA 91324

RCRIS-SQG 1000201851
FINDS CAD982506495

RCRIS:
 Owner: TELEDYNE RYAN AERONAUTICAL
 (619) 291-7311
 EPA ID: CAD982506495
 Contact: LESLIE SHELLABARGER
 (818) 718-6657
 Classification: Small Quantity Generator
 Used Oil Recyc: No
 TSD Activities: Not reported

MAP FINDINGS

Map ID		EDR ID Number
Direction		
Distance		
Distance (ft.)Site	Database(s)	EPA ID Number

TELEDYNE RYAN AERONAUTICAL M S E (Continued) **1000201851**

Violation Status: No violations found

NY MANIFEST

Additional detail is available in NY MANIFEST. Please contact your EDR Account Executive for more information.

FINDS:

Other Pertinent Environmental Activity Identified at Site:

Facility Registry System (FRS)

National Emissions Trends (NET)

Resource Conservation and Recovery Act Information system (RCRAINFO)

17	DIODES INCORPORATED	RCRIS-SQG	1000188565
	8933 QUARTZ AVE	FINDS	CAD049350432
	NORTHRIDGE, CA 91324		

RCRIS:

Owner: DIODES INCORPORATED

(415) 555-1212

EPA ID: CAD049350432

Contact: ENVIRONMENTAL MANAGER

(213) 341-5664

Classification: Small Quantity Generator

Used Oil Recyc: No

TSDF Activities: Not reported

Violation Status: No violations found

FINDS:

Other Pertinent Environmental Activity Identified at Site:

Facility Registry System (FRS)

Resource Conservation and Recovery Act Information system (RCRAINFO)

17	SIEGER ENGINEERING LOS ANGELES	HAZNET	S103675291
	8933 QUARTZ AVE		N/A
	NORTHRIDGE, CA 91324		

HAZNET:

Gepaid: CAL000178370

Tepaid: CAD981696420

Gen County: Los Angeles

Tsd County: Los Angeles

Tons: .8340

Category: Waste oil and mixed oil

Disposal Method: Transfer Station

Contact: SIEGER ENGINEERING LOS ANGELES

Telephone: (000) 000-0000

Mailing Address: 8933 QUARTZ AVE

NORTHRIDGE, CA 91324 - 3340

County: Los Angeles

17	METALS TECHNOLOGY INC	CERC-NFRAP	1003878838
	8955 QUARTZ AVE		CAD981371107
	NORTHRIDGE, CA 91324		

MAP FINDINGS

Map ID _____ Direction _____ EDR ID Number _____
 Distance _____ Database(s) _____ EPA ID Number _____
 Distance (ft.)Site _____

METALS TECHNOLOGY INC (Continued)

1003878838

CERCLIS-NFRAP Classification Data:
 Site Incident Category: Not reported Federal Facility: Not a Federal Facility
 Non NPL Code: NFRAP
 Ownership Status: Unknown NPL Status: Not on the NPL
 CERCLIS-NFRAP Assessment History:
 Assessment: DISCOVERY Completed: 02/01/1986
 Assessment: PRELIMINARY ASSESSMENT Completed: 06/01/1986
 CERCLIS-NFRAP Alias Name(s):
 CINMARK CO (OWNER)

17 CANTEN CORPORATION
19761 BAHAMA ST
NORTHRIDGE, CA 91324

CA FID UST S101587795
N/A

FID:
 Facility ID: 19056007 Regulate ID: Not reported
 Reg By: Active Underground Storage Tank Location
 Cortese Code: Not reported SIC Code: Not reported
 Status: Active Facility Tel: (213) 000-0000
 Mail To: Not reported
 19761 BAHAMA ST
 NORTHRIDGE, CA 91324
 Contact: Not reported Contact Tel: Not reported
 DUNs No: Not reported NPDES No: Not reported
 Creation: 10/22/93 Modified: 00/00/00
 EPA ID: Not reported
 Comments: Not reported

17 DRAFT SYSTEMS INC
19791 BAHAMA ST
NORTHRIDGE, CA 91324

FINDS 1000230920
RCRIS-LQG 91324MCRMT19
TRIS

RCRIS:
 Owner: NOT REQUIRED
 (415) 555-1212
 EPA ID: CAD057328551
 Contact: ENVIRONMENTAL MANAGER
 (213) 882-8012
 Classification: Large Quantity Generator
 Used Oil Recyc: No
 TSDF Activities: Not reported

BIENNIAL REPORTS:
 Last Biennial Reporting Year: 1999

<u>Waste</u>	<u>Quantity (Lbs)</u>	<u>Waste</u>	<u>Quantity (Lbs)</u>
D002	192735.61	D007	527828.61
F006	335093.00		

MAP FINDINGS

Map ID		EDR ID Number
Direction		
Distance		
Distance (ft.)Site	Database(s)	EPA ID Number

DRAFT SYSTEMS INC (Continued)

1000230920

Violation Status: No violations found

FINDS:

- Other Pertinent Environmental Activity Identified at Site:
- Biennial Reporting System (BRS)
 - Facility Registry System (FRS)
 - Resource Conservation and Recovery Act Information system (RCRAINFO)
 - Toxic Chemical Release Inventory System (TRIS)

17

**MICRO MATIC USA, INC.
19791 BAHAMA ST
NORTHRIDGE, CA 91324**

**HAZNET 1002847352
CA SLIC N/A**

HAZNET:

Gepaid: CAD057328551
 Tepaid: AZD980735500
 Gen County: Los Angeles
 Tsd County: 99
 Tons: 112.3580
 Category: Metal sludge - Alkaline solution (pH <UN-> 12.5) with metals (antimony, arsenic, barium, beryllium, cadmium, chromium, cobalt, copper, lead, mercury, molybdenum, nickel, selenium, silver, thallium, vanadium, and zinc)

Disposal Method: Recycler
 Contact: NONE GIVEN
 Telephone: (000) 000-0000
 Mailing Address: 19791 BAHAMA ST
 NORTHRIDGE, CA 91324 - 3304
 County Los Angeles

Gepaid: CAD057328551
 Tepaid: CAT080013352
 Gen County: Los Angeles
 Tsd County: Los Angeles
 Tons: 5.7337
 Category: Unspecified oil-containing waste

Disposal Method: Recycler
 Contact: NONE GIVEN
 Telephone: (000) 000-0000
 Mailing Address: 19791 BAHAMA ST
 NORTHRIDGE, CA 91324 - 3304
 County Los Angeles

Gepaid: CAD057328551
 Tepaid: CAT080013352
 Gen County: Los Angeles
 Tsd County: Los Angeles
 Tons: .0000
 Category:

Disposal Method: Recycler
 Contact: NONE GIVEN
 Telephone: (000) 000-0000
 Mailing Address: 19791 BAHAMA ST
 NORTHRIDGE, CA 91324 - 3304
 County Los Angeles

MAP FINDINGS

Map ID
 Direction
 Distance
 Distance (ft.)Site

EDR ID Number
 EPA ID Number

Database(s)

MICRO MATIC USA, INC. (Continued)

1002847352

Gepaid: CAD057328551
 Tepaid: CAT080033681
 Gen County: Los Angeles
 Tsd County: Los Angeles
 Tons: .6880
 Category: Off-specification, aged, or surplus organics
 Disposal Method: Disposal, Other
 Contact: NONE GIVEN
 Telephone: (000) 000-0000
 Mailing Address: 19791 BAHAMA ST
 NORTHRIDGE, CA 91324 - 3304
 County: Los Angeles

Gepaid: CAD057328551
 Tepaid: WAD991281767
 Gen County: Los Angeles
 Tsd County: 99
 Tons: .0550
 Category: Other organic solids
 Disposal Method: Treatment, Incineration
 Contact: NONE GIVEN
 Telephone: (000) 000-0000
 Mailing Address: 19791 BAHAMA ST
 NORTHRIDGE, CA 91324 - 3304
 County: Los Angeles

The CA HAZNET database contains 35 additional records for this site.
 Please contact your EDR Account Executive for more information.

SLIC Region 4:
 Facility Status: Remediation
 Region: 4
 SLIC: 0420
 Staff: PR
 Substance: VOCs

18

**B K P CHIROPRACTIC
 8940 CORBIN AVE
 NORTHRIDGE, CA 91324**

**HAZNET S103675302
 N/A**

HAZNET:
 Gepaid: CAL000175673
 Tepaid: CAD009452657
 Gen County: Los Angeles
 Tsd County: San Mateo
 Tons: .0834
 Category: Aqueous solution with 10% or more total organic residues
 Disposal Method: Recycler
 Contact: DR BRIAN PADVEEN
 Telephone: (000) 000-0000
 Mailing Address: 8940 CORBIN AVE
 NORTHRIDGE, CA 91324 - 3311
 County: Los Angeles

MAP FINDINGS

Map ID			EDR ID Number
Direction			
Distance			
Distance (ft.)Site		Database(s)	EPA ID Number

B K P CHIROPRACTIC (Continued)

S103675302

Gepaid: CAL000175673
 Tepaid: CAD982041980
 Gen County: Los Angeles
 Tsd County: Fresno
 Tons: .0000
 Category:
 Disposal Method: Treatment, Incineration
 Contact: DR BRIAN PADVEEN
 Telephone: (000) 000-0000
 Mailing Address: 8940 CORBIN AVE
 NORTHRIDGE, CA 91324 - 3311
 County Los Angeles

Gepaid: CAL000175673
 Tepaid: CAD982041980
 Gen County: Los Angeles
 Tsd County: Fresno
 Tons: .0325
 Category: Metal sludge - Alkaline solution (pH <UN-> 12.5) with metals (antimony, arsenic, barium, beryllium, cadmium, chromium, cobalt, copper, lead, mercury, molybdenum, nickel, selenium, silver, thallium, vanadium, and zinc)
 Disposal Method: Treatment, Incineration
 Contact: DR BRIAN PADVEEN
 Telephone: (000) 000-0000
 Mailing Address: 8940 CORBIN AVE
 NORTHRIDGE, CA 91324 - 3311
 County Los Angeles

18

**EURO CLEANERS
 8962 CORBIN AVE
 NORTHRIDGE, CA 91324**

**HAZNET S103675350
 CLEANERS N/A**

CA Cleaners:
 Create Date: 02/11/1997
 Inactive Date: 06/30/1998
 EPA Id: CAL000138819
 County : Los Angeles

HAZNET:
 Gepaid: CAL000138819
 Tepaid: CAT000613893
 Gen County: Los Angeles
 Tsd County: Los Angeles
 Tons: .1950
 Category: Liquids with halogenated organic compounds > 1000 mg/l
 Disposal Method: Transfer Station
 Contact: EURO CLEANERS
 Telephone: (000) 000-0000
 Mailing Address: 8962 CORBIN AVE
 NORTHRIDGE, CA 91324 - 3311
 County Los Angeles

MAP FINDINGS

Map ID
 Direction
 Distance
 Distance (ft.)Site

EDR ID Number
 EPA ID Number

Database(s)

EURO CLEANERS (Continued)

S103675350

Gepaid: CAL000138819
 Tepaid: CAT000613893
 Gen County: Los Angeles
 Tsd County: Los Angeles
 Tons: .0000
 Category:
 Disposal Method: Transfer Station
 Contact: EURO CLEANERS
 Telephone: (000) 000-0000
 Mailing Address: 8962 CORBIN AVE
 NORTHBRIDGE, CA 91324 - 3311
 County: Los Angeles

Gepaid: CAL000138819
 Tepaid: CAT000613976
 Gen County: Los Angeles
 Tsd County: Orange
 Tons: .0975
 Category: Liquids with halogenated organic compounds > 1000 mg/l
 Disposal Method: Not reported
 Contact: EURO CLEANERS
 Telephone: (000) 000-0000
 Mailing Address: 8962 CORBIN AVE
 NORTHBRIDGE, CA 91324 - 3311
 County: Los Angeles

Gepaid: CAL000138819
 Tepaid: CAT000613893
 Gen County: Los Angeles
 Tsd County: Los Angeles
 Tons: .0975
 Category: Liquids with halogenated organic compounds > 1000 mg/l
 Disposal Method: Transfer Station
 Contact: EURO CLEANERS
 Telephone: (000) 000-0000
 Mailing Address: 8962 CORBIN AVE
 NORTHBRIDGE, CA 91324 - 3311
 County: Los Angeles

19

**CIRTEC DIV OF INTERLINK CORP
 8944 FULLBRIGHT
 CHATSWORTH, CA 91311**

**RCRIS-SQG 1000397946
 FINDS CAD051481349
 RCRIS-TSD
 CORRACTS
 CERC-NFRAP**

CERCLIS-NFRAP Classification Data:

Site Incident Category: Not reported
 Non NPL Code: DR
 Ownership Status: Private

Federal Facility: Not a Federal Facility

NPL Status: Not on the NPL

CERCLIS-NFRAP Assessment History:

Assessment: DISCOVERY
 Assessment: PRELIMINARY ASSESSMENT

Completed: 08/24/1990

Completed: 06/05/1991

CORRACTS Data:

EPA Id: CAD051481349
 Region: 9
 State: Not reported
 Area Name: ENTIRE FACILITY
 Original Scheduled Date: Not reported

MAP FINDINGS

Map ID
 Direction
 Distance
 Distance (ft.)Site

EDR ID Number
 EPA ID Number

Database(s)

CIRTEC DIV OF INTERLINK CORP (Continued)

1000397946

New Scheduled Date: Not reported
 Actual Date: 03/29/1994
 Corrective Action: CA075LO - CA Prioritization, Facility or area was assigned a low corrective action priority

EPA Id: CAD051481349
 Region: 9
 State: Not reported
 Area Name: ENTIRE FACILITY
 Original Scheduled Date: Not reported
 New Scheduled Date: Not reported
 Actual Date: 08/18/2000
 Corrective Action: CA100DC - RFI Imposition , Focused data collection required for stabilization evaluation

EPA Id: CAD051481349
 Region: 9
 State: Not reported
 Area Name: ENTIRE FACILITY
 Original Scheduled Date: Not reported
 New Scheduled Date: Not reported
 Actual Date: 08/18/2000
 Corrective Action: CA100DC - RFI Imposition , Focused data collection required for stabilization evaluation

EPA Id: CAD051481349
 Region: 9
 State: Not reported
 Area Name: ENTIRE FACILITY
 Original Scheduled Date: Not reported
 New Scheduled Date: Not reported
 Actual Date: 03/29/1994
 Corrective Action: CA225NR - Stabilization Measures Evaluation, This facility is , not amenable to stabilization activity at the, present time for reasons other than (1) it appears to be technically, infeasible or inappropriate (NF) or (2) there is a lack of technical, information (IN). Reasons for this conclusion may be the status of, closure at the facility, the degree of risk, timing considerations, the status of corrective action work at the facility, or other, administrative considerations

RCRIS Corrective Action Summary:

Event: RFI Imposition, Focused data collection required for stabilization evaluation.
 Event Date: 08/18/2000
 Event: RFI Imposition, Focused data collection required for stabilization evaluation.
 Event Date: 08/18/2000
 Event: CA Prioritization, Facility or area was assigned a low corrective action priority.
 Event Date: 03/29/1994

MAP FINDINGS

Map ID
 Direction
 Distance
 Distance (ft.)Site

EDR ID Number

Database(s) EPA ID Number

CIRTEC DIV OF INTERLINK CORP (Continued)

1000397946

Event: Stabilization Measures Evaluation, This facility is not amenable to stabilization activity at the present time for reasons other than 1) it appears to be technically infeasible or inappropriate (NF) or 2) there is a lack of technical information (IN). Reasons for this conclusion may be the status of closure at the facility, the degree of risk, timing considerations, the status of corrective action work at the facility, or other administrative considerations.

Event Date: 03/29/1994

RCRIS:

Owner: JAMES J JANDA
 (818) 370-7914
 EPA ID: CAD051481349
 Contact: ENVIRONMENTAL MANAGER
 Rank Status: 3
 Rank Date: 08/27/1992
 Classification: TSDf
 Used Oil Recyc: No
 TSDf Activities: Not reported

Violation Status: Violations exist

Regulation Violated:	Not reported
Area of Violation:	TSD-FINANCIAL RESPONSIBILITY REQUIREMENTS
Date Violation Determined:	10/26/1988
Actual Date Achieved Compliance:	Not reported
Enforcement Action:	INITIAL 3008(A) COMPLIANCE ORDER
Enforcement Action Date:	07/20/1988
Penalty Type:	Not reported

There are 1 violation record(s) reported at this site:

<u>Evaluation</u>	<u>Area of Violation</u>	<u>Date of Compliance</u>
Financial Record Review	TSD-FINANCIAL RESPONSIBILITY REQUIREMENTS	

FINDS:

Other Pertinent Environmental Activity Identified at Site:
 Biennial Reporting System (BRS)
 Facility Registry System (FRS)
 Resource Conservation and Recovery Act Information system (RCRAINFO)
 Toxic Chemical Release Inventory System (TRIS)

20

COMMERCIAL RECOVERY
8933 WINNETKA AVENUE
CHATSWORTH, CA 91311

Cal-Sites 1000298159
N/A

CAL-SITES:

Facility ID	19360508	
Status:	NFA - NO FURTHER ACTION FOR DTSC	
Status Date:	10/25/1994	
Lead:	Not reported	
Region:	3 - BURBANK	
Branch:	SB - SOUTHERN CA. - B	
File Name:	Not reported	
Status Name:	NO FURTHER ACTION FOR DTSC	
Lead Agency:	N/A	Not reported
NPL:	Not reported	
SIC:	36 MANU - ELECTRONIC & OTHER ELECTRIC EQUIP	

MAP FINDINGS

Map ID			EDR ID Number
Direction			
Distance			
Distance (ft.)Site		Database(s)	EPA ID Number

COMMERCIAL RECOVERY (Continued)

1000298159

Facility Type:	N/A
Type Name:	Not reported
Staff Member Responsible for Site:	Not reported
Supervisor Responsible for Site:	MMONROY
Region Water Control Board:	LA - LOS ANGELES
Access:	Not reported
Cortese:	Not reported
Hazardous Ranking Score:	Not reported
Date Site Hazard Ranked:	Not reported
Groundwater Contamination:	Not reported
No. of Contamination Sources:	0
Lat/Long:	0° 0' 0.00" / 0° 0' 0.00"
Lat/long Method:	Not reported
State Assembly District Code:	Not reported
State Senate District:	Not reported

The CAL-SITES database may contain additional details for this site.
Please contact your EDR Account Executive for more information.

21	RAFIS CHEVRON SERVICE	HAZNET	S102820165
	8900 CORBIN AVENUE		N/A
	NORTHRIDGE, CA 91324		

HAZNET:

Gepaid:	CAL000115848
Tepaid:	CAT000613893
Gen County:	Los Angeles
Tsd County:	Los Angeles
Tons:	.1200
Category:	Unspecified organic liquid mixture
Disposal Method:	Transfer Station
Contact:	RAFAT A SALIB
Telephone:	(818) 993-8127
Mailing Address:	8900 CORBIN AVE
	NORTHRIDGE, CA 91324 - 3311
County	Los Angeles

21	CHEVRON STATION 90055	RCRIS-SQG	1000921651
	CORBIN AVE	FINDS	CAD983604083
	NORTHRIDGE, CA 91324	LUST	

RCRIS:

Owner:	CHEVRON USA PRODUCTS CO
	(310) 694-7452
EPA ID:	CAD983604083
Contact:	RAFAT A SALIB
	(818) 993-8127
Classification:	Small Quantity Generator
Used Oil Recyc:	No
TSDF Activities:	Not reported

MAP FINDINGS

Map ID
 Direction
 Distance
 Distance (ft.)Site

EDR ID Number
 Database(s) EPA ID Number

CHEVRON STATION 90055 (Continued)

1000921651

Violation Status: No violations found

FINDS:

Other Pertinent Environmental Activity Identified at Site:
 Facility Registry System (FRS)
 Resource Conservation and Recovery Act Information system (RCRAINFO)

State LUST:

Cross Street:	NORDOFF ST	Confirm Leak:	Not reported
Qty Leaked:	Not reported	Prelim Assess:	11/1/1993
Case Number	913240652	Remed Plan:	Not reported
Reg Board:	Los Angeles Region	Monitoring:	Not reported
Chemical:	Gasoline		
Lead Agency:	Regional Board		
Local Agency :	19050		
Case Type:	Soil only		
Status:	Signed off, remedial action completed or deemed unnecessary		
County:	Los Angeles		
Review Date:	Not reported		
Workplan:	11/1/1993		
Pollution Char:	Not reported		
Remed Action:	Not reported		
Close Date:	5/2/1997		
Release Date:	11/1/1993		
Cleanup Fund Id :	Not reported		
Discover Date :	7/19/1993		
Enforcement Dt :	Not reported		
Enf Type:	Not reported		
Enter Date :	12/10/1993		
Funding:	Not reported		
Staff Initials:	UNK		
How Discovered:	Tank Closure		
How Stopped:	Not reported		
Interim :	Not reported		
Leak Cause:	Not reported		
Leak Source:	Not reported		
MTBE Date :	1/1/1965		
Max MTBE GW :	ND		
MTBE Tested:	MTBE Detected. Site tested for MTBE & MTBE detected		
Priority:	Not reported		
Local Case # :	Not reported		
Beneficial:	Not reported		
Staff :	JH		
GW Qualifies :	Not reported		
Max MTBE Soil :	Not reported		
Soil Qualifies :	Not reported		
Hydr Basin #:	Not reported		
Operator :	Not reported		
Oversight Prgm:	RB Lead Underground Storage Tank		
Oversight Prgm :	UST		
Review Date :	6/20/1997		
Stop Date :	Not reported		
Work Suspended :	Not reported		
Responsible Party:	CHEVRON U.S.A. PRODUCTS CO.		
RP Address:	PO BOX 2833, LA HABRA, CA 90632-2933		
Global Id:	T0603702165		
Org Name:	Not reported		

MAP FINDINGS

Map ID		EDR ID Number
Direction		
Distance		
Distance (ft.)Site	Database(s)	EPA ID Number

CHEVRON STATION 90055 (Continued)

1000921651

Contact Person: Not reported
 MTBE Conc: 1
 Mtbe Fuel: 1
 Water System Name: LOS ANGELES DEPARTMENT OF WATER AND POWER
 Well Name: RESEDA WELL 08 - INACTIVE
 Distance To LUST: 4632.6979468077230899447198097
 Waste Discharge Global ID: W0603710067
 Waste Disch Assigned Name: 02N/16W-27F02 S

LUST Region 4:

Report Date: 11/1/1993
 Lead Agency: Regional Board
 Local Agency: 19050
 Case Number: 913240652
 Substance: Gasoline
 Case Type: Soil
 Status: Signed off, remedial action completed or deemed unnecessary
 Region: 4
 Staff: Not reported

21

**CHEVRON 90055
 8900 CORBIN AVE
 NORTHRIDGE, CA 91324**

**HAZNET S103955776
 N/A**

HAZNET:

Gepaid: CAL000126181
 Tepaid: CAD008302903
 Gen County: Los Angeles
 Tsd County: Los Angeles
 Tons: .1251
 Category: Hydrocarbon solvents (benzene, hexane, Stoddard, etc.)
 Disposal Method: Recycler
 Contact: CHERVON PRODUCTS CO
 Telephone: (925) 842-5931
 Mailing Address: PO BOX 6004
 SAN RAMON, CA 94583
 County: Los Angeles

21

**CORBIN CHEVRON
 8900 CORBIN AVE
 NORTHRIDGE, CA 91325**

**CA FID UST S101585965
 N/A**

FID:

Facility ID: 19034967	Regulate ID: 00061699
Reg By: Active Underground Storage Tank Location	
Cortese Code: Not reported	SIC Code: Not reported
Status: Active	Facility Tel: (818) 993-8127
Mail To: Not reported	
8900 CORBIN AVE NORTHRIDGE, CA 91325	
Contact: Not reported	Contact Tel: Not reported
DUNs No: Not reported	NPDES No: Not reported
Creation: 10/22/93	Modified: 00/00/00
EPA ID: Not reported	
Comments: Not reported	

MAP FINDINGS

Map ID			EDR ID Number
Direction			
Distance			
Distance (ft.)	Site	Database(s)	EPA ID Number

**21 CHEVRON STATION 9 0055
8900 CORBIN AVE
NORTHRIDGE, CA 91325**

**HAZNET S100858368
Cortese N/A**

HAZNET:

Gepaid:	CAD983604083
Tepaid:	CAD980883177
Gen County:	Los Angeles
Tsd County:	Kern
Tons:	.4587
Category:	Unspecified oil-containing waste
Disposal Method:	Recycler
Contact:	CHEVRON USA PRODUCTS CO
Telephone:	(310) 694-7452
Mailing Address:	8900 CORBIN AVE NORTHRIDGE, CA 91324 - 3311
County	Los Angeles
Gepaid:	CAD983604083
Tepaid:	CAD008302903
Gen County:	Los Angeles
Tsd County:	Los Angeles
Tons:	.2085
Category:	Aqueous solution with less than 10% total organic residues
Disposal Method:	Recycler
Contact:	CHEVRON USA PRODUCTS CO
Telephone:	(310) 694-7452
Mailing Address:	8900 CORBIN AVE NORTHRIDGE, CA 91324 - 3311
County	Los Angeles
Gepaid:	CAD983604083
Tepaid:	CAD982484933
Gen County:	Los Angeles
Tsd County:	7
Tons:	.3000
Category:	Empty containers less than 30 gallons
Disposal Method:	Recycler
Contact:	CHEVRON USA PRODUCTS CO
Telephone:	(310) 694-7452
Mailing Address:	8900 CORBIN AVE NORTHRIDGE, CA 91324 - 3311
County	Los Angeles
Gepaid:	CAD983604083
Tepaid:	CAD008302903
Gen County:	Los Angeles
Tsd County:	Los Angeles
Tons:	.3336
Category:	Hydrocarbon solvents (benzene, hexane, Stoddard, etc.)
Disposal Method:	Recycler
Contact:	CHEVRON USA PRODUCTS CO
Telephone:	(310) 694-7452
Mailing Address:	8900 CORBIN AVE NORTHRIDGE, CA 91324 - 3311
County	Los Angeles

MAP FINDINGS

Map ID
 Direction
 Distance
 Distance (ft.)Site

EDR ID Number
 EPA ID Number

Database(s)

CHEVRON STATION 9 0055 (Continued)

S100858368

Gepaid: CAD983604083
 Tepad: CAT000613893
 Gen County: Los Angeles
 Tsd County: Los Angeles
 Tons: .1200
 Category: Organic liquids (nonsolvents) with halogens
 Disposal Method: Transfer Station
 Contact: CHEVRON USA PRODUCTS CO
 Telephone: (310) 694-7452
 Mailing Address: 8900 CORBIN AVE
 NORTHRIDGE, CA 91324 - 3311
 County: Los Angeles

The CA HAZNET database contains 5 additional records for this site.
 Please contact your EDR Account Executive for more information.

CORTESE:

Reg Id: 913240652
 Region: CORTESE
 Reg By: Leaking Underground Storage Tanks

21

**90055
 8900 CORBIN AVE
 NORTHRIDGE, CA 91325**

**HIST UST U001567400
 N/A**

UST HIST:

Facility ID:	61699	Container Num:	1
Tank Num:	1	Year Installed:	1967
Tank Capacity:	5000	Tank Construction:	0000250 unknown
Tank Used for:	PRODUCT	Telephone:	(818) 885-9757
Type of Fuel:	Not Reported	Region:	STATE
Leak Detection:	Stock Inventor	Other Type:	Not reported
Contact Name:	SIGUIAN,ALEJANDRO		
Total Tanks:	4		
Facility Type:	1		
Facility ID:	61699	Container Num:	2
Tank Num:	2	Year Installed:	1967
Tank Capacity:	10000	Tank Construction:	0000250 unknown
Tank Used for:	PRODUCT	Telephone:	(818) 885-9757
Type of Fuel:	Not Reported	Region:	STATE
Leak Detection:	Stock Inventor	Other Type:	Not reported
Contact Name:	SIGUIAN,ALEJANDRO		
Total Tanks:	4		
Facility Type:	1		
Facility ID:	61699	Container Num:	3
Tank Num:	3	Year Installed:	1967
Tank Capacity:	10000	Tank Construction:	0000250 unknown
Tank Used for:	PRODUCT	Telephone:	(818) 885-9757
Type of Fuel:	Not Reported	Region:	STATE
Leak Detection:	Stock Inventor	Other Type:	Not reported
Contact Name:	SIGUIAN,ALEJANDRO		
Total Tanks:	4		
Facility Type:	1		
Facility ID:	61699	Container Num:	4
Tank Num:	4	Year Installed:	1967
Tank Capacity:	1000		

MAP FINDINGS

Map ID
 Direction
 Distance
 Distance (ft.)Site

EDR ID Number
 Database(s) EPA ID Number

90055 (Continued)

U001567400

Tank Used for: WASTE
 Type of Fuel: Not Reported
 Leak Detection: Stock Inventor
 Contact Name: SIGUIAN,ALEJANDRO
 Total Tanks: 4
 Facility Type: 1

Tank Construction: 0000130 unknown
 Telephone: (818) 885-9757
 Region: STATE
 Other Type: Not reported

**21 CHEVRON STATION #9-0055
 8900 CORBIN AVE
 NORTHRIDGE, CA 91324**

**UST U003780301
 N/A**

State UST:
 Facility ID: 23814
 Total Tanks: 1
 Region: STATE
 Local Agency: Los Angeles, Los Angeles County

**22 3M PHARMACEUTICALS
 19901 NORDHOFF ST
 NORTHRIDGE, CA 91324**

**FINDS 1000210791
 HAZNET 91324MRKR 19
 LUST
 Cortese
 RCRIS-LQG
 TRIS
 UST
 CA SLIC
 LOS ANGELES CO. HMS
 CA WDS
 HIST UST**

RCRIS:
 Owner: 3M CO
 (612) 778-5378
 EPA ID: CAD050807122
 Contact: JOE MENZ
 (818) 709-3168

Classification: Large Quantity Generator
 Used Oil Recyc: No
 TSD Activities: Not reported

BIENNIAL REPORTS:
 Last Biennial Reporting Year: 1999

<u>Waste</u>	<u>Quantity (Lbs)</u>	<u>Waste</u>	<u>Quantity (Lbs)</u>
D001	23890.00	D002	748.00
D003	252.00	D005	252.00
D006	252.00	D009	264.00
D011	252.00	D019	2424.00
D022	2446.00	D039	60.00
F001	135.00	F002	5963.00
F003	12053.00	F005	2811.00
P012	252.00	P030	3.00
P098	252.00	U002	252.00
U006	252.00	U007	252.00
U095	252.00	U117	252.00
U120	252.00	U123	252.00
U125	252.00	U128	252.00
U134	252.00	U159	252.00

MAP FINDINGS

Map ID			EDR ID Number
Direction			
Distance			
Distance (ft.)	Site	Database(s)	EPA ID Number

3M PHARMACEUTICALS (Continued)

1000210791

U188 252.00 U196 252.00

Violation Status: No violations found

FINDS:

Other Pertinent Environmental Activity Identified at Site:

- Biennial Reporting System (BRS)
- Facility Registry System (FRS)
- National Emissions Trends (NET)
- National Toxics Inventory (NTI)
- Permit Compliance System (PCS)
- Resource Conservation and Recovery Act Information system (RCRAINFO)
- Toxic Chemical Release Inventory System (TRIS)

State LUST:

Cross Street:	WINNETKA	
Qty Leaked:	Not reported	
Case Number	913240289	
Reg Board:	Los Angeles Region	
Chemical:	Solvents	
Lead Agency:	Regional Board	
Local Agency :	19050	
Case Type:	Other ground water affected	
Status:	Remedial action (cleanup) in progress	
County:	Los Angeles	
Abate Method:	Pump and Treat Ground Water - generally employed to remove dissolved contaminants	
Review Date:	Not reported	Confirm Leak: Not reported
Workplan:	Not reported	Prelim Assess: Not reported
Pollution Char:	Not reported	Remed Plan: Not reported
Remed Action:	Not reported	Monitoring: Not reported
Close Date:	Not reported	
Release Date:	11/18/1983	
Cleanup Fund Id :	Not reported	
Discover Date :	Not reported	
Enforcement Dt :	Not reported	
Enf Type:	Not reported	
Enter Date :	12/31/1986	
Funding:	Not reported	
Staff Initials:	UNK	
How Discovered:	Not reported	
How Stopped:	Not reported	
Interim :	Yes	
Leak Cause:	Unknown	
Leak Source:	Unknown	
MTBE Date :	Not reported	
Max MTBE GW :	Not reported	
MTBE Tested:	Not Required to be Tested.	
Priority:	3A	
Local Case # :	Not reported	
Beneficial:	Not reported	
Staff :	SLC	
GW Qualifies :	Not reported	
Max MTBE Soil :	Not reported	
Soil Qualifies :	Not reported	
Hydr Basin #:	Not reported	
Operator :	Not reported	
Oversight Prgm:	Spills, Leaks, Investigations and Cleanup UST	

MAP FINDINGS

Map ID
 Direction
 Distance
 Distance (ft.)Site

EDR ID Number

Database(s) EPA ID Number

3M PHARMACEUTICALS (Continued)

1000210791

Oversight Prgm : SLIC
 Review Date : 7/1/1998
 Stop Date : Not reported
 Work Suspended : Not reported
 Responsible Party: 3M PHARMACEUTICALS
 RP Address: Not reported
 Global Id: T0603702157
 Org Name: Not reported
 Contact Person: Not reported
 MTBE Conc: 0
 Mtbe Fuel: 0
 Water System Name: LOS ANGELES DEPARTMENT OF WATER AND POWER
 Well Name: RESEDA WELL 08 - INACTIVE
 Distance To LUST: 5963.9978476898855523147008128
 Waste Discharge Global ID: W0603710067
 Waste Disch Assigned Name: 02N/16W-27F02 S

LUST Region 4:
 Report Date: 11/18/1983
 Lead Agency: Regional Board
 Local Agency: 19050
 Case Number: 913240289
 Substance: Solvents
 Case Type: Groundwater
 Status: Remedial action (cleanup) in progress
 Region: 4
 Staff: SLC

HAZNET:
 Gepaid: CAD050807122
 Tepaid: AZD982441263
 Gen County: Los Angeles
 Tsd County: 99
 Tons: 4.2500
 Category: Organic solids with halogens
 Disposal Method: Treatment, Incineration
 Contact: 3M CO
 Telephone: (612) 778-6698
 Mailing Address: BLDG 42-2E-27
 ST PAUL, MN 55133 - 3331
 County: Los Angeles

Gepaid: CAD050807122
 Tepaid: CAD008302903
 Gen County: Los Angeles
 Tsd County: Los Angeles
 Tons: .0050
 Category: Off-specification, aged, or surplus organics
 Disposal Method: Transfer Station
 Contact: 3M CO
 Telephone: (612) 778-6698
 Mailing Address: BLDG 42-2E-27
 ST PAUL, MN 55133 - 3331
 County: Los Angeles

MAP FINDINGS

Map ID
 Direction
 Distance
 Distance (ft.)Site

EDR ID Number

Database(s) EPA ID Number

3M PHARMACEUTICALS (Continued)

1000210791

Gepaid: CAD050807122
 Tepaid: CAD008302903
 Gen County: Los Angeles
 Tsd County: Los Angeles
 Tons: .0050
 Category: Off-specification, aged, or surplus organics
 Disposal Method: Recycler
 Contact: 3M CO
 Telephone: (612) 778-6698
 Mailing Address: BLDG 42-2E-27
 ST PAUL, MN 55133 - 3331
 County: Los Angeles

Gepaid: CAD050807122
 Tepaid: CAD008302903
 Gen County: Los Angeles
 Tsd County: Los Angeles
 Tons: .3455
 Category: Laboratory waste chemicals
 Disposal Method: Transfer Station
 Contact: 3M CO
 Telephone: (612) 778-6698
 Mailing Address: BLDG 42-2E-27
 ST PAUL, MN 55133 - 3331
 County: Los Angeles

Gepaid: CAD050807122
 Tepaid: CAD008302903
 Gen County: Los Angeles
 Tsd County: Los Angeles
 Tons: .0675
 Category: Laboratory waste chemicals
 Disposal Method: Recycler
 Contact: 3M CO
 Telephone: (612) 778-6698
 Mailing Address: BLDG 42-2E-27
 ST PAUL, MN 55133 - 3331
 County: Los Angeles

The CA HAZNET database contains 231 additional records for this site.
 Please contact your EDR Account Executive for more information.

CORTESE:

Reg Id: 913240289
 Region: CORTESE
 Reg By: Leaking Underground Storage Tanks

Reg Id: 3071
 Region: CORTESE
 Reg By: Leaking Underground Storage Tanks

SLIC Region 4:

Facility Status: Remediation
 Region: 4
 SLIC: 0372
 Staff: PR
 Substance: VOCs

WDS:

MAP FINDINGS

Map ID
 Direction
 Distance
 Distance (ft.)Site

EDR ID Number
 Database(s) EPA ID Number

3M PHARMACEUTICALS (Continued)

1000210791

Facility ID: Los Angeles River 192594001
 Facility Contact: Anthony Allen
 SIC Code: Not reported
 Agency Name: 3M PHARMACEUTICALS
 Agency Address: 0
 Agency Contact: Not reported
 Design Flow: 0 Million Gal/Day
 Facility Type: Industrial - Facility that treats and/or disposes of liquid or semisolid wastes from any servicing, producing, manufacturing or processing operation of whatever nature, including mining, gravel washing, geothermal operations, air conditioning, ship building and repairing, oil production, storage and disposal operations, water pumping.
 Facility Status: Active - Any facility with a continuous or seasonal discharge that is under Waste Discharge Requirements.
 Agency Type: Private
 Waste Type: Contaminated Ground Water - Hazardous/Influent or Solid Wastes that contain toxic, corrosive, ignitable or reactive substances and must be managed according to applicable DOHS standards.
 Threat to Water: N
 Complexity: Category A - Any major NPDES facility, any non-NPDES facility (particularly those with toxic wastes) that would be a major if discharge was made to surface or ground waters, or any Class I disposal site. Includes any small-volume complex facility (particularly those with toxicwastes) with numerous discharge points, leak detection systems or ground water monitoring wells.
 Reclamation: X
 POTW: RASTON
 NPDES Number: CA0063312 The 1st 2 characters designate the state. The remaining 7 are assigned by the Regional Board
 Subregion: 4
 Frequency of Reporting to Regional Board: Monthly Submittal
 Resource Conservation and Recovery Act (RCRA) Facility: No
 Project Official's Initials: 2

HMS:

Facility Id: 015632-025506
 Facility Type: I01
 Permit Number: 000220679
 Facility Status: Permit
 Region: Los Angeles County:
 Permit Status: Permit
 Area: 2B

UST HIST:

Facility ID: 20920
 Tank Num: 1
 Tank Capacity: 10000
 Tank Used for: PRODUCT
 Type of Fuel: Not Reported
 Leak Detection:
 Contact Name: G.D. SCOTT
 Total Tanks: 13
 Facility Type: 2
 Container Num: 3
 Year Installed: 1960
 Tank Construction: Not reported
 Telephone: (213) 709-3019
 Region: STATE
 Other Type: PHARAMCEUTICALS

Facility ID: 20920
 Tank Num: 2
 Tank Capacity: 10000
 Tank Used for: PRODUCT
 Type of Fuel: Not Reported
 Leak Detection:
 Contact Name: G.D. SCOTT
 Total Tanks: 13
 Container Num: 5
 Year Installed: 1960
 Tank Construction: Not reported
 Telephone: (213) 709-3019
 Region: STATE

MAP FINDINGS

Map ID
 Direction
 Distance
 Distance (ft.)Site

EDR ID Number

Database(s) EPA ID Number

3M PHARMACEUTICALS (Continued)

1000210791

Facility Type:	2	Other Type:	PHARAMCEUTICALS
Facility ID:	20920	Container Num:	6
Tank Num:	3	Year Installed:	1960
Tank Capacity:	10000	Tank Construction:	Not reported
Tank Used for:	PRODUCT	Telephone:	(213) 709-3019
Type of Fuel:	DIESEL	Region:	STATE
Leak Detection:		Other Type:	PHARAMCEUTICALS
Contact Name:	G.D. SCOTT		
Total Tanks:	13		
Facility Type:	2		
Facility ID:	20920	Container Num:	7
Tank Num:	4	Year Installed:	1962
Tank Capacity:	10000	Tank Construction:	Not reported
Tank Used for:	WASTE	Telephone:	(213) 709-3019
Type of Fuel:	Not Reported	Region:	STATE
Leak Detection:		Other Type:	PHARAMCEUTICALS
Contact Name:	G.D. SCOTT		
Total Tanks:	13		
Facility Type:	2		
Facility ID:	20920	Container Num:	12
Tank Num:	5	Year Installed:	1976
Tank Capacity:	4000	Tank Construction:	Not reported
Tank Used for:	PRODUCT	Telephone:	(213) 709-3019
Type of Fuel:	UNLEADED	Region:	STATE
Leak Detection:		Other Type:	PHARAMCEUTICALS
Contact Name:	G.D. SCOTT		
Total Tanks:	13		
Facility Type:	2		
Facility ID:	20920	Container Num:	13
Tank Num:	6	Year Installed:	1976
Tank Capacity:	4000	Tank Construction:	Not reported
Tank Used for:	PRODUCT	Telephone:	(213) 709-3019
Type of Fuel:	Not Reported	Region:	STATE
Leak Detection:		Other Type:	PHARAMCEUTICALS
Contact Name:	G.D. SCOTT		
Total Tanks:	13		
Facility Type:	2		
Facility ID:	20920	Container Num:	1
Tank Num:	7	Year Installed:	1960
Tank Capacity:	10000	Tank Construction:	Not reported
Tank Used for:	PRODUCT	Telephone:	(213) 709-3019
Type of Fuel:	Not Reported	Region:	STATE
Leak Detection:		Other Type:	PHARAMCEUTICALS
Contact Name:	G.D. SCOTT		
Total Tanks:	13		
Facility Type:	2		
Facility ID:	20920	Container Num:	2
Tank Num:	8	Year Installed:	1960
Tank Capacity:	10000	Tank Construction:	Not reported
Tank Used for:	PRODUCT		
Type of Fuel:	Not Reported		

MAP FINDINGS

Map ID
 Direction
 Distance
 Distance (ft.)Site

EDR ID Number
 Database(s) EPA ID Number

3M PHARMACEUTICALS (Continued)

1000210791

Leak Detection:		Telephone:	(213) 709-3019
Contact Name:	G.D. SCOTT	Region:	STATE
Total Tanks:	13	Other Type:	PHARAMCEUTICALS
Facility Type:	2		
Facility ID:	20920	Container Num:	4
Tank Num:	9	Year Installed:	1960
Tank Capacity:	10000	Tank Construction:	Not reported
Tank Used for:	PRODUCT		
Type of Fuel:	Not Reported		
Leak Detection:		Telephone:	(213) 709-3019
Contact Name:	G.D. SCOTT	Region:	STATE
Total Tanks:	13	Other Type:	PHARAMCEUTICALS
Facility Type:	2		
Facility ID:	20920	Container Num:	8
Tank Num:	10	Year Installed:	1958
Tank Capacity:	10000	Tank Construction:	Not reported
Tank Used for:	PRODUCT		
Type of Fuel:	DIESEL		
Leak Detection:		Telephone:	(213) 709-3019
Contact Name:	G.D. SCOTT	Region:	STATE
Total Tanks:	13	Other Type:	PHARAMCEUTICALS
Facility Type:	2		
Facility ID:	20920	Container Num:	9
Tank Num:	11	Year Installed:	1973
Tank Capacity:	10000	Tank Construction:	Not reported
Tank Used for:	PRODUCT		
Type of Fuel:	DIESEL		
Leak Detection:		Telephone:	(213) 709-3019
Contact Name:	G.D. SCOTT	Region:	STATE
Total Tanks:	13	Other Type:	PHARAMCEUTICALS
Facility Type:	2		
Facility ID:	20920	Container Num:	10
Tank Num:	12	Year Installed:	1975
Tank Capacity:	2000	Tank Construction:	Not reported
Tank Used for:	PRODUCT		
Type of Fuel:	UNLEADED		
Leak Detection:		Telephone:	(213) 709-3019
Contact Name:	G.D. SCOTT	Region:	STATE
Total Tanks:	13	Other Type:	PHARAMCEUTICALS
Facility Type:	2		
Facility ID:	20920	Container Num:	11
Tank Num:	13	Year Installed:	1975
Tank Capacity:	3000	Tank Construction:	Not reported
Tank Used for:	PRODUCT		
Type of Fuel:	UNLEADED		
Leak Detection:		Telephone:	(213) 709-3019
Contact Name:	G.D. SCOTT	Region:	STATE
Total Tanks:	13	Other Type:	PHARAMCEUTICALS
Facility Type:	2		
State UST:			
Facility ID:	23462		
Total Tanks:	1		

MAP FINDINGS

Map ID		EDR ID Number
Direction		
Distance		
Distance (ft.)Site	Database(s)	EPA ID Number

3M PHARMACEUTICALS (Continued)

1000210791

Region: STATE
 Local Agency: Los Angeles, Los Angeles County

23

**KAHN AIR CONDITIONING
 19434 BUSINESS CENTER DR
 NORTHRIDGE, CA 91324**

**LUST S105034983
 Cortese N/A**

State LUST:

Cross Street:	TAMPA AVE	Confirm Leak:	Not reported
Qty Leaked:	Not reported	Prelim Assess:	Not reported
Case Number:	913240643	Remed Plan:	Not reported
Reg Board:	Los Angeles Region	Monitoring:	Not reported
Chemical:	Gasoline		
Lead Agency:	Regional Board		
Local Agency :	19050		
Case Type:	Other ground water affected		
Status:	Signed off, remedial action completed or deemed unnecessary		
County:	Los Angeles		
Review Date:	Not reported		
Workplan:	Not reported		
Pollution Char:	Not reported		
Remed Action:	Not reported		
Close Date:	9/27/1996		
Release Date:	12/5/1994		
Cleanup Fund Id :	Not reported		
Discover Date :	Not reported		
Enforcement Dt :	Not reported		
Enf Type:	Not reported		
Enter Date :	3/25/1995		
Funding:	Not reported		
Staff Initials:	UNK		
How Discovered:	Not reported		
How Stopped:	Not reported		
Interim :	Not reported		
Leak Cause:	Not reported		
Leak Source:	Not reported		
MTBE Date :	1/1/1965		
Max MTBE GW :	24		
MTBE Tested:	MTBE Detected. Site tested for MTBE & MTBE detected		
Priority:	Not reported		
Local Case # :	Not reported		
Beneficial:	Not reported		
Staff :	JH		
GW Qualifies :	Not reported		
Max MTBE Soil :	Not reported		
Soil Qualifies :	Not reported		
Hydr Basin #:	Not reported		
Operator :	Not reported		
Oversight Prgm:	RB Lead Underground Storage Tank		
Oversight Prgm :	UST		
Review Date :	9/26/1996		
Stop Date :	Not reported		
Work Suspended :	Not reported		
Responsible Party:	KAHN AIR CONDITIONING		
RP Address:	19434 BUISNESS CENTER DRIVE, NORTHRIDGE CA. 91324		
Global Id:	T0603702164		
Org Name:	Not reported		
Contact Person:	Not reported		
MTBE Conc:	1		

MAP FINDINGS

Map ID
 Direction
 Distance
 Distance (ft.)Site

EDR ID Number

Database(s) EPA ID Number

KAHN AIR CONDITIONING (Continued)

S105034983

Mtbe Fuel: 1
 Water System Name: LOS ANGELES DEPARTMENT OF WATER AND POWER
 Well Name: RESEDA WELL 08 - INACTIVE
 Distance To LUST: 2901.9351341966983539134061342
 Waste Discharge Global ID: W0603710067
 Waste Disch Assigned Name: 02N/16W-27F02 S

LUST Region 4:

Report Date: 12/5/1994
 Lead Agency: Regional Board
 Local Agency: 19050
 Case Number: 913240643
 Substance: Gasoline
 Case Type: Groundwater
 Status: Signed off, remedial action completed or deemed unnecessary
 Region: 4
 Staff: Not reported

CORTESE:

Reg Id: 913240643
 Region: CORTESE
 Reg By: Leaking Underground Storage Tanks

24

**PRICE CLUB
 8801 TAMPA AVE
 NORTHRIDGE, CA 91324**

**HAZNET S100942777
 LUST N/A
 Cortese
 LOS ANGELES CO. HMS**

State LUST:

Cross Street:	PARTHENIA ST	Confirm Leak:	6/9/1993
Qty Leaked:	Not reported	Prelim Assess:	Not reported
Case Number:	913240752	Remed Plan:	Not reported
Reg Board:	Los Angeles Region	Monitoring:	Not reported
Chemical:	Hydrocarbons		
Lead Agency:	Local Agency		
Local Agency :	19050		
Case Type:	Other ground water affected		
Status:	Leak being confirmed		
County:	Los Angeles		
Review Date:	6/9/1993		
Workplan:	Not reported		
Pollution Char:	Not reported		
Remed Action:	Not reported		
Close Date:	Not reported		
Release Date:	6/9/1993		
Cleanup Fund Id :	Not reported		
Discover Date :	5/9/1989		
Enforcement Dt :	Not reported		
Enf Type:	Not reported		
Enter Date :	6/30/1993		
Funding:	Not reported		
Staff Initials:	UNK		
How Discovered:	Tank Closure		
How Stopped:	Not reported		
Interim :	Not reported		
Leak Cause:	Unknown		
Leak Source:	Tank		
MTBE Date :	Not reported		
Max MTBE GW :	Not reported		
MTBE Tested:	Not Required to be Tested.		

MAP FINDINGS

Map ID
 Direction
 Distance
 Distance (ft.)Site

EDR ID Number

Database(s) EPA ID Number

PRICE CLUB (Continued)

S100942777

Priority: Not reported
 Local Case # : Not reported
 Beneficial: Not reported
 Staff : JH
 GW Qualifies : Not reported
 Max MTBE Soil : Not reported
 Soil Qualifies : Not reported
 Hydr Basin #: Not reported
 Operator : Not reported
 Oversight Prgm: Local Implementing Agency UST (includes non-LOP cases within LOP jurisdiction)
 Oversight Prgm : LIA
 Review Date : 6/1/1995
 Stop Date : Not reported
 Work Suspended :Not reported
 Responsible Party:PRICE COMPANY OF SAN DIEGO
 RP Address: 8801 TAMPA AVE., NORTHRIDGE, CA 91324
 Global Id: T0603702175
 Org Name: Not reported
 Contact Person: Not reported
 MTBE Conc: 0
 Mtbe Fuel: 0
 Water System Name: LOS ANGELES DEPARTMENT OF WATER AND POWER
 Well Name: RESEDA WELL 08 - INACTIVE
 Distance To LUST: 1967.8187212483423565562072652
 Waste Discharge Global ID: W0603710067
 Waste Disch Assigned Name: 02N/16W-27F02 S

LUST Region 4:

Report Date: 6/9/1993
 Lead Agency: Local Agency
 Local Agency: 19050
 Case Number: 913240752
 Substance: Hydrocarbons
 Case Type: Groundwater
 Status: Leak being confirmed
 Region: 4
 Staff: Not reported

HAZNET:

Gepaid: CAL000060252
 Tepaid: CAD003963592
 Gen County: Los Angeles
 Tsd County: Santa Clara
 Tons: .7000
 Category: Metal sludge - Alkaline solution (pH <UN-> 12.5) with metals (antimony, arsenic, barium, beryllium, cadmium, chromium, cobalt, copper, lead, mercury, molybdenum, nickel, selenium, silver, thallium, vanadium, and zinc)
 Disposal Method: Recycler
 Contact: THE PRICE COMPANY
 Telephone: (206) 803-8100
 Mailing Address: 10809 120TH AVE NE ATTN LICENS
 KIRKLAND, WA 98033
 County: Los Angeles

MAP FINDINGS

Map ID
 Direction
 Distance
 Distance (ft.)Site

EDR ID Number
 EPA ID Number

Database(s)

PRICE CLUB (Continued)

S100942777

Gepaid: CAL000060252
 Tepageid: CAD003963592
 Gen County: Los Angeles
 Tsd County: Santa Clara
 Tons: .1000
 Category: Metal sludge - Alkaline solution (pH <UN-> 12.5) with metals (antimony, arsenic, barium, beryllium, cadmium, chromium, cobalt, copper, lead, mercury, molybdenum, nickel, selenium, silver, thallium, vanadium, and zinc)

Disposal Method: Not reported
 Contact: THE PRICE COMPANY
 Telephone: (206) 803-8100
 Mailing Address: 10809 120TH AVE NE ATTN LICENS
 KIRKLAND, WA 98033

County Los Angeles

Gepaid: CAL000060252
 Tepageid: CAD003963592
 Gen County: Los Angeles
 Tsd County: Santa Clara
 Tons: .4950
 Category: Metal sludge - Alkaline solution (pH <UN-> 12.5) with metals (antimony, arsenic, barium, beryllium, cadmium, chromium, cobalt, copper, lead, mercury, molybdenum, nickel, selenium, silver, thallium, vanadium, and zinc)

Disposal Method: Recycler
 Contact: THE PRICE COMPANY
 Telephone: (206) 803-8100
 Mailing Address: 10809 120TH AVE NE ATTN LICENS
 KIRKLAND, WA 98033

County Los Angeles

Gepaid: CAL000060252
 Tepageid: CAD003963592
 Gen County: Los Angeles
 Tsd County: Santa Clara
 Tons: 0.01
 Category: Other inorganic solid waste

Disposal Method: Recycler
 Contact: THE PRICE COMPANY
 Telephone: (206) 803-8100
 Mailing Address: 10809 120TH AVE NE ATTN LICENS
 KIRKLAND, WA 98033

County Los Angeles

CORTESE:

Reg Id: 913240752
 Region: CORTESE
 Reg By: Leaking Underground Storage Tanks

HMS:

Facility Id:	001209-I01269	Permit Status:	Closed
Facility Type:	I01	Area:	1E
Permit Number:	000009974		
Facility Status:	Closed		
Region:	Los Angeles County:		

Facility Id: 013330-013666
 Facility Type: Not reported

MAP FINDINGS

Map ID
 Direction
 Distance
 Distance (ft.)Site

EDR ID Number
 EPA ID Number

Database(s)

PRICE CLUB (Continued)

S100942777

Permit Number: Not reported Permit Status: Not reported
 Facility Status: Removed Area: 3I
 Region: Los Angeles County:

24

**PRICE CLUB NORTHRIDGE
 8810 TAMPA AVE
 NORTHRIDGE, CA 91324**

**HAZNET S103675023
 Cortese N/A**

HAZNET:

Gepaid: CAP400478554
 Tepaid: CAT080011059
 Gen County: 0
 Tsd County: Los Angeles
 Tons: .9000
 Category: Unspecified oil-containing waste
 Disposal Method: Disposal, Other
 Contact: Not reported
 Telephone: (000) 000-0000
 Mailing Address: 00000
 County: 0

Gepaid: CAP400478554
 Tepaid: CAT080011059
 Gen County: 0
 Tsd County: Los Angeles
 Tons: 1.1259
 Category: Waste oil and mixed oil
 Disposal Method: Recycler
 Contact: Not reported
 Telephone: (000) 000-0000
 Mailing Address: 00000
 County: 0

Gepaid: CAP400478554
 Tepaid: CAT080011059
 Gen County: 0
 Tsd County: Los Angeles
 Tons: 1.3500
 Category: Unspecified oil-containing waste
 Disposal Method: Recycler
 Contact: Not reported
 Telephone: (000) 000-0000
 Mailing Address: 00000
 County: 0

CORTESE:

Reg Id: 913240425
 Region: CORTESE
 Reg By: Leaking Underground Storage Tanks

24

**PRICE CLUB SITE
 8810 TAMPA AVE
 NORTHRIDGE, CA 91324**

**LUST S101297645
 N/A**

State LUST:

Cross Street: PARTHENIA ST
 Qty Leaked: Not reported
 Case Number: 913240425
 Reg Board: Los Angeles Region
 Chemical: Gasoline

MAP FINDINGS

Map ID
 Direction
 Distance
 Distance (ft.)Site

EDR ID Number
 EPA ID Number

Database(s)

PRICE CLUB SITE (Continued)

S101297645

Lead Agency: Regional Board
 Local Agency : 19050
 Case Type: Other ground water affected
 Status: Signed off, remedial action completed or deemed unnecessary
 County: Los Angeles
 Abate Method: Enhanced Biodegradation - use of any available technology to promote bacterial decomposition of contaminants

Review Date: Not reported	Confirm Leak: Not reported
Workplan: Not reported	Prelim Assess: Not reported
Pollution Char: Not reported	Remed Plan: Not reported
Remed Action: 9/25/1995	Monitoring: 9/25/1995

Close Date: 7/30/1996
 Release Date: 6/9/1993
 Cleanup Fund Id : Not reported
 Discover Date : 2/9/1989
 Enforcement Dt : Not reported
 Enf Type: Not reported
 Enter Date : 6/30/1993
 Funding: Not reported
 Staff Initials: UNK
 How Discovered: Tank Closure
 How Stopped: Not reported
 Interim : Yes
 Leak Cause: Unknown
 Leak Source: Tank
 MTBE Date : Not reported
 Max MTBE GW : Not reported
 MTBE Tested: Site NOT Tested for MTBE.Includes Unknown and Not Analyzed.
 Priority: Not reported
 Local Case # : Not reported
 Beneficial: Not reported
 Staff : JH
 GW Qualifies : Not reported
 Max MTBE Soil : Not reported
 Soil Qualifies : Not reported
 Hydr Basin #: Not reported
 Operator : Not reported
 Oversight Prgm: RB Lead Underground Storage Tank
 Oversight Prgm : UST
 Review Date : 8/20/1996
 Stop Date : Not reported
 Work Suspended :Not reported
 Responsible Party:PRICE ENTERPRISES, INC.
 RP Address: 4649 MORENO BLVD, SAN DIEGO CA 92117 D
 Global Id: T0603702160
 Org Name: Not reported
 Contact Person: Not reported
 MTBE Conc: 0
 Mtbe Fuel: 1
 Water System Name: LOS ANGELES DEPARTMENT OF WATER AND POWER
 Well Name: RESEDA WELL 08 - INACTIVE
 Distance To Lust: 1905.8338907994762270091926973
 Waste Discharge Global ID: W0603710067
 Waste Disch Assigned Name: 02N/16W-27F02 S

LUST Region 4:
 Report Date: 6/9/1993
 Lead Agency: Regional Board

MAP FINDINGS

Map ID		EDR ID Number
Direction		
Distance		
Distance (ft.)Site	Database(s)	EPA ID Number

PRICE CLUB SITE (Continued)

S101297645

Local Agency: 19050
Case Number: 913240425
Substance: Gasoline
Case Type: Groundwater
Status: Signed off, remedial action completed or deemed unnecessary
Region: 4
Staff: Not reported

25

**WEST VALLEY REPAIR YARD
8840 VANALDEN AVE
NORTHRIDGE, CA 91325**

**LUST S101585484
Cortese N/A
CA FID UST**

State LUST:

Cross Street: PARTHENICE	Confirm Leak: Not reported
Qty Leaked: Not reported	Prelim Assess: Not reported
Case Number: 913250334	Remed Plan: Not reported
Reg Board: Los Angeles Region	Monitoring: Not reported
Chemical: Diesel	
Lead Agency: Local Agency	
Local Agency : 19050	
Case Type: Soil only	
Status: Signed off, remedial action completed or deemed unnecessary	
County: Los Angeles	
Review Date: Not reported	
Workplan: Not reported	
Pollution Char: Not reported	
Remed Action: Not reported	
Close Date: 1/8/1997	
Release Date: 2/23/1994	
Cleanup Fund Id : Not reported	
Discover Date : 2/18/1994	
Enforcement Dt : Not reported	
Enf Type: Not reported	
Enter Date : 3/28/1994	
Funding: Not reported	
Staff Initials: UNK	
How Discovered: Tank Test	
How Stopped: Remove Contents	
Interim : Not reported	
Leak Cause: Structure Failure	
Leak Source: Tank	
MTBE Date : Not reported	
Max MTBE GW : Not reported	
MTBE Tested: Not Required to be Tested.	
Priority: Not reported	
Local Case # : Not reported	
Beneficial: Not reported	
Staff : JH	
GW Qualifies : Not reported	
Max MTBE Soil : Not reported	
Soil Qualifies : Not reported	
Hydr Basin #: Not reported	
Operator : OLD CASENO WAS 121594-28	
Oversight Prgm: Local Implementing Agency UST (includes non-LOP cases within LOP jurisdiction)	
Oversight Prgm : LIA	
Review Date : 1/8/1997	
Stop Date : 2/22/1994	
Work Suspended :Not reported	

MAP FINDINGS

Map ID
 Direction
 Distance
 Distance (ft.)Site

EDR ID Number
 EPA ID Number

Database(s)

WEST VALLEY REPAIR YARD (Continued)

S101585484

Responsible Party: RANDALL C. BACON
 RP Address: 555 RAMIREZ ST. LOS ANGELES CA. 90012
 Global Id: T0603702186
 Org Name: Not reported
 Contact Person: Not reported
 MTBE Conc: 0
 Mtb Fuel: 0
 Water System Name: LOS ANGELES DEPARTMENT OF WATER AND POWER
 Well Name: RESEDA WELL 08 - INACTIVE
 Distance To Lust: 750.56364523378858653964401318
 Waste Discharge Global ID: W0603710067
 Waste Disch Assigned Name: 02N/16W-27F02 S

LUST Region 4:

Report Date: 2/23/1994
 Lead Agency: Local Agency
 Local Agency: 19050
 Case Number: 913250334
 Substance: Diesel
 Case Type: Soil
 Status: Signed off, remedial action completed or deemed unnecessary
 Region: 4
 Staff: Not reported

CORTESE:

Reg Id: 913250334
 Region: CORTESE
 Reg By: Leaking Underground Storage Tanks

FID:

Facility ID:	19024276	Regulate ID:	00047124
Reg By:	Active Underground Storage Tank Location		
Cortese Code:	Not reported	SIC Code:	Not reported
Status:	Active	Facility Tel:	(213) 485-5846
Mail To:	Not reported		
	200 N MAIN STREET-ROOM		
	NORTHRIDGE, CA 91325		
Contact:	Not reported	Contact Tel:	Not reported
DUNs No:	Not reported	NPDES No:	Not reported
Creation:	10/22/93	Modified:	00/00/00
EPA ID:	Not reported		
Comments:	Not reported		

26

**PACIFIC BELL
 8707 SHIRLEY AVE
 NORTHRIDGE, CA 91324**

**FINDS 1000250315
 HAZNET CAT080022544
 LUST
 Cortese
 RCRIS-LQG
 UST
 CA FID UST
 HIST UST**

MAP FINDINGS

Map ID
 Direction
 Distance
 Distance (ft.)Site

EDR ID Number
 EPA ID Number

Database(s)

PACIFIC BELL (Continued)

1000250315

RCRIS:

Owner: NOT REQUIRED
 (415) 555-1212
 EPA ID: CAT080022544
 Contact: ENVIRONMENTAL MANAGER
 (213) 578-2960

Classification: Large Quantity Generator
 Used Oil Recyc: No
 TSDF Activities: Not reported
 Violation Status: No violations found

FINDS:

Other Pertinent Environmental Activity Identified at Site:
 Facility Registry System (FRS)
 Resource Conservation and Recovery Act Information system (RCRAINFO)

State LUST:

Cross Street:	PARTHENIA STREET	
Qty Leaked:	Not reported	
Case Number	913240716	
Reg Board:	Los Angeles Region	
Chemical:	Diesel	
Lead Agency:	Regional Board	
Local Agency :	19050	
Case Type:	Other ground water affected	
Status:	Signed off, remedial action completed or deemed unnecessary	
County:	Los Angeles	
Review Date:	Not reported	Confirm Leak: Not reported
Workplan:	7/26/1989	Prelim Assess: 7/26/1989
Pollution Char:	Not reported	Remed Plan: Not reported
Remed Action:	10/30/1996	Monitoring: 10/30/1996
Close Date:	2/5/1997	
Release Date:	9/20/1989	
Cleanup Fund Id :	Not reported	
Discover Date :	Not reported	
Enforcement Dt :	Not reported	
Enf Type:	Not reported	
Enter Date :	10/13/1989	
Funding:	Not reported	
Staff Initials:	UNK	
How Discovered:	Not reported	
How Stopped:	Not reported	
Interim :	Not reported	
Leak Cause:	Unknown	
Leak Source:	Tank	
MTBE Date :	Not reported	
Max MTBE GW :	Not reported	
MTBE Tested:	Not Required to be Tested.	
Priority:	Not reported	
Local Case # :	Not reported	
Beneficial:	Not reported	
Staff :	JH	
GW Qualifies :	Not reported	
Max MTBE Soil :	Not reported	
Soil Qualifies :	Not reported	

MAP FINDINGS

Map ID
 Direction
 Distance
 Distance (ft.)Site

EDR ID Number

Database(s) EPA ID Number

PACIFIC BELL (Continued)

1000250315

Hydr Basin #: Not reported
 Operator: OLD CASE #101389-05
 Oversight Prgm: RB Lead Underground Storage Tank
 Oversight Prgm: UST
 Review Date: 1/24/1997
 Stop Date: Not reported
 Work Suspended: Not reported
 Responsible Party: PACIFIC BELL
 RP Address: 100 N STONEMAN AVE, RM 120, ALHAMBRA CA 91801
 Global Id: T0603702171
 Org Name: Not reported
 Contact Person: Not reported
 MTBE Conc: 0
 Mtbe Fuel: 0
 Water System Name: LOS ANGELES DEPARTMENT OF WATER AND POWER
 Well Name: RESEDA WELL 08 - INACTIVE
 Distance To LUST: 3252.4394192286506397391244021
 Waste Discharge Global ID: W0603710067
 Waste Disch Assigned Name: 02N/16W-27F02 S

LUST Region 4:

Report Date: 9/20/1989
 Lead Agency: Regional Board
 Local Agency: 19050
 Case Number: 913240716
 Substance: Diesel
 Case Type: Groundwater
 Status: Signed off, remedial action completed or deemed unnecessary
 Region: 4
 Staff: Not reported

HAZNET:

Gepaid: CAT080022544
 Tepaid: CAD067786749
 Gen County: Los Angeles
 Tsd County: Los Angeles
 Tons: .4214
 Category: Asbestos-containing waste
 Disposal Method: Not reported
 Contact: PACIFIC BELL
 Telephone: (925) 823-6161
 Mailing Address: RM 3E000
 SAN RAMON, CA 94583 - 0995
 County: Los Angeles

Gepaid: CAT080022544
 Tepaid: CAL000027741
 Gen County: Los Angeles
 Tsd County: 5
 Tons: .8428
 Category: Asbestos-containing waste
 Disposal Method: Disposal, Land Fill
 Contact: PACIFIC BELL
 Telephone: (925) 823-6161
 Mailing Address: RM 3E000
 SAN RAMON, CA 94583 - 0995
 County: Los Angeles

MAP FINDINGS

Map ID
Direction
Distance
Distance (ft.)Site

EDR ID Number

Database(s) EPA ID Number

PACIFIC BELL (Continued)

1000250315

Gepaid: CAT080022544
Tepaid: CAD009007626
Gen County: Los Angeles
Tsd County: Los Angeles
Tons: 1.6856
Category: Asbestos-containing waste
Disposal Method: Disposal, Land Fill
Contact: PACIFIC BELL
Telephone: (925) 823-6161
Mailing Address: RM 3E000
SAN RAMON, CA 94583 - 0995
County: Los Angeles

Gepaid: CAT080022544
Tepaid: CAT080013352
Gen County: Los Angeles
Tsd County: Los Angeles
Tons: 1.2510
Category: Oil/water separation sludge
Disposal Method: Recycler
Contact: PACIFIC BELL
Telephone: (925) 823-6161
Mailing Address: RM 3E000
SAN RAMON, CA 94583 - 0995
County: Los Angeles

Gepaid: CAT080022544
Tepaid: CAD028409019
Gen County: Los Angeles
Tsd County: Los Angeles
Tons: .0500
Category: Off-specification, aged, or surplus organics
Disposal Method: Transfer Station
Contact: PACIFIC BELL
Telephone: (925) 823-6161
Mailing Address: RM 3E000
SAN RAMON, CA 94583 - 0995
County: Los Angeles

The CA HAZNET database contains 9 additional records for this site.
Please contact your EDR Account Executive for more information.

CORTESE:

Reg Id: 913240716
Region: CORTESE
Reg By: Leaking Underground Storage Tanks

MAP FINDINGS

Map ID		EDR ID Number
Direction		
Distance		
Distance (ft.)Site	Database(s)	EPA ID Number

PACIFIC BELL (Continued)

1000250315

FID:

Facility ID:	19002135	Regulate ID:	00061225
Reg By:	Active Underground Storage Tank Location	SIC Code:	Not reported
Cortese Code:	Not reported	Facility Tel:	(415) 823-8723
Status:	Active		
Mail To:	Not reported		
	177 COLORADO BLVD-ROOM		
	NORTHRIDGE, CA 91324		
Contact:	Not reported	Contact Tel:	Not reported
DUNs No:	Not reported	NPDES No:	Not reported
Creation:	10/22/93	Modified:	00/00/00
EPA ID:	Not reported		
Comments:	Not reported		

UST HIST:

Facility ID:	61225	Container Num:	1
Tank Num:	1	Year Installed:	1970
Tank Capacity:	5000		
Tank Used for:	PRODUCT	Tank Construction:	Not reported
Type of Fuel:	DIESEL		
Leak Detection:	None	Telephone:	(415) 542-6758
Contact Name:	E.J. KOEHLER	Region:	STATE
Total Tanks:	1	Other Type:	SIC 4800
Facility Type:	2		

State UST:

Facility ID:	24616
Total Tanks:	1
Region:	STATE
Local Agency:	Los Angeles, Los Angeles County

27

MOBIL #11-KAJ
19655 PARTHENIA ST
NORTHRIDGE, CA 91324

LUST S102433590
Cortese N/A

State LUST:

Cross Street:	CORBIN AVE	Confirm Leak:	Not reported
Qty Leaked:	Not reported	Prelim Assess:	9/30/1998
Case Number	913240689	Remed Plan:	3/23/2001
Reg Board:	Los Angeles Region	Monitoring:	Not reported
Chemical:	Gasoline		
Lead Agency:	Regional Board		
Local Agency :	19050		
Case Type:	Other ground water affected		
Status:	Remedial action (cleanup) in progress		
County:	Los Angeles		
Review Date:	Not reported		
Workplan:	9/30/1998		
Pollution Char:	3/23/2001		
Remed Action:	Not reported		
Close Date:	Not reported		
Release Date:	9/15/1987		
Cleanup Fund Id :	Not reported		
Discover Date :	9/21/1987		
Enforcement Dt :	4/10/2001		
Enf Type:	Not reported		
Enter Date :	8/4/1989		
Funding:	Not reported		
Staff Initials:	UNK		

MAP FINDINGS

Map ID
 Direction
 Distance
 Distance (ft.)Site

EDR ID Number

Database(s) EPA ID Number

MOBIL #11-KAJ (Continued)

S102433590

How Discovered: Not reported
 How Stopped: Not reported
 Interim : Yes
 Leak Cause: Not reported
 Leak Source: Not reported
 MTBE Date : 4/20/2000
 Max MTBE GW : 30,000
 MTBE Tested: MTBE Detected. Site tested for MTBE & MTBE detected
 Priority: 2A
 Local Case # : Not reported
 Beneficial: Not reported
 Staff : CEC
 GW Qualifies : Not reported
 Max MTBE Soil : 11.2
 Soil Qualifies : Not reported
 Hydr Basin #: Not reported
 Operator : Not reported
 Oversight Prgm: RB Lead Underground Storage Tank
 Oversight Prgm : UST
 Review Date : 12/11/2001
 Stop Date : Not reported
 Work Suspended :Not reported
 Responsible Party:LEE HANLEY
 RP Address: 1464 MADERA RD., STE N #265
 Global Id: T0603702168
 Org Name: Not reported
 Contact Person: Not reported
 MTBE Conc: 2
 Mtbe Fuel: 1
 Water System Name: LOS ANGELES DEPARTMENT OF WATER AND POWER
 Well Name: RESEDA WELL 08 - INACTIVE
 Distance To Lust: 4238.8717347774664817549825332
 Waste Discharge Global ID: W0603710067
 Waste Disch Assigned Name: 02N/16W-27F02 S

LUST Region 4:

Report Date: 9/15/1987
 Lead Agency: Regional Board
 Local Agency: 19050
 Case Number: 913240689
 Substance: Gasoline
 Case Type: Groundwater
 Status: Remedial action (cleanup) in progress
 Region: 4
 Staff: CEC

CORTESE:

Reg Id: 913240689
 Region: CORTESE
 Reg By: Leaking Underground Storage Tanks

28

**1X EXXON USA STORE #73694
 19301 PARTHENIA
 NORTHRIDGE, CA 92715**

**HAZNET S103947096
 Cortese N/A**

MAP FINDINGS

Map ID			EDR ID Number
Direction			
Distance			
Distance (ft.)Site		Database(s)	EPA ID Number

1X EXXON USA STORE #73694 (Continued)

S103947096

HAZNET:
 Gepaid: CAC000042291
 Tepaid: CAD070148432
 Gen County: Los Angeles
 Tsd County: 1
 Tons: .3127
 Category: Photochemicals/photoprocessing waste
 Disposal Method: Not reported
 Contact: Not reported
 Telephone: (000) 000-0000
 Mailing Address: 34 EXECUTIVE PARK, STE 100
 IRVINE, CA 92714
 County: Los Angeles

CORTESE:
 Reg Id: 913240661
 Region: CORTESE
 Reg By: Leaking Underground Storage Tanks

**29 RYDER TRANSPORTATION SERVICES
 19133 PARTHENIA
 NORTHRIDGE, CA 91324**

**HAZNET S103638515
 Cortese N/A**

HAZNET:
 Gepaid: CAL000006292
 Tepaid: CAD000088252
 Gen County: Los Angeles
 Tsd County: Los Angeles
 Tons: .0750
 Category: Off-specification, aged, or surplus organics
 Disposal Method: Transfer Station
 Contact: RYDER TRANSPORTATION SERVICES
 Telephone: (305) 500-3726
 Mailing Address: 1440 N MAIN STREET
 ORANGE, CA 92867
 County: Los Angeles

Gepaid: CAD982005241
 Tepaid: CAD093459485
 Gen County: Los Angeles
 Tsd County: Fresno
 Tons: .1830
 Category: Unspecified solvent mixture Waste
 Disposal Method: Transfer Station
 Contact: RYDER TRANSPORTATION SERVICES
 Telephone: (305) 500-3726
 Mailing Address: C/O FIELD MAINT MGR 525 N CABRILLO PARK
 SANTA ANA, CA 92701 - 0200
 County: Los Angeles

Gepaid: CAD982005241
 Tepaid: CAT080013352
 Gen County: Los Angeles
 Tsd County: Los Angeles
 Tons: 6.9639
 Category: Oxygenated solvents (acetone, butanol, ethyl acetate, etc.)
 Disposal Method: Recycler
 Contact: RYDER TRANSPORTATION SERVICES
 Telephone: (305) 500-3726
 Mailing Address: C/O FIELD MAINT MGR 525 N CABRILLO PARK

MAP FINDINGS

Map ID
 Direction
 Distance
 Distance (ft.)Site

EDR ID Number
 Database(s) EPA ID Number

RYDER TRANSPORTATION SERVICES (Continued)

S103638515

SANTA ANA, CA 92701 - 0200
 County Los Angeles
 Gepaid: CAD982005241
 Tepaid: CAT080013352
 Gen County: Los Angeles
 Tsd County: Los Angeles
 Tons: 14.6992
 Category: Oil/water separation sludge
 Disposal Method: Recycler
 Contact: RYDER TRANSPORTATION SERVICES
 Telephone: (305) 500-3726
 Mailing Address: C/O FIELD MAINT MGR 525 N CABRILLO PARK
 SANTA ANA, CA 92701 - 0200
 County Los Angeles
 Gepaid: CAD982005241
 Tepaid: CAD099452708
 Gen County: Los Angeles
 Tsd County: Los Angeles
 Tons: 35.862
 Category: Oil/water separation sludge
 Disposal Method: Transfer Station
 Contact: RYDER TRANSPORTATION SERVICES
 Telephone: (305) 500-3726
 Mailing Address: C/O FIELD MAINT MGR 525 N CABRILLO PARK
 SANTA ANA, CA 92701 - 0200
 County Los Angeles

The CA HAZNET database contains 18 additional records for this site.
 Please contact your EDR Account Executive for more information.

CORTESE:
 Reg Id: 913240743
 Region: CORTESE
 Reg By: Leaking Underground Storage Tanks

30

**76 PRODUCTS STATION #5740
 8659 CORBIN
 CANOGA PARK, CA 91303**

**Cortese S103065220
 N/A**

CORTESE:
 Reg Id: 913240725
 Region: CORTESE
 Reg By: Leaking Underground Storage Tanks

ORPHAN SUMMARY

City	EDR ID	Site Name	Site Address	Zip	Database(s)
CANOGA PARK	S104583630	CORBIN UNION 76	8659 CORBIN AVNUIE	91306	HAZNET
CANOGA PARK	S103671486	UNDERGROUND FORD, INC.	7554 WINNETKA AVE UNIT 5 6 7	91306	HAZNET
CHATSWORTH	1000390666	VOLT	29739 DEARBORN STREET	91311	RCRIS-SQG, FINDS
CHATSWORTH	S103962905	ENVIRONMENTAL EQUIPMENT SALES	21029 ITASCA ST STE F	91311	HAZNET
CHATSWORTH	S103641281	LASSEN PROPERTIES LTD	2100 LASSEN ST.	91311	HAZNET
CHATSWORTH	S103641936	ROMAINA AUTO BODY	21400 LASSEN ST UNIT B	91311	HAZNET
CHATSWORTH	S103642369	ALLEN TOOL & MANUFACTURING	21828 LASSEN ST STE J	91311	HAZNET
CHATSWORTH	S103642713	BACKWORKS	22024 LASSEN STREET STE 118	91311	HAZNET
CHATSWORTH	S103967158	HAMRICK'S PAINT & BODY SHOP	21800 LASSEN ST. UNIT A	91311	HAZNET
CHATSWORTH	S104578974	K&G AUTOMOTIVE	21400 LASSEN ST STE J / T	91311	HAZNET
CHATSWORTH	S103975785	M'LORDS IMPORTS	9318 OSO UNIT G	91311	HAZNET
CHATSWORTH	S105090592	DARRINS MG SERVICE	9318 OSO AVE UNIT G	91311	HAZNET
CHATSWORTH	S105091787	ABACORP	9001 OSO AVE UNIT G	91311	HAZNET
CHATSWORTH	S102803495	ELSINORE AEROSPACE	2001 PRAIRIE ST STE B	91311	HAZNET
CHATSWORTH	S104579011	BEARING AND DRIVE SYSTEMS INC	20361 PRAIRIE ST STE 4	91311	HAZNET
NORTHRIDGE	S104581790	ALTERNATIVE TECHNOLOGIES INC	19441 BUSINESS CTR DR STE 105	91324	HAZNET
NORTHRIDGE	S105090305	AUTOWORLD KIA	9000 CORBIN AVE	91324	HAZNET
NORTHRIDGE	S100197862	AAA TOOL&CUTTER GRINDING INC	82151 NAPA ST	91325	HAZNET
NORTHRIDGE	S103676252	GREAT WESTERN FINANCIAL CORP	9200 OAKDALE AVE BLDG 11	91324	HAZNET
NORTHRIDGE	S103638627	HI QUALITY PRODUCTS	19201 A PARTHENIA STREET	91324	HAZNET
NORTHRIDGE	S103639061	DOC BEN	19545 PARTHENIA 18-21	91324	HAZNET
NORTHRIDGE	S103950912	ARMEN'S COMPLETE AUTO SRV	18627 PARTHENIA UNIT #2	91324	HAZNET
NORTHRIDGE	S103963521	EURO CAR SPECIALTY	18627 PARTHENIA STREET STE 1	91324	HAZNET
NORTHRIDGE	S104582607	G & L PLATING	19011 PARTHENIA ST STE E	91324	HAZNET
NORTHRIDGE	S103992681	TRIPPIN FILMS	1826 PARTHENIA	91325	HAZNET
SIMI HILLS	1000273250	BOEING N AMERICA INC ROC DIV SSFL AREA	SANTA SUSANA LAB AREAS 1 2 3 4	91311	RCRIS-LQG, RCRIS-TSD, CORRACT, CERC-NFRAP
SIMI HILLS	1000273243	USNASA BOEING SSFL AREA I I	SANTA SUSANA FIELD LAB NASA	91311	PADS, CERCLIS, FINDS, RCRIS-LQG, RCRIS-TSD, CORRACTS, CERC-NFF

DETAILED ORPHAN LISTING

Site	Database(s)	EDR ID Number EPA ID Number
CORBIN UNION 76 8659 CORBIN AVNUE CANOGA PARK, CA 91306	HAZNET	S104583630 N/A
HAZNET: Gepaid: CAL921613541 Tepaid: CAT000613893 Gen County: Los Angeles Tsd County: Los Angeles Tons: 0.125 Category: Aqueous solution with less than 10% total organic residues Disposal Method: Transfer Station Contact: BEN POULDAR Telephone: (818) 349-3576 Mailing Address: 8659 CORBIN AVE WINNETKA, CA 91306 - 1457 County: Los Angeles		
UNDERGROUND FORD, INC. 7554 WINNETKA AVE UNIT 5 6 7 CANOGA PARK, CA 91306	HAZNET	S103671486 N/A
HAZNET: Gepaid: CAD983585910 Tepaid: CAD099452708 Gen County: Los Angeles Tsd County: Los Angeles Tons: 0.9173 Category: Aqueous solution with less than 10% total organic residues Disposal Method: Recycler Contact: CHAUNCEY P CRAMER Telephone: (000) 000-0000 Mailing Address: 7554 WINNETKA AVE # UNIT 5/6/7 WINNETKA, CA 91306 County: Los Angeles Gepaid: CAD983585910 Tepaid: CAT000613893 Gen County: Los Angeles Tsd County: Los Angeles Tons: 1.387 Category: Aqueous solution with less than 10% total organic residues Disposal Method: Transfer Station Contact: CHAUNCEY P CRAMER Telephone: (000) 000-0000 Mailing Address: 7554 WINNETKA AVE # UNIT 5/6/7 WINNETKA, CA 91306 County: Los Angeles Gepaid: CAD983585910 Tepaid: CAD093459485 Gen County: Los Angeles Tsd County: Fresno Tons: .0374 Category: Unspecified solvent mixture Waste Disposal Method: Transfer Station Contact: CHAUNCEY P CRAMER Telephone: (000) 000-0000 Mailing Address: 7554 WINNETKA AVE # UNIT 5/6/7 WINNETKA, CA 91306 County: Los Angeles		

DETAILED ORPHAN LISTING

Site	Database(s)	EDR ID Number EPA ID Number
------	-------------	--------------------------------

UNDERGROUND FORD, INC. (Continued)		S103671486
------------------------------------	--	------------

Gepaid: CAD983585910
 Tepaid: CAT000613893
 Gen County: Los Angeles
 Tsd County: Los Angeles
 Tons: .0332
 Category: Unspecified solvent mixture Waste
 Disposal Method: Transfer Station
 Contact: CHAUNCEY P CRAMER
 Telephone: (000) 000-0000
 Mailing Address: 7554 WINNETKA AVE # UNIT 5/6/7
 WINNETKA, CA 91306
 County: Los Angeles

Gepaid: CAD983585910
 Tepaid: CAD093459485
 Gen County: Los Angeles
 Tsd County: Fresno
 Tons: .0333
 Category: Unspecified solvent mixture Waste
 Disposal Method: Not reported
 Contact: CHAUNCEY P CRAMER
 Telephone: (000) 000-0000
 Mailing Address: 7554 WINNETKA AVE # UNIT 5/6/7
 WINNETKA, CA 91306
 County: Los Angeles

The CA HAZNET database contains 9 additional records for this site.
 Please contact your EDR Account Executive for more information.

VOLT
29739 DEARBORN STREET
CHATSWORTH, CA 91311

RCRIS-SQG 1000390666
FINDS CAD982474884

RCRIS:
 Owner: JAROME SHAW
 (415) 555-1212
 EPA ID: CAD982474884
 Contact: ENVIRONMENTAL MANAGER
 (818) 709-1237

Classification: Small Quantity Generator
 Used Oil Recyc: No
 TSD Activities: Not reported
 Violation Status: No violations found

FINDS:
 Other Pertinent Environmental Activity Identified at Site:
 Facility Registry System (FRS)
 Resource Conservation and Recovery Act Information system (RCRAINFO)

DETAILED ORPHAN LISTING

Site	Database(s)	EDR ID Number EPA ID Number
ENVIRONMENTAL EQUIPMENT SALES 21029 ITASCA ST STE F CHATSWORTH, CA 91311	HAZNET	S103962905 N/A
HAZNET:		
Gepaid:	CAL000049277	
Tepaid:	CAD982446874	
Gen County:	Los Angeles	
Tsd County:	Yolo	
Tons:	0.3544	
Category:	Aqueous solution with less than 10% total organic residues	
Disposal Method:	Recycler	
Contact:	ENVIRONMENTAL EQUIPMENT SALES	
Telephone:	(818) 998-0653	
Mailing Address:	21029 ITASCA ST STE F CHATSWORTH, CA 91311	
County	Los Angeles	
Gepaid:	CAL000049277	
Tepaid:	CAT080013352	
Gen County:	Los Angeles	
Tsd County:	Los Angeles	
Tons:	0.2085	
Category:	Unspecified oil-containing waste	
Disposal Method:	Recycler	
Contact:	ENVIRONMENTAL EQUIPMENT SALES	
Telephone:	(818) 998-0653	
Mailing Address:	21029 ITASCA ST STE F CHATSWORTH, CA 91311	
County	Los Angeles	
Gepaid:	CAL000049277	
Tepaid:	CAD980887418	
Gen County:	Los Angeles	
Tsd County:	1	
Tons:	.1876	
Category:	Aqueous solution with less than 10% total organic residues	
Disposal Method:	Transfer Station	
Contact:	ENVIRONMENTAL EQUIPMENT SALES	
Telephone:	(818) 998-0653	
Mailing Address:	21029 ITASCA ST STE F CHATSWORTH, CA 91311	
County	Los Angeles	
Gepaid:	CAL000049277	
Tepaid:	CAD980887418	
Gen County:	Los Angeles	
Tsd County:	1	
Tons:	.3127	
Category:	Aqueous solution with less than 10% total organic residues	
Disposal Method:	Transfer Station	
Contact:	ENVIRONMENTAL EQUIPMENT SALES	
Telephone:	(818) 998-0653	
Mailing Address:	21029 ITASCA ST STE F CHATSWORTH, CA 91311	
County	Los Angeles	

DETAILED ORPHAN LISTING

Site	Database(s)	EDR ID Number EPA ID Number
ENVIRONMENTAL EQUIPMENT SALES (Continued)		S103962905
<p>Gepaid: CAL000049277 Tepaid: CAD982446874 Gen County: Los Angeles Tsd County: Yolo Tons: .3127 Category: Aqueous solution with less than 10% total organic residues Disposal Method: Transfer Station Contact: ENVIRONMENTAL EQUIPMENT SALES Telephone: (818) 998-0653 Mailing Address: 21029 ITASCA ST STE F CHATSWORTH, CA 91311 County: Los Angeles</p> <p>The CA HAZNET database contains 5 additional records for this site. Please contact your EDR Account Executive for more information.</p>		

LASSEN PROPERTIES LTD 2100 LASSEN ST. CHATSWORTH, CA 91311	HAZNET	S103641281 N/A
---	---------------	---------------------------------

HAZNET:

Gepaid: CAC001210376
 Tepaid: CAD000088252
 Gen County: Los Angeles
 Tsd County: Los Angeles
 Tons: .5750
 Category: Unspecified solvent mixture Waste
 Disposal Method: Transfer Station
 Contact: LASSEN PROPERTIES LTD
 Telephone: (818) 349-4700
 Mailing Address: PO BOX 4148
 CHATSWORTH, CA 91313
 County: Los Angeles

Gepaid: CAC001210376
 Tepaid: CAD000088252
 Gen County: Los Angeles
 Tsd County: Los Angeles
 Tons: .0550
 Category: Waste oil and mixed oil
 Disposal Method: Transfer Station
 Contact: LASSEN PROPERTIES LTD
 Telephone: (818) 349-4700
 Mailing Address: PO BOX 4148
 CHATSWORTH, CA 91313
 County: Los Angeles

Gepaid: CAC001210376
 Tepaid: CAD000088252
 Gen County: Los Angeles
 Tsd County: Los Angeles
 Tons: .2150
 Category: Other organic solids
 Disposal Method: Transfer Station
 Contact: LASSEN PROPERTIES LTD
 Telephone: (818) 349-4700
 Mailing Address: PO BOX 4148
 CHATSWORTH, CA 91313
 County: Los Angeles

DETAILED ORPHAN LISTING

Site	Database(s)	EDR ID Number EPA ID Number
ROMAINA AUTO BODY 21400 LASSEN ST UNIT B CHATSWORTH, CA 91311	HAZNET	S103641936 N/A
HAZNET:		
Gepaid: CAL000040936 Tepaid: CAD089446710 Gen County: Los Angeles Tsd County: Los Angeles Tons: 0.5838 Category: Unspecified solvent mixture Waste Disposal Method: Transfer Station Contact: PREYS SAMUIL Telephone: (000) 000-0000 Mailing Address: 21400 LASSEN ST STE B CHATSWORTH, CA 91311 County Los Angeles		
Gepaid: CAL000040936 Tepaid: CAD008302903 Gen County: Los Angeles Tsd County: Los Angeles Tons: 1.2716 Category: Paint sludge Disposal Method: Recycler Contact: PREYS SAMUIL Telephone: (000) 000-0000 Mailing Address: 21400 LASSEN ST STE B CHATSWORTH, CA 91311 County Los Angeles		
Gepaid: CAL000040936 Tepaid: CAD008302903 Gen County: Los Angeles Tsd County: Los Angeles Tons: .4378 Category: Paint sludge Disposal Method: Recycler Contact: PREYS SAMUIL Telephone: (000) 000-0000 Mailing Address: 21400 LASSEN ST STE B CHATSWORTH, CA 91311 County Los Angeles		
Gepaid: CAL000040936 Tepaid: CAD008302903 Gen County: Los Angeles Tsd County: Los Angeles Tons: .4920 Category: Paint sludge Disposal Method: Recycler Contact: PREYS SAMUIL Telephone: (000) 000-0000 Mailing Address: 21400 LASSEN ST STE B CHATSWORTH, CA 91311 County Los Angeles		

DETAILED ORPHAN LISTING

Site	Database(s)	EDR ID Number EPA ID Number
------	-------------	--------------------------------

ROMAINA AUTO BODY (Continued)		S103641936
-------------------------------	--	------------

Gepaid: CAL000040936
 Tepaid: CAD008302903
 Gen County: Los Angeles
 Tsd County: Los Angeles
 Tons: .8256
 Category: Paint sludge
 Disposal Method: Recycler
 Contact: PREYS SAMUIL
 Telephone: (000) 000-0000
 Mailing Address: 21400 LASSEN ST STE B
 CHATSWORTH, CA 91311
 County: Los Angeles

The CA HAZNET database contains 1 additional record for this site.
 Please contact your EDR Account Executive for more information.

ALLEN TOOL & MANUFACTURING 21828 LASSEN ST STE J CHATSWORTH, CA 91311	HAZNET	S103642369 N/A
--	---------------	--------------------------

HAZNET:
 Gepaid: CAC001167520
 Tepaid: CAT080013352
 Gen County: Los Angeles
 Tsd County: Los Angeles
 Tons: .1459
 Category: Unspecified oil-containing waste
 Disposal Method: Recycler
 Contact: LANCE ALLEN
 Telephone: (818) 718-2258
 Mailing Address: 21828 LASSEN ST STE J
 CHATSWORTH, CA 91311
 County: Los Angeles

BACKWORKS 22024 LASSEN STREET STE 118 CHATSWORTH, CA 91311	HAZNET	S103642713 N/A
---	---------------	--------------------------

HAZNET:
 Gepaid: CAL000110692
 Tepaid: CAD981402522
 Gen County: Los Angeles
 Tsd County: Kern
 Tons: .0625
 Category: Photochemicals/photoprocessing waste
 Disposal Method: Recycler
 Contact: CHUCK SOLOMON, D.C.
 Telephone: (818) 992-7753
 Mailing Address: EDITH SOLOM
 WEST HILLS, CA 91304
 County: Los Angeles

DETAILED ORPHAN LISTING

Site	Database(s)	EDR ID Number EPA ID Number
BACKWORKS (Continued)		S103642713
<p>Gepaid: CAL000110692 Tepaid: CAD981402522 Gen County: Los Angeles Tsd County: Kern Tons: .0090 Category: Metal sludge - Alkaline solution (pH <UN-> 12.5) with metals (antimony, arsenic, barium, beryllium, cadmium, chromium, cobalt, copper, lead, mercury, molybdenum, nickel, selenium, silver, thallium, vanadium, and zinc) Disposal Method: Recycler Contact: CHUCK SOLOMON, D.C. Telephone: (818) 992-7753 Mailing Address: EDITH SOLOM WEST HILLS, CA 91304 County: Los Angeles</p>		

**HAMRICK'S PAINT & BODY SHOP
 21800 LASSEN ST. UNIT A
 CHATSWORTH, CA 91311**

**HAZNET S103967158
 N/A**

HAZNET:

Gepaid: CAL000112812
 Tepaid: CAD008302903
 Gen County: Los Angeles
 Tsd County: Los Angeles
 Tons: .6880
 Category: Paint sludge
 Disposal Method: Recycler
 Contact: EDWARD BERNAL
 Telephone: (000) 000-0000
 Mailing Address: 21800 LASSEN ST UNIT A
 CHATSWORTH, CA 91311 - 3625
 County: Los Angeles

Gepaid: CAL000112812
 Tepaid: CAD008302903
 Gen County: Los Angeles
 Tsd County: Los Angeles
 Tons: .2293
 Category: Oxygenated solvents (acetone, butanol, ethyl acetate, etc.)
 Disposal Method: Recycler
 Contact: EDWARD BERNAL
 Telephone: (000) 000-0000
 Mailing Address: 21800 LASSEN ST UNIT A
 CHATSWORTH, CA 91311 - 3625
 County: Los Angeles

Gepaid: CAL000112812
 Tepaid: CAD008252405
 Gen County: Los Angeles
 Tsd County: Los Angeles
 Tons: .2085
 Category: Unspecified solvent mixture Waste
 Disposal Method: Recycler
 Contact: EDWARD BERNAL
 Telephone: (000) 000-0000
 Mailing Address: 21800 LASSEN ST UNIT A
 CHATSWORTH, CA 91311 - 3625
 County: Los Angeles

DETAILED ORPHAN LISTING

Site	Database(s)	EDR ID Number EPA ID Number
K&G AUTOMOTIVE 21400 LASSEN ST STE J / T CHATSWORTH, CA 91311	HAZNET	S104578974 N/A
HAZNET:		
Gepaid: CAL000139769 Tepaid: CAD099452708 Gen County: Los Angeles Tsd County: Los Angeles Tons: .2085 Category: Unspecified aqueous solution Disposal Method: Recycler Contact: KAMRAN PAZUKI Telephone: (000) 000-0000 Mailing Address: 21400 LASSEN ST STE J & T CHATSWORTH, CA 91311 County Los Angeles		
Gepaid: CAL000139769 Tepaid: CAT000613893 Gen County: Los Angeles Tsd County: Los Angeles Tons: .1240 Category: Unspecified organic liquid mixture Disposal Method: Transfer Station Contact: KAMRAN PAZUKI Telephone: (000) 000-0000 Mailing Address: 21400 LASSEN ST STE J & T CHATSWORTH, CA 91311 County Los Angeles		
Gepaid: CAL000139769 Tepaid: CAT000613893 Gen County: Los Angeles Tsd County: Los Angeles Tons: .0500 Category: Aqueous solution with less than 10% total organic residues Disposal Method: Transfer Station Contact: KAMRAN PAZUKI Telephone: (000) 000-0000 Mailing Address: 21400 LASSEN ST STE J & T CHATSWORTH, CA 91311 County Los Angeles		
Gepaid: CAL000139769 Tepaid: CAT000613893 Gen County: Los Angeles Tsd County: Los Angeles Tons: 0.1709 Category: Aqueous solution with less than 10% total organic residues Disposal Method: Transfer Station Contact: KAMRAN PAZUKI Telephone: (000) 000-0000 Mailing Address: 21400 LASSEN ST STE J & T CHATSWORTH, CA 91311 County Los Angeles		

DETAILED ORPHAN LISTING

Site	Database(s)	EDR ID Number EPA ID Number
M'LORDS IMPORTS 9318 OSO UNIT G CHATSWORTH, CA 91311	HAZNET	S103975785 N/A
HAZNET:		
Gepaid: CAL000142290		
Tepaid: CAD108040858		
Gen County: Los Angeles		
Tsd County: Los Angeles		
Tons: .0834		
Category: Photochemicals/photoprocessing waste		
Disposal Method: Recycler		
Contact: LARRY MARSHE		
Telephone: (818) 701-7744		
Mailing Address: 9318 OSO AVE STE G		
CHATSWORTH, CA 91311 - 6015		
County: Los Angeles		
Gepaid: CAL000142290		
Tepaid: CAD000088252		
Gen County: Los Angeles		
Tsd County: Los Angeles		
Tons: .0208		
Category: Unspecified solvent mixture Waste		
Disposal Method: Transfer Station		
Contact: LARRY MARSHE		
Telephone: (818) 701-7744		
Mailing Address: 9318 OSO AVE STE G		
CHATSWORTH, CA 91311 - 6015		
County: Los Angeles		
Gepaid: CAL000142290		
Tepaid: CAD108040858		
Gen County: Los Angeles		
Tsd County: Los Angeles		
Tons: .0333		
Category: Photochemicals/photoprocessing waste		
Disposal Method: Recycler		
Contact: LARRY MARSHE		
Telephone: (818) 701-7744		
Mailing Address: 9318 OSO AVE STE G		
CHATSWORTH, CA 91311 - 6015		
County: Los Angeles		

DARRINS MG SERVICE 9318 OSO AVE UNIT G CHATSWORTH, CA 91311	HAZNET	S105090592 N/A
--	--------	-------------------

HAZNET:

Gepaid: CAL000153645

Tepaid: CAD008302903

Gen County: Los Angeles

Tsd County: Los Angeles

Tons: .2293

Category: Aqueous solution with less than 10% total organic residues

Disposal Method: Recycler

Contact: DARIN SHER

Telephone: (000) 000-0000

Mailing Address: 9318 OSO AVE UNIT G

CHATSWORTH, CA 91311

County: Los Angeles

DETAILED ORPHAN LISTING

Site	Database(s)	EDR ID Number EPA ID Number
ABACORP 9001 OSO AVE UNIT G CHATSWORTH, CA 91311 HAZNET: Gepaid: CAL000195600 Tepaid: CAT000613976 Gen County: Los Angeles Tsd County: Orange Tons: .0375 Category: Liquids with halogenated organic compounds > 1000 mg/l Disposal Method: Transfer Station Contact: ABACORP Telephone: (818) 772-7671 Mailing Address: 9001 OSO AVE UNIT G CHATSWORTH, CA 91311 County Los Angeles	HAZNET	S105091787 N/A
ELSINORE AEROSPACE 2001 PRAIRIE ST STE B CHATSWORTH, CA 91311 HAZNET: Gepaid: CAC001041224 Tepaid: CAD000088252 Gen County: Los Angeles Tsd County: Los Angeles Tons: 1.2000 Category: Unspecified solvent mixture Waste Disposal Method: Transfer Station Contact: ELSINORE LP Telephone: (000) 000-0000 Mailing Address: 1630 111TH ST GRAND PRAIRIE, TX 75050 County Los Angeles	HAZNET	S102803495 N/A
BEARING AND DRIVE SYSTEMS INC 20361 PRAIRIE ST STE 4 CHATSWORTH, CA 91311 HAZNET: Gepaid: CAL000140393 Tepaid: CAD008364432 Gen County: Los Angeles Tsd County: Los Angeles Tons: .6672 Category: Unspecified solvent mixture Waste Disposal Method: Recycler Contact: BEARING AND DRIVE SYSTEMS INC Telephone: (818) 709-0400 Mailing Address: 20361 PRAIRIE ST STE 4 CHATSWORTH, CA 91311 County Los Angeles	HAZNET	S104579011 N/A

DETAILED ORPHAN LISTING

Site	Database(s)	EDR ID Number EPA ID Number
------	-------------	--------------------------------

BEARING AND DRIVE SYSTEMS INC (Continued)		S104579011
---	--	------------

Gepaid: CAL000140393
 Tepaid: CAT000613893
 Gen County: Los Angeles
 Tsd County: Los Angeles
 Tons: 0.3336
 Category: Aqueous solution with less than 10% total organic residues
 Disposal Method: Transfer Station
 Contact: BEARING AND DRIVE SYSTEMS INC
 Telephone: (818) 709-0400
 Mailing Address: 20361 PRAIRIE ST STE 4
 CHATSWORTH, CA 91311
 County: Los Angeles

ALTERNATIVE TECHNOLOGIES INC 19441 BUSINESS CTR DR STE 105 NORTHRIDGE, CA 91324	HAZNET	S104581790 N/A
--	---------------	---------------------------

HAZNET:
 Gepaid: CAL000190213
 Tepaid: CAD028409019
 Gen County: Los Angeles
 Tsd County: Los Angeles
 Tons: 2.107
 Category: Other organic solids
 Disposal Method: Transfer Station
 Contact: ALTERNATIVE TECHNOLOGIES INC
 Telephone: (000) 000-0000
 Mailing Address: 19441 BUSINESS CTR DR STE 105
 NORTHRIDGE, CA 91324
 County: Los Angeles

AUTOWORLD KIA 9000 CORBIN AVE NORTHRIDGE, CA 91324	HAZNET	S105090305 N/A
---	---------------	---------------------------

HAZNET:
 Gepaid: CAL000139866
 Tepaid: CAT000613893
 Gen County: Los Angeles
 Tsd County: Los Angeles
 Tons: .0834
 Category: Aqueous solution with less than 10% total organic residues
 Disposal Method: Transfer Station
 Contact: AUTOWORLD KIA INC
 Telephone: (000) 000-0000
 Mailing Address: 9000 CORBIN AVE
 NORTHRIDGE, CA 91324
 County: Los Angeles

DETAILED ORPHAN LISTING

Site	Database(s)	EDR ID Number EPA ID Number
AAA TOOL&CUTTER GRINDING INC 82151 NAPA ST NORTHRIDGE, CA 91325 HAZNET: Gepaid: CAL000060836 Tepaid: CAD000088252 Gen County: Los Angeles Tsd County: Los Angeles Tons: 1.2000 Category: Other inorganic solid waste Disposal Method: Transfer Station Contact: DEVON C BUNYAN Telephone: (000) 000-0000 Mailing Address: 18151 NAPA ST NORTHBRIDGE, CA 91325 County Los Angeles Gepaid: CAL000060836 Tepaid: CAD099452708 Gen County: Los Angeles Tsd County: Los Angeles Tons: 3.1275 Category: Waste oil and mixed oil Disposal Method: Recycler Contact: DEVON C BUNYAN Telephone: (000) 000-0000 Mailing Address: 18151 NAPA ST NORTHBRIDGE, CA 91325 County Los Angeles	HAZNET	S100197862 N/A
GREAT WESTERN FINANCIAL CORP 9200 OAKDALE AVE BLDG 11 NORTHRIDGE, CA 91324 HAZNET: Gepaid: CAC001269200 Tepaid: CAT080025711 Gen County: Los Angeles Tsd County: San Bernardino Tons: .1251 Category: Aqueous solution with less than 10% total organic residues Disposal Method: Recycler Contact: GREAT WESTERN FINANCIAL CORP Telephone: (818) 775-8173 Mailing Address: 9401 CORBIN AVE NORTHBRIDGE, CA 91324 County Los Angeles	HAZNET	S103676252 N/A
HI QUALITY PRODUCTS 19201 A PARTHENIA STREET NORTHRIDGE, CA 91324	HAZNET	S103638627 N/A

DETAILED ORPHAN LISTING

Site	Database(s)	EDR ID Number EPA ID Number
------	-------------	--------------------------------

HI QUALITY PRODUCTS (Continued)

S103638627

HAZNET:

Gepaid: CAL000082290
 Tepaid: CAD050806850
 Gen County: Los Angeles
 Tsd County: Los Angeles
 Tons: .2085
 Category: Oxygenated solvents (acetone, butanol, ethyl acetate, etc.)
 Disposal Method: Recycler
 Contact: JESSIE CHING
 Telephone: (818) 882-2103
 Mailing Address: 19201 PARTHENIA ST STE A
 NORTHBRIDGE, CA 91324
 County: Los Angeles

Gepaid: CAL000082290
 Tepaid: CAD008302903
 Gen County: Los Angeles
 Tsd County: Los Angeles
 Tons: .2293
 Category: Liquids with halogenated organic compounds > 1000 mg/l
 Disposal Method: Recycler
 Contact: JESSIE CHING
 Telephone: (818) 882-2103
 Mailing Address: 19201 PARTHENIA ST STE A
 NORTHBRIDGE, CA 91324
 County: Los Angeles

Gepaid: CAL000082290
 Tepaid: CAD050806850
 Gen County: Los Angeles
 Tsd County: Los Angeles
 Tons: .2293
 Category: Oxygenated solvents (acetone, butanol, ethyl acetate, etc.)
 Disposal Method: Recycler
 Contact: JESSIE CHING
 Telephone: (818) 882-2103
 Mailing Address: 19201 PARTHENIA ST STE A
 NORTHBRIDGE, CA 91324
 County: Los Angeles

DOC BEN
19545 PARTHENIA 18-21
NORTHBRIDGE, CA 91324

HAZNET S103639061
N/A

HAZNET:

Gepaid: CAL000025992
 Tepaid: CAT080013352
 Gen County: Los Angeles
 Tsd County: Los Angeles
 Tons: .4795
 Category: Unspecified aqueous solution
 Disposal Method: Recycler
 Contact: DOC BEN
 Telephone: (000) 000-0000
 Mailing Address: 19545 PARTHENIA 18-21
 NORTHBRIDGE, CA 91325
 County: Los Angeles

DETAILED ORPHAN LISTING

Site	Database(s)	EDR ID Number EPA ID Number
DOC BEN (Continued)		S103639061
Gepaid: CAL000025992 Tepaid: CAT080013352 Gen County: Los Angeles Tsd County: Los Angeles Tons: .6880 Category: Aqueous solution with 10% or more total organic residues Disposal Method: Recycler Contact: DOC BEN Telephone: (000) 000-0000 Mailing Address: 19545 PARTHENIA 18-21 NORTHRIDGE, CA 91325 County: Los Angeles		
Gepaid: CAL000025992 Tepaid: CAT080013352 Gen County: Los Angeles Tsd County: Los Angeles Tons: 5.7546 Category: Oil/water separation sludge Disposal Method: Recycler Contact: DOC BEN Telephone: (000) 000-0000 Mailing Address: 19545 PARTHENIA 18-21 NORTHRIDGE, CA 91325 County: Los Angeles		
Gepaid: CAL000025992 Tepaid: CAT080013352 Gen County: Los Angeles Tsd County: Los Angeles Tons: .2710 Category: Aqueous solution with 10% or more total organic residues Disposal Method: Recycler Contact: DOC BEN Telephone: (000) 000-0000 Mailing Address: 19545 PARTHENIA 18-21 NORTHRIDGE, CA 91325 County: Los Angeles		
Gepaid: CAL000025992 Tepaid: CAT080013352 Gen County: Los Angeles Tsd County: Los Angeles Tons: .2293 Category: Aqueous solution with 10% or more total organic residues Disposal Method: Recycler Contact: DOC BEN Telephone: (000) 000-0000 Mailing Address: 19545 PARTHENIA 18-21 NORTHRIDGE, CA 91325 County: Los Angeles		

DETAILED ORPHAN LISTING

Site	Database(s)	EDR ID Number EPA ID Number
ARMEN'S COMPLETE AUTO SRV 18627 PARTHENIA UNIT #2 NORTHRIDGE, CA 91324	HAZNET	S103950912 N/A
HAZNET:		
Gepaid: CAL000143777		
Tepaid: CAT080013352		
Gen County: Los Angeles		
Tsd County: Los Angeles		
Tons: .2085		
Category: Unspecified aqueous solution		
Disposal Method: Recycler		
Contact: ARMEN AVANI		
Telephone: (000) 000-0000		
Mailing Address: 18627 PARTHENIA ST STE 2 NORTHRIDGE, CA 91324		
County: Los Angeles		
Gepaid: CAL000143777		
Tepaid: CAD099452708		
Gen County: Los Angeles		
Tsd County: Los Angeles		
Tons: 0.2293		
Category: Unspecified aqueous solution		
Disposal Method: Recycler		
Contact: ARMEN AVANI		
Telephone: (000) 000-0000		
Mailing Address: 18627 PARTHENIA ST STE 2 NORTHRIDGE, CA 91324		
County: Los Angeles		

EURO CAR SPECIALTY 18627 PARTHENIA STREET STE 1 NORTHRIDGE, CA 91324	HAZNET	S103963521 N/A
---	---------------	---------------------------

HAZNET:

Gepaid: CAL000129367

Tepaid: CAD099452708

Gen County: Los Angeles

Tsd County: Los Angeles

Tons: .4378

Category: Unspecified aqueous solution

Disposal Method: Recycler

Contact: PRAKASH RUPARLIA

Telephone: (000) 000-0000

Mailing Address: 18627 PARTHENIA ST STE 1
NORTHRIDGE, CA 91324 - 4049

County: Los Angeles

Gepaid: CAL000129367

Tepaid: CAT080013352

Gen County: Los Angeles

Tsd County: Los Angeles

Tons: .2085

Category: Unspecified aqueous solution

Disposal Method: Recycler

Contact: PRAKASH RUPARLIA

Telephone: (000) 000-0000

Mailing Address: 18627 PARTHENIA ST STE 1
NORTHRIDGE, CA 91324 - 4049

County: Los Angeles

DETAILED ORPHAN LISTING

Site	Database(s)	EDR ID Number EPA ID Number
------	-------------	--------------------------------

EURO CAR SPECIALTY (Continued)		S103963521
--------------------------------	--	------------

Gepaid: CAL000129367
 Tepaid: CAD099452708
 Gen County: Los Angeles
 Tsd County: Los Angeles
 Tons: 0.4378
 Category: Unspecified aqueous solution
 Disposal Method: Recycler
 Contact: PRAKASH RUPARLIA
 Telephone: (000) 000-0000
 Mailing Address: 18627 PARTHENIA ST STE 1
 NORTHRIDGE, CA 91324 - 4049
 County: Los Angeles

G & L PLATING
19011 PARTHENIA ST STE E
NORTHRIDGE, CA 91324

HAZNET S104582607
 N/A

HAZNET:

Gepaid: CAL000200581
 Tepaid: CAD981696420
 Gen County: Los Angeles
 Tsd County: Los Angeles
 Tons: .2293
 Category: Aqueous solution with less than 10% total organic residues
 Disposal Method: Transfer Station
 Contact: G & L PLATING
 Telephone: (818) 773-9526
 Mailing Address: 19011 PARTHENIA ST STE E
 NORTHRIDGE, CA 91324
 County: Los Angeles

Gepaid: CAL000200581
 Tepaid: CAD097030993
 Gen County: Los Angeles
 Tsd County: Los Angeles
 Tons: 0.2475
 Category: Other inorganic solid waste
 Disposal Method: Disposal, Other
 Contact: G & L PLATING
 Telephone: (818) 773-9526
 Mailing Address: 19011 PARTHENIA ST STE E
 NORTHRIDGE, CA 91324
 County: Los Angeles

Gepaid: CAL000200581
 Tepaid: CAD097030993
 Gen County: Los Angeles
 Tsd County: Los Angeles
 Tons: 0.495
 Category: Liquids with pH <UN-> 2
 Disposal Method: Recycler
 Contact: G & L PLATING
 Telephone: (818) 773-9526
 Mailing Address: 19011 PARTHENIA ST STE E
 NORTHRIDGE, CA 91324
 County: Los Angeles

DETAILED ORPHAN LISTING

Site	Database(s)	EDR ID Number EPA ID Number
TRIPPIN FILMS 1826 PARTHENIA NORTHRIDGE, CA 91325 HAZNET: Gepaid: CAC001502296 Tepaid: CAD050806850 Gen County: Los Angeles Tsd County: Los Angeles Tons: .2250 Category: Paint sludge Disposal Method: Transfer Station Contact: BEACON COMMUNICATIONS Telephone: (000) 000-0000 Mailing Address: 1300 SOUTH BEACON ST STE 116 SAN PEDRO, CA 90731 County: Los Angeles	HAZNET	S103992681 N/A

BOEING N AMERICA INC ROC DIV SSFL AREA SANTA SUSANA LAB AREAS 1 2 3 4 SIMI HILLS, CA 91311	RCRIS-LQG RCRIS-TSD CORRACTS CERC-NFRAP	1000273250 CAD093365435
---	--	----------------------------

RCRIS Corrective Action Summary:

Event: Current Human Exposures under Control, More information is needed to make a determination.
 Event Date: 04/04/2000

Event: Igration of Contaminated Groundwater under Control, More information is needed to make a determination.
 Event Date: 04/04/2000

Event: RFI Imposition
 Event Date: 08/19/1999

Event: Current Human Exposures under Control, More information is needed to make a determination.
 Event Date: 05/18/1999

Event: Igration of Contaminated Groundwater under Control, More information is needed to make a determination.
 Event Date: 05/18/1999

Event: RFI Workplan Approved
 Event Date: 01/05/1999

Event: Stabilization Measures Implemented, Other Activity
 Event Date: 01/05/1999

Event: Stabilization Construction Completed
 Event Date: 01/05/1999

Event: RFI Workplan Approved
 Event Date: 10/31/1996

Event: CA Prioritization, Facility or area was assigned a high corrective action priority.
 Event Date: 10/14/1994

DETAILED ORPHAN LISTING

Site _____ Database(s) _____ EDR ID Number
 _____ EPA ID Number

BOEING N AMERICA INC ROC DIV SSFL AREA (Continued)

1000273250

Event: Stabilization Measures Evaluation, This facility is not amenable to stabilization activity because of a lack of technical data. An evaluation has been completed, but further data is necessary to determine stabilization measures, feasibility or appropriateness. This status should be changed when data becomes available.
 Event Date: 10/14/1994
 Event: RFI Workplan Approved
 Event Date: 06/30/1994
 Event: RFI Imposition
 Event Date: 11/12/1992
 Event: CA Prioritization, Facility or area was assigned a high corrective action priority.
 Event Date: 11/01/1987
 Event: Stabilization Measures Implemented, Groundwater extraction and treatment (e.g., to achieve groundwater containment, to achieve MCL).
 Event Date: 01/01/1987
 Event: Stabilization Construction Completed
 Event Date: 01/01/1987

RCRIS:

Owner: THE BOEING CO
 (818) 586-9177
 EPA ID: CAD093365435
 Contact: ENVIRONMENTAL MANAGER
 Rank Status: 1
 Rank Date: 08/27/1992
 Classification: Large Quantity Generator, TSDF
 Used Oil Recyc: No
 TSDF Activities: Not reported

BIENNIAL REPORTS:

Last Biennial Reporting Year: 1999

<u>Waste</u>	<u>Quantity (Lbs)</u>	<u>Waste</u>	<u>Quantity (Lbs)</u>
D001	439.00	D002	9131.00
D003	4.00	D006	90.00
D007	21.00	D008	2644.00
D009	224.00	D018	8324.00
D028	0.00	D035	1436.00
F001	2361.00	F002	2409.00
F003	3322.00	F005	1881.00
LABP	139.00	P068	87.00
P078	14.00		

Violation Status: Violations exist

Regulation Violated: 264.110-120.G
 Area of Violation: TSD-CLOSURE/POST-CLOSURE REQUIREMENTS
 Date Violation Determined: 05/24/1996
 Actual Date Achieved Compliance: Not reported
 Regulation Violated: 264.140-150.H
 Area of Violation: TSD-FINANCIAL RESPONSIBILITY REQUIREMENTS
 Date Violation Determined: 05/24/1996
 Actual Date Achieved Compliance: Not reported

DETAILED ORPHAN LISTING

Site	Database(s)	EDR ID Number EPA ID Number
BOEING N AMERICA INC ROC DIV SSFL AREA (Continued)		1000273250
Regulation Violated: 264.140-150.H Area of Violation: TSD-FINANCIAL RESPONSIBILITY REQUIREMENTS Date Violation Determined: 04/09/1992 Actual Date Achieved Compliance: 30-APR-93		
Regulation Violated: 270 Area of Violation: TSD-OTHER REQUIREMENTS (OVERSIGHT) Date Violation Determined: 05/28/1991 Actual Date Achieved Compliance: 30-JUN-93		
Enforcement Action: WRITTEN INFORMAL Enforcement Action Date: 06/12/1991 Penalty Type: Not reported		
Regulation Violated: 264.90-94.F Area of Violation: TSD-GOUNDWATER MONITORING REQUIREMENTS Date Violation Determined: 12/31/1990 Actual Date Achieved Compliance: 30-JUN-93		
Enforcement Action: WRITTEN INFORMAL Enforcement Action Date: 08/06/1991 Penalty Type: Not reported		
Regulation Violated: 264.70-77.E Area of Violation: TSD-OTHER REQUIREMENTS (OVERSIGHT) Date Violation Determined: 12/19/1989 Actual Date Achieved Compliance: 30-JUN-93		
Enforcement Action: WRITTEN INFORMAL Enforcement Action Date: 01/31/1990 Penalty Type: Not reported		
Regulation Violated: 268 ALL Area of Violation: TSD-LAND BAN REQUIREMENTS Date Violation Determined: 12/19/1989 Actual Date Achieved Compliance: 30-JUN-93		
Enforcement Action: WRITTEN INFORMAL Enforcement Action Date: 01/31/1990 Penalty Type: Not reported		
Regulation Violated: 268.7 Area of Violation: GENERATOR-LAND BAN REQUIREMENTS Date Violation Determined: 12/19/1989 Actual Date Achieved Compliance: 30-JUN-93		
Enforcement Action: WRITTEN INFORMAL Enforcement Action Date: 01/31/1990 Penalty Type: Not reported		
Regulation Violated: 270 Area of Violation: TSD-OTHER REQUIREMENTS (OVERSIGHT) Date Violation Determined: 12/19/1989 Actual Date Achieved Compliance: 30-JUN-93		
Enforcement Action: WRITTEN INFORMAL Enforcement Action Date: 01/31/1990 Penalty Type: Not reported		
Regulation Violated: 268 ALL Area of Violation: TSD-LAND BAN REQUIREMENTS Date Violation Determined: 06/28/1989 Actual Date Achieved Compliance: 30-JUN-93		

DETAILED ORPHAN LISTING

Site	Database(s)	EDR ID Number EPA ID Number
BOEING N AMERICA INC ROC DIV SSFL AREA (Continued)		1000273250
Regulation Violated:	268.7	
Area of Violation:	GENERATOR-LAND BAN REQUIREMENTS	
Date Violation Determined:	06/28/1989	
Actual Date Achieved Compliance:	30-JUN-93	
Regulation Violated:	270	
Area of Violation:	TSD-OTHER REQUIREMENTS (OVERSIGHT)	
Date Violation Determined:	06/28/1989	
Actual Date Achieved Compliance:	30-JUN-93	
Regulation Violated:	264.70-77.E	
Area of Violation:	TSD-OTHER REQUIREMENTS (OVERSIGHT)	
Date Violation Determined:	06/28/1989	
Actual Date Achieved Compliance:	30-JUN-93	
Regulation Violated:	264.110-120.G	
Area of Violation:	TSD-CLOSURE/POST-CLOSURE REQUIREMENTS	
Date Violation Determined:	06/28/1989	
Actual Date Achieved Compliance:	30-JUN-93	
Regulation Violated:	264.140-150.H	
Area of Violation:	TSD-FINANCIAL RESPONSIBILITY REQUIREMENTS	
Date Violation Determined:	06/30/1988	
Actual Date Achieved Compliance:	30-DEC-88	
Enforcement Action:	WRITTEN INFORMAL	
Enforcement Action Date:	03/23/1988	
Penalty Type:	Not reported	
Enforcement Action:	INITIAL 3008(A) COMPLIANCE ORDER	
Enforcement Action Date:	09/30/1988	
Penalty Type:	Not reported	
Regulation Violated:	270	
Area of Violation:	TSD-OTHER REQUIREMENTS (OVERSIGHT)	
Date Violation Determined:	03/08/1988	
Actual Date Achieved Compliance:	30-JUN-93	
Regulation Violated:	264.140-150.H	
Area of Violation:	TSD-FINANCIAL RESPONSIBILITY REQUIREMENTS	
Date Violation Determined:	02/23/1988	
Actual Date Achieved Compliance:	30-DEC-88	
Enforcement Action:	WRITTEN INFORMAL	
Enforcement Action Date:	03/23/1988	
Penalty Type:	Not reported	
Enforcement Action:	INITIAL 3008(A) COMPLIANCE ORDER	
Enforcement Action Date:	09/30/1988	
Penalty Type:	Not reported	

DETAILED ORPHAN LISTING

Site	Database(s)	EDR ID Number EPA ID Number
BOEING N AMERICA INC ROC DIV SSFL AREA (Continued)		1000273250

There are 17 violation record(s) reported at this site:

<u>Evaluation</u>	<u>Area of Violation</u>	<u>Date of Compliance</u>
Other Evaluation	TSD-CLOSURE/POST-CLOSURE REQUIREMENTS	
	TSD-FINANCIAL RESPONSIBILITY REQUIREMENTS	
Financial Record Review	TSD-FINANCIAL RESPONSIBILITY REQUIREMENTS	30-APR-93
Other Evaluation	TSD-OTHER REQUIREMENTS (OVERSIGHT)	30-JUN-93
Compliance GW Monitoring Evaluation	TSD-GOUNDWATER MONITORING REQUIREMENTS	30-JUN-93
Compliance Evaluation Inspection	TSD-OTHER REQUIREMENTS (OVERSIGHT)	30-JUN-93
	TSD-LAND BAN REQUIREMENTS	30-JUN-93
	GENERATOR-LAND BAN REQUIREMENTS	30-JUN-93
	TSD-OTHER REQUIREMENTS (OVERSIGHT)	30-JUN-93
Compliance Evaluation Inspection	TSD-LAND BAN REQUIREMENTS	30-JUN-93
	GENERATOR-LAND BAN REQUIREMENTS	30-JUN-93
	TSD-OTHER REQUIREMENTS (OVERSIGHT)	30-JUN-93
	TSD-OTHER REQUIREMENTS (OVERSIGHT)	30-JUN-93
	TSD-CLOSURE/POST-CLOSURE REQUIREMENTS	30-JUN-93
Financial Record Review	TSD-FINANCIAL RESPONSIBILITY REQUIREMENTS	30-DEC-88
Compliance Evaluation Inspection	TSD-OTHER REQUIREMENTS (OVERSIGHT)	30-JUN-93
Financial Record Review	TSD-FINANCIAL RESPONSIBILITY REQUIREMENTS	30-DEC-88

NY MANIFEST

Additional detail is available in NY MANIFEST. Please contact your EDR Account Executive for more information.

CORRACTS Data:

EPA Id: CAD093365435
 Region: 9
 State: Not reported
 Area Name: ENTIRE FACILITY
 Original Scheduled Date: Not reported
 New Scheduled Date: Not reported
 Actual Date: 05/18/1999
 Corrective Action: CA725IN - Current Human Exposures Under Control , More information is needed to make a determination

EPA Id: CAD093365435
 Region: 9
 State: Not reported
 Area Name: ENTIRE FACILITY
 Original Scheduled Date: Not reported
 New Scheduled Date: Not reported
 Actual Date: 04/04/2000
 Corrective Action: CA725IN - Current Human Exposures Under Control , More information is needed to make a determination

EPA Id: CAD093365435
 Region: 9
 State: Not reported
 Area Name: ENTIRE FACILITY
 Original Scheduled Date: Not reported
 New Scheduled Date: Not reported
 Actual Date: 05/18/1999
 Corrective Action: CA750IN - Migration of Contaminated Groundwater under Control , More information is needed to make a determination

DETAILED ORPHAN LISTING

Site	Database(s)	EDR ID Number EPA ID Number
------	-------------	--------------------------------

BOEING N AMERICA INC ROC DIV SSFL AREA (Continued)

1000273250

EPA Id: CAD093365435
 Region: 9
 State: Not reported
 Area Name: ENTIRE FACILITY
 Original Scheduled Date: Not reported
 New Scheduled Date: Not reported
 Actual Date: 04/04/2000
 Corrective Action: CA750IN - Migration of Contaminated Groundwater under Control , More information is needed to make a determination

EPA Id: CAD093365435
 Region: 9
 State: Not reported
 Area Name: ENTIRE FACILITY
 Original Scheduled Date: Not reported
 New Scheduled Date: Not reported
 Actual Date: 11/01/1987
 Corrective Action: CA075HI - CA Prioritization, Facility or areawas assigned a high corrective action priority

The CORRACTS database contains 1 additional record for this site.
 Please contact your EDR Account Executive for more information.

CERCLIS-NFRAP Classification Data:

Site Incident Category: Not reported Federal Facility: Not a Federal Facility
 Non NPL Code: NFRAP
 Ownership Status: Unknown NPL Status: Not on the NPL

CERCLIS-NFRAP Assessment History:

Assessment: DISCOVERY Completed: 08/01/1980
 Assessment: PRELIMINARY ASSESSMENT Completed: 11/01/1987
 Assessment: SITE INSPECTION Completed: 09/08/1989

CERCLIS-NFRAP Alias Name(s):

ROCKWELL INTL ENERGY SYSTEMS GROUP

**USNASA BOEING SSFL AREA I I
 SANTA SUSANA FIELD LAB NASA
 SIMI HILLS, CA 91311**

**PADS 1000273243
 CERCLIS CA1800090010
 FINDS
 RCRIS-LQG
 RCRIS-TSD
 CORRACTS
 CERC-NFRAP**

RCRIS Corrective Action Summary:

Event: Current Human Exposures under Control, More information is needed to make a determination.
 Event Date: 04/04/2000
 Event: Igration of Contaminated Groundwater under Control, More information is needed to make a determination.
 Event Date: 04/04/2000
 Event: Current Human Exposures under Control, More information is needed to make a determination.
 Event Date: 05/20/1999

DETAILED ORPHAN LISTING

Site	Database(s)	EDR ID Number EPA ID Number
------	-------------	--------------------------------

USNASA BOEING SSFL AREA II (Continued)

1000273243

Event: Igration of Contaminated Groundwater under Control, More information is needed to make a determination.
 Event Date: 05/20/1999

Event: RFI Workplan Approved
 Event Date: 10/31/1996

Event: RFI Workplan Approved
 Event Date: 10/31/1996

Event: CA Prioritization, Facility or area was assigned a high corrective action priority.
 Event Date: 10/14/1994

Event: Stabilization Measures Evaluation, This facility is not amenable to stabilization activity because of a lack of technical data. An evaluation has been completed, but further data is necessary to determine stabilization measures, feasibility or appropriateness. This status should be changed when data becomes available.
 Event Date: 10/14/1994

Event: RFI Workplan Approved
 Event Date: 06/30/1994

Event: RFI Imposition
 Event Date: 11/12/1992

Event: CA Prioritization, Facility or area was assigned a high corrective action priority.
 Event Date: 09/08/1989

Event: Stabilization Measures Implemented, Groundwater extraction and treatment (e.g., to achieve groundwater containment, to achieve MCL).
 Event Date: 01/01/1987

Event: Stabilization Construction Completed
 Event Date: 01/01/1987

RCRIS:

Owner: NATIONAL AERONAUTICS AND SPACE ADMIN
 (818) 586-2841

EPA ID: CA1800090010

Contact: ENVIRONMENTAL MANAGER

Rank Status: 1
 Rank Date: 08/27/1992

Classification: Large Quantity Generator, TSDF
 Used Oil Recyc: No
 TSDF Activities: Not reported

BIENNIAL REPORTS:

Last Biennial Reporting Year: 1999

Waste	Quantity (Lbs)	Waste	Quantity (Lbs)
D028	0.00	F001	0.00
F002	0.00	F003	0.00
F005	0.00		

DETAILED ORPHAN LISTING

Site	Database(s)	EDR ID Number EPA ID Number
USNASA BOEING SSFL AREA I I (Continued)		1000273243
Violation Status: Violations exist		
Regulation Violated:	Not reported	
Area of Violation:	TSD-FINANCIAL RESPONSIBILITY REQUIREMENTS	
Date Violation Determined:	06/19/1992	
Actual Date Achieved Compliance:	30-APR-93	
Regulation Violated:	Not reported	
Area of Violation:	TSD-CONTAINERS REQUIREMENTS	
Date Violation Determined:	11/19/1991	
Actual Date Achieved Compliance:	19-NOV-91	
Regulation Violated:	Not reported	
Area of Violation:	TSD-GOUNDWATER MONITORING REQUIREMENTS	
Date Violation Determined:	12/10/1990	
Actual Date Achieved Compliance:	30-APR-93	
Enforcement Action:	WRITTEN INFORMAL	
Enforcement Action Date:	03/11/1991	
Penalty Type:	Not reported	
Regulation Violated:	Not reported	
Area of Violation:	TSD-LAND BAN REQUIREMENTS	
Date Violation Determined:	01/04/1990	
Actual Date Achieved Compliance:	30-APR-93	
Enforcement Action:	WRITTEN INFORMAL	
Enforcement Action Date:	01/31/1990	
Penalty Type:	Not reported	
Regulation Violated:	Not reported	
Area of Violation:	GENERATOR-LAND BAN REQUIREMENTS	
Date Violation Determined:	01/04/1990	
Actual Date Achieved Compliance:	30-APR-93	
Enforcement Action:	WRITTEN INFORMAL	
Enforcement Action Date:	01/31/1990	
Penalty Type:	Not reported	
Regulation Violated:	Not reported	
Area of Violation:	TSD-MANIFEST REQUIREMENTS	
Date Violation Determined:	01/04/1990	
Actual Date Achieved Compliance:	30-APR-93	
Enforcement Action:	WRITTEN INFORMAL	
Enforcement Action Date:	01/31/1990	
Penalty Type:	Not reported	
Regulation Violated:	Not reported	
Area of Violation:	TSD-OTHER REQUIREMENTS	
Date Violation Determined:	01/04/1990	
Actual Date Achieved Compliance:	30-APR-93	
Enforcement Action:	WRITTEN INFORMAL	
Enforcement Action Date:	01/31/1990	
Penalty Type:	Not reported	
Regulation Violated:	Not reported	
Area of Violation:	TSD-OTHER REQUIREMENTS	
Date Violation Determined:	03/29/1988	
Actual Date Achieved Compliance:	Not reported	
Enforcement Action:	EPA TO STATE ADMINISTRATIVE REFERRAL	
Enforcement Action Date:	06/07/1988	

DETAILED ORPHAN LISTING

Site _____ Database(s) _____ EDR ID Number
 EPA ID Number

USNASA BOEING SSFL AREA I I (Continued)

1000273243

Penalty Type: Not reported
 Regulation Violated: Not reported
 Area of Violation: TSD-GOUNDWATER MONITORING REQUIREMENTS
 Date Violation Determined: 08/31/1987
 Actual Date Achieved Compliance: Not reported
 Regulation Violated: Not reported
 Area of Violation: TSD-OTHER REQUIREMENTS
 Date Violation Determined: 10/31/1986
 Actual Date Achieved Compliance: 18-AUG-87
 Enforcement Action: EPA TO STATE ADMINISTRATIVE REFERRAL
 Enforcement Action Date: 04/22/1987
 Penalty Type: Not reported
 Enforcement Action: WRITTEN INFORMAL
 Enforcement Action Date: 07/14/1987
 Penalty Type: Not reported

There are 10 violation record(s) reported at this site:

<u>Evaluation</u>	<u>Area of Violation</u>	<u>Date of Compliance</u>
Financial Record Review	TSD-FINANCIAL RESPONSIBILITY REQUIREMENTS	30-APR-93
Compliance Evaluation Inspection	TSD-CONTAINERS REQUIREMENTS	19-NOV-91
Compliance GW Monitoring Evaluation	TSD-GOUNDWATER MONITORING REQUIREMENTS	30-APR-93
Compliance Evaluation Inspection	TSD-LAND BAN REQUIREMENTS	30-APR-93
	GENERATOR-LAND BAN REQUIREMENTS	30-APR-93
	TSD-MANIFEST REQUIREMENTS	30-APR-93
	TSD-OTHER REQUIREMENTS	30-APR-93
Compliance Evaluation Inspection	TSD-OTHER REQUIREMENTS	
Compliance GW Monitoring Evaluation	TSD-GOUNDWATER MONITORING REQUIREMENTS	
Compliance Evaluation Inspection	TSD-OTHER REQUIREMENTS	18-AUG-87

CERCLIS Classification Data:

Site Incident Category: Not reported Federal Facility: Federal Facility
 Non NPL Status: Other Cleanup Activity: Federal Facility-Lead Cleanup
 Ownership Status: Federally Owned NPL Status: Not on the NPL

CERCLIS Assessment History:

Assessment: DISCOVERY Completed: 08/01/1980
 Assessment: SITE INSPECTION Completed: 09/08/1989
 Assessment: PRELIMINARY ASSESSMENT Completed: 09/08/1989
 Assessment: SITE INSPECTION Completed: 03/29/1994

CERCLIS Site Status:

Low

CERCLIS Alias Name(s):

ROCKWELL INTL-ROCKETDYNE DIV(NASA)

FINDS:

Other Pertinent Environmental Activity Identified at Site:

AIRS Facility System (AIRS/AFS)
 Biennial Reporting System (BRS)
 Comprehensive Environmental Response, Compensation and Liability Information System (CERCLIS)
 Facility Registry System (FRS)
 PCB Handler Activity Data System (PADS)
 Permit Compliance System (PCS)
 Resource Conservation and Recovery Act Information system (RCRAINFO)
 Toxic Chemical Release Inventory System (TRIS)

DETAILED ORPHAN LISTING

Site	Database(s)	EDR ID Number EPA ID Number
------	-------------	--------------------------------

USNASA BOEING SSFL AREA II (Continued)		1000273243
--	--	------------

CORRACTS Data:

EPA Id: CA1800090010
 Region: 9
 State: Not reported
 Area Name: ENTIRE FACILITY
 Original Scheduled Date: Not reported
 New Scheduled Date: Not reported
 Actual Date: 10/14/1994
 Corrective Action: CA075HI - CA Prioritization, Facility or areawas assigned a high corrective action priority

EPA Id: CA1800090010
 Region: 9
 State: Not reported
 Area Name: ENTIRE FACILITY
 Original Scheduled Date: Not reported
 New Scheduled Date: Not reported
 Actual Date: 09/08/1989
 Corrective Action: CA075HI - CA Prioritization, Facility or areawas assigned a high corrective action priority

EPA Id: CA1800090010
 Region: 9
 State: Not reported
 Area Name: ENTIRE FACILITY
 Original Scheduled Date: Not reported
 New Scheduled Date: Not reported
 Actual Date: 11/12/1992
 Corrective Action: CA100 - RFI Imposition

EPA Id: CA1800090010
 Region: 9
 State: Not reported
 Area Name: ENTIRE FACILITY
 Original Scheduled Date: 12/30/1996
 New Scheduled Date: Not reported
 Actual Date: 10/31/1996
 Corrective Action: CA150 - RFI Workplan Approved

EPA Id: CA1800090010
 Region: 9
 State: Not reported
 Area Name: ENTIRE FACILITY
 Original Scheduled Date: Not reported
 New Scheduled Date: Not reported
 Actual Date: 06/30/1994
 Corrective Action: CA150 - RFI Workplan Approved

The CORRACTS database contains 7 additional records for this site.

Please contact your EDR Account Executive for more information.

CERCLIS-NFRAP Assessment History:

Assessment:	DISCOVERY	Completed:	08/01/1980
Assessment:	PRELIMINARY ASSESSMENT	Completed:	11/01/1987
Assessment:	SITE INSPECTION	Completed:	09/08/1989

DETAILED ORPHAN LISTING

Site	Database(s)	EDR ID Number EPA ID Number
USNASA BOEING SSFL AREA 11 (Continued)		1000273243
CERCLIS-NFRAP Alias Name(s): ROCKWELL INTL ENERGY SYSTEMS GROUP		

EPA Waste Codes Addendum

Code	Description
D001	IGNITABLE HAZARDOUS WASTES ARE THOSE WASTES WHICH HAVE A FLASHPOINT OF LESS THAN 140 DEGREES FAHRENHEIT AS DETERMINED BY A PENSKEY-MARTENS CLOSED CUP FLASH POINT TESTER. ANOTHER METHOD OF DETERMINING THE FLASH POINT OF A WASTE IS TO REVIEW THE MATERIAL SAFETY DATA SHEET, WHICH CAN BE OBTAINED FROM THE MANUFACTURER OR DISTRIBUTOR OF THE MATERIAL. LACQUER THINNER IS AN EXAMPLE OF A COMMONLY USED SOLVENT WHICH WOULD BE CONSIDERED AS IGNITABLE HAZARDOUS WASTE.
D002	A WASTE WHICH HAS A PH OF LESS THAN 2 OR GREATER THAN 12.5 IS CONSIDERED TO BE A CORROSIVE HAZARDOUS WASTE. SODIUM HYDROXIDE, A CAUSTIC SOLUTION WITH A HIGH PH, IS OFTEN USED BY INDUSTRIES TO CLEAN OR DEGREASE PARTS. HYDROCHLORIC ACID, A SOLUTION WITH A LOW PH, IS USED BY MANY INDUSTRIES TO CLEAN METAL PARTS PRIOR TO PAINTING. WHEN THESE CAUSTIC OR ACID SOLUTIONS BECOME CONTAMINATED AND MUST BE DISPOSED, THE WASTE WOULD BE A CORROSIVE HAZARDOUS WASTE.
D003	A MATERIAL IS CONSIDERED TO BE A REACTIVE HAZARDOUS WASTE IF IT IS NORMALLY UNSTABLE, REACTS VIOLENTLY WITH WATER, GENERATES TOXIC GASES WHEN EXPOSED TO WATER OR CORROSIVE MATERIALS, OR IF IT IS CAPABLE OF DETONATION OR EXPLOSION WHEN EXPOSED TO HEAT OR A FLAME. ONE EXAMPLE OF SUCH WASTE WOULD BY WASTE GUNPOWDER.
D005	BARIUM
D006	CADMIUM
D007	CHROMIUM
D008	LEAD
D009	MERCURY
D011	SILVER
D018	BENZENE
D019	CARBON TETRACHLORIDE
D022	CHLOROFORM
D028	1,2-DICHLOROETHANE
D035	METHYL ETHYL KETONE
D039	TETRACHLOROETHYLENE
F001	THE FOLLOWING SPENT HALOGENATED SOLVENTS USED IN DEGREASING: TETRACHLOROETHYLENE, TRICHLOROETHYLENE, METHYLENE CHLORIDE, 1,1,1-TRICHLOROETHANE, CARBON TETRACHLORIDE, AND CHLORINATED FLUOROCARBONS; ALL SPENT SOLVENT MIXTURES/BLENDS USED IN DEGREASING CONTAINING, BEFORE USE, A TOTAL OF TEN PERCENT OR MORE (BY VOLUME) OF ONE OR MORE OF THE ABOVE HALOGENATED SOLVENTS OR THOSE SOLVENTS LISTED IN F002, F004, AND F005, AND

EPA Waste Codes Addendum

Code	Description
	STILL BOTTOMS FROM THE RECOVERY OF THESE SPENT SOLVENTS AND SPENT SOLVENT MIXTURES.
F002	THE FOLLOWING SPENT HALOGENATED SOLVENTS: TETRACHLOROETHYLENE, METHYLENE CHLORIDE, TRICHLOROETHYLENE, 1,1,1-TRICHLOROETHANE, CHLOROBENZENE, 1,1,2-TRICHLORO-1,2,2-TRIFLUOROETHANE, ORTHO-DICHLOROBENZENE, TRICHLOROFLUOROMETHANE, AND 1,1,2-TRICHLOROETHANE; ALL SPENT SOLVENT MIXTURES/BLENDS CONTAINING, BEFORE USE, A TOTAL OF TEN PERCENT OR MORE (BY VOLUME) OF ONE OR MORE OF THE ABOVE HALOGENATED SOLVENTS OR THOSE LISTED IN F001, F004, OR F005, AND STILL BOTTOMS FROM THE RECOVERY OF THESE SPENT SOLVENTS AND SPENT SOLVENT MIXTURES.
F003	THE FOLLOWING SPENT NON-HALOGENATED SOLVENTS: XYLENE, ACETONE, ETHYL ACETATE, ETHYL BENZENE, ETHYL ETHER, METHYL ISOBUTYL KETONE, N-BUTYL ALCOHOL, CYCLOHEXANONE, AND METHANOL; ALL SPENT SOLVENT MIXTURES/BLENDS CONTAINING, BEFORE USE, ONLY THE ABOVE SPENT NON-HALOGENATED SOLVENTS; AND ALL SPENT SOLVENT MIXTURES/BLENDS CONTAINING, BEFORE USE, ONE OR MORE OF THE ABOVE NON-HALOGENATED SOLVENTS, AND, A TOTAL OF TEN PERCENT OR MORE (BY VOLUME) OF ONE OR MORE OF THOSE SOLVENTS LISTED IN F001, F002, F004, AND F005, AND STILL BOTTOMS FROM THE RECOVERY OF THESE SPENT SOLVENTS AND SPENT SOLVENT MIXTURES.
F005	THE FOLLOWING SPENT NON-HALOGENATED SOLVENTS: TOLUENE, METHYL ETHYL KETONE, CARBON DISULFIDE, ISOBUTANOL, PYRIDINE, BENZENE, 2-ETHOXYETHANOL, AND 2-NITROPROPANE; ALL SPENT SOLVENT MIXTURES/BLENDS CONTAINING, BEFORE USE, A TOTAL OF TEN PERCENT OR MORE (BY VOLUME) OF ONE OR MORE OF THE ABOVE NON-HALOGENATED SOLVENTS OR THOSE SOLVENTS LISTED IN F001, F002, OR F004; AND STILL BOTTOMS FROM THE RECOVERY OF THESE SPENT SOLVENTS AND SPENT SOLVENT MIXTURES.
F006	WASTEWATER TREATMENT SLUDGES FROM ELECTROPLATING OPERATIONS EXCEPT FROM THE FOLLOWING PROCESSES: (1) SULFURIC ACID ANODIZING OF ALUMINUM; (2) TIN PLATING ON CARBON STEEL; (3) ZINC PLATING (SEGREGATED BASIS) ON CARBON STEEL; (4) ALUMINUM OR ZINC-ALUMINUM PLATING ON CARBON STEEL; (5) CLEANING/STRIPPING ASSOCIATED WITH TIN, ZINC AND ALUMINUM PLATING ON CARBON STEEL; AND (6) CHEMICAL ETCHING AND MILLING OF ALUMINUM.
P012	ARSENIC OXIDE AS2O3
P012	ARSENIC TRIOXIDE
P030	CYANIDES (SOLUBLE CYANIDE SALTS), NOT OTHERWISE SPECIFIED
P068	HYDRAZINE, METHYL-
P068	METHYL HYDRAZINE
P078	NITROGEN DIOXIDE
P078	NITROGEN OXIDE NO2
P098	POTASSIUM CYANIDE
P098	POTASSIUM CYANIDE K(CN)

EPA Waste Codes Addendum

Code	Description
U002	ACETONE (I)
U002	2-PROPANONE (I)
U006	ACETYL CHLORIDE (C,R,T)
U007	ACRYLAMIDE
U007	2-PROPENAMIDE
U095	[1,1'-BIPHENYL]-4,4'-DIAMINE, 3,3'-DIMETHYL-
U095	3,3'-DIMETHYLBENZIDINE
U117	ETHANE, 1,1'-OXYBIS-(I)
U117	ETHYL ETHER (I)
U120	FLUORANTHENE
U123	FORMIC ACID (C,T)
U125	2-FURANCARBOXALDEHYDE (I)
U125	FURFURAL (I)
U128	1,3-BUTADIENE, 1,1,2,3,4,4-HEXACHLORO-
U128	HEXACHLOROBUTADIENE
U134	HYDROFLUORIC ACID (C,T)
U134	HYDROGEN FLUORIDE (C,T)
U159	2-BUTANONE (I,T)
U159	METHYL ETHYL KETONE (MEK) (I,T)
U188	PHENOL
U196	PYRIDINE

GOVERNMENT RECORDS SEARCHED / DATA CURRENCY TRACKING

To maintain currency of the following federal and state databases, EDR contacts the appropriate governmental agency on a monthly or quarterly basis, as required.

Elapsed ASTM days: Provides confirmation that this EDR report meets or exceeds the 90-day updating requirement of the ASTM standard.

FEDERAL ASTM STANDARD RECORDS

NPL: National Priority List

Source: EPA

Telephone: N/A

National Priorities List (Superfund). The NPL is a subset of CERCLIS and identifies over 1,200 sites for priority cleanup under the Superfund Program. NPL sites may encompass relatively large areas. As such, EDR provides polygon coverage for over 1,000 NPL site boundaries produced by EPA's Environmental Photographic Interpretation Center (EPIC) and regional EPA offices.

Date of Government Version: 01/29/02

Date Made Active at EDR: 02/25/02

Database Release Frequency: Semi-Annually

Date of Data Arrival at EDR: 02/04/02

Elapsed ASTM days: 21

Date of Last EDR Contact: 05/06/02

NPL Site Boundaries

Sources:

EPA's Environmental Photographic Interpretation Center (EPIC)

Telephone: 202-564-7333

EPA Region 1

Telephone 617-918-1143

EPA Region 3

Telephone 215-814-5418

EPA Region 4

Telephone 404-562-8033

EPA Region 6

Telephone: 214-655-6659

EPA Region 8

Telephone: 303-312-6774

Proposed NPL: Proposed National Priority List Sites

Source: EPA

Telephone: N/A

Date of Government Version: 01/17/02

Date Made Active at EDR: 02/25/02

Database Release Frequency: Semi-Annually

Date of Data Arrival at EDR: 02/04/02

Elapsed ASTM days: 21

Date of Last EDR Contact: 05/06/02

CERCLIS: Comprehensive Environmental Response, Compensation, and Liability Information System

Source: EPA

Telephone: 703-413-0223

CERCLIS contains data on potentially hazardous waste sites that have been reported to the USEPA by states, municipalities, private companies and private persons, pursuant to Section 103 of the Comprehensive Environmental Response, Compensation, and Liability Act (CERCLA). CERCLIS contains sites which are either proposed to or on the National Priorities List (NPL) and sites which are in the screening and assessment phase for possible inclusion on the NPL.

Date of Government Version: 11/21/01

Date Made Active at EDR: 02/04/02

Database Release Frequency: Quarterly

Date of Data Arrival at EDR: 12/26/01

Elapsed ASTM days: 40

Date of Last EDR Contact: 03/25/02

CERCLIS-NFRAP: CERCLIS No Further Remedial Action Planned

Source: EPA

Telephone: 703-413-0223

As of February 1995, CERCLIS sites designated "No Further Remedial Action Planned" (NFRAP) have been removed from CERCLIS. NFRAP sites may be sites where, following an initial investigation, no contamination was found, contamination was removed quickly without the need for the site to be placed on the NPL, or the contamination was not serious enough to require Federal Superfund action or NPL consideration. EPA has removed approximately 25,000 NFRAP sites to lift the unintended barriers to the redevelopment of these properties and has archived them as historical records so EPA does not needlessly repeat the investigations in the future. This policy change is part of the EPA's Brownfields Redevelopment Program to help cities, states, private investors and affected citizens to promote economic redevelopment of unproductive urban sites.

GOVERNMENT RECORDS SEARCHED / DATA CURRENCY TRACKING

Date of Government Version: 11/21/01
Date Made Active at EDR: 02/04/02
Database Release Frequency: Quarterly

Date of Data Arrival at EDR: 12/26/01
Elapsed ASTM days: 40
Date of Last EDR Contact: 03/25/02

CORRACTS: Corrective Action Report

Source: EPA
Telephone: 800-424-9346

CORRACTS identifies hazardous waste handlers with RCRA corrective action activity.

Date of Government Version: 11/14/01
Date Made Active at EDR: 01/14/02
Database Release Frequency: Semi-Annually

Date of Data Arrival at EDR: 11/14/01
Elapsed ASTM days: 61
Date of Last EDR Contact: 03/11/02

RCRIS: Resource Conservation and Recovery Information System

Source: EPA/NTIS
Telephone: 800-424-9346

Resource Conservation and Recovery Information System. RCRIS includes selective information on sites which generate, transport, store, treat and/or dispose of hazardous waste as defined by the Resource Conservation and Recovery Act (RCRA).

Date of Government Version: 12/01/01
Date Made Active at EDR: 04/08/02
Database Release Frequency: Varies

Date of Data Arrival at EDR: 02/04/02
Elapsed ASTM days: 63
Date of Last EDR Contact: 03/04/02

ERNS: Emergency Response Notification System

Source: EPA/NTIS
Telephone: 202-260-2342

Emergency Response Notification System. ERNS records and stores information on reported releases of oil and hazardous substances.

Date of Government Version: 08/08/00
Date Made Active at EDR: 09/06/00
Database Release Frequency: Varies

Date of Data Arrival at EDR: 08/11/00
Elapsed ASTM days: 26
Date of Last EDR Contact: 04/29/02

FEDERAL ASTM SUPPLEMENTAL RECORDS

BRS: Biennial Reporting System

Source: EPA/NTIS
Telephone: 800-424-9346

The Biennial Reporting System is a national system administered by the EPA that collects data on the generation and management of hazardous waste. BRS captures detailed data from two groups: Large Quantity Generators (LQG) and Treatment, Storage, and Disposal Facilities.

Date of Government Version: 12/31/99
Database Release Frequency: Biennially

Date of Last EDR Contact: 03/18/02
Date of Next Scheduled EDR Contact: 06/17/02

CONSENT: Superfund (CERCLA) Consent Decrees

Source: EPA Regional Offices
Telephone: Varies

Major legal settlements that establish responsibility and standards for cleanup at NPL (Superfund) sites. Released periodically by United States District Courts after settlement by parties to litigation matters.

Date of Government Version: N/A
Database Release Frequency: Varies

Date of Last EDR Contact: N/A
Date of Next Scheduled EDR Contact: N/A

ROD: Records Of Decision

Source: EPA
Telephone: 703-416-0223

Record of Decision. ROD documents mandate a permanent remedy at an NPL (Superfund) site containing technical and health information to aid in the cleanup.

GOVERNMENT RECORDS SEARCHED / DATA CURRENCY TRACKING

Date of Government Version: 09/30/00
Database Release Frequency: Annually

Date of Last EDR Contact: 04/09/02
Date of Next Scheduled EDR Contact: 07/08/02

DELISTED NPL: National Priority List Deletions

Source: EPA
Telephone: N/A

The National Oil and Hazardous Substances Pollution Contingency Plan (NCP) establishes the criteria that the EPA uses to delete sites from the NPL. In accordance with 40 CFR 300.425.(e), sites may be deleted from the NPL where no further response is appropriate.

Date of Government Version: 01/29/02
Database Release Frequency: Quarterly

Date of Last EDR Contact: 05/06/02
Date of Next Scheduled EDR Contact: 08/05/02

FINDS: Facility Index System/Facility Identification Initiative Program Summary Report

Source: EPA
Telephone: N/A

Facility Index System. FINDS contains both facility information and 'pointers' to other sources that contain more detail. EDR includes the following FINDS databases in this report: PCS (Permit Compliance System), AIRS (Aerometric Information Retrieval System), DOCKET (Enforcement Docket used to manage and track information on civil judicial enforcement cases for all environmental statutes), FURS (Federal Underground Injection Control), C-DOCKET (Criminal Docket System used to track criminal enforcement actions for all environmental statutes), FFIS (Federal Facilities Information System), STATE (State Environmental Laws and Statutes), and PADS (PCB Activity Data System).

Date of Government Version: 10/29/01
Database Release Frequency: Quarterly

Date of Last EDR Contact: 04/08/02
Date of Next Scheduled EDR Contact: 07/08/02

HMIRS: Hazardous Materials Information Reporting System

Source: U.S. Department of Transportation
Telephone: 202-366-4526

Hazardous Materials Incident Report System. HMIRS contains hazardous material spill incidents reported to DOT.

Date of Government Version: 09/30/01
Database Release Frequency: Annually

Date of Last EDR Contact: 04/22/02
Date of Next Scheduled EDR Contact: 07/22/02

MLTS: Material Licensing Tracking System

Source: Nuclear Regulatory Commission
Telephone: 301-415-7169

MLTS is maintained by the Nuclear Regulatory Commission and contains a list of approximately 8,100 sites which possess or use radioactive materials and which are subject to NRC licensing requirements. To maintain currency, EDR contacts the Agency on a quarterly basis.

Date of Government Version: 02/14/02
Database Release Frequency: Quarterly

Date of Last EDR Contact: 04/08/02
Date of Next Scheduled EDR Contact: 07/08/02

MINES: Mines Master Index File

Source: Department of Labor, Mine Safety and Health Administration
Telephone: 303-231-5959

Date of Government Version: 12/14/01
Database Release Frequency: Semi-Annually

Date of Last EDR Contact: 04/01/02
Date of Next Scheduled EDR Contact: 07/01/02

NPL LIENS: Federal Superfund Liens

Source: EPA
Telephone: 205-564-4267

Federal Superfund Liens. Under the authority granted the USEPA by the Comprehensive Environmental Response, Compensation and Liability Act (CERCLA) of 1980, the USEPA has the authority to file liens against real property in order to recover remedial action expenditures or when the property owner receives notification of potential liability. USEPA compiles a listing of filed notices of Superfund Liens.

GOVERNMENT RECORDS SEARCHED / DATA CURRENCY TRACKING

Date of Government Version: 10/15/91
Database Release Frequency: No Update Planned

Date of Last EDR Contact: 02/26/02
Date of Next Scheduled EDR Contact: 05/27/02

PADS: PCB Activity Database System

Source: EPA

Telephone: 202-260-3936

PCB Activity Database. PADS Identifies generators, transporters, commercial storers and/or brokers and disposers of PCB's who are required to notify the EPA of such activities.

Date of Government Version: 12/01/01
Database Release Frequency: Annually

Date of Last EDR Contact: 05/14/02
Date of Next Scheduled EDR Contact: 08/12/02

RAATS: RCRA Administrative Action Tracking System

Source: EPA

Telephone: 202-564-4104

RCRA Administration Action Tracking System. RAATS contains records based on enforcement actions issued under RCRA pertaining to major violators and includes administrative and civil actions brought by the EPA. For administration actions after September 30, 1995, data entry in the RAATS database was discontinued. EPA will retain a copy of the database for historical records. It was necessary to terminate RAATS because a decrease in agency resources made it impossible to continue to update the information contained in the database.

Date of Government Version: 04/17/95
Database Release Frequency: No Update Planned

Date of Last EDR Contact: 03/11/02
Date of Next Scheduled EDR Contact: 06/10/02

TRIS: Toxic Chemical Release Inventory System

Source: EPA

Telephone: 202-260-1531

Toxic Release Inventory System. TRIS identifies facilities which release toxic chemicals to the air, water and land in reportable quantities under SARA Title III Section 313.

Date of Government Version: 12/31/99
Database Release Frequency: Annually

Date of Last EDR Contact: 03/25/02
Date of Next Scheduled EDR Contact: 06/24/02

TSCA: Toxic Substances Control Act

Source: EPA

Telephone: 202-260-5521

Toxic Substances Control Act. TSCA identifies manufacturers and importers of chemical substances included on the TSCA Chemical Substance Inventory list. It includes data on the production volume of these substances by plant site.

Date of Government Version: 12/31/98
Database Release Frequency: Every 4 Years

Date of Last EDR Contact: 03/11/02
Date of Next Scheduled EDR Contact: 06/10/02

FTTS: FIFRA/ TSCA Tracking System - FIFRA (Federal Insecticide, Fungicide, & Rodenticide Act)/TSCA (Toxic Substances Control Act)

Source: EPA/Office of Prevention, Pesticides and Toxic Substances

Telephone: 202-564-2501

FTTS tracks administrative cases and pesticide enforcement actions and compliance activities related to FIFRA, TSCA and EPCRA (Emergency Planning and Community Right-to-Know Act). To maintain currency, EDR contacts the Agency on a quarterly basis.

Date of Government Version: 01/11/02
Database Release Frequency: Quarterly

Date of Last EDR Contact: 03/25/02
Date of Next Scheduled EDR Contact: 06/24/02

FTTS INSP: FIFRA/ TSCA Tracking System - FIFRA (Federal Insecticide, Fungicide, & Rodenticide Act)/TSCA (Toxic Substances Control Act)

Source: EPA

Telephone: 202-564-2501

Date of Government Version: 01/14/02
Database Release Frequency: Quarterly

Date of Last EDR Contact: 03/25/02
Date of Next Scheduled EDR Contact: 06/24/02

GOVERNMENT RECORDS SEARCHED / DATA CURRENCY TRACKING

STATE OF CALIFORNIA ASTM STANDARD RECORDS

AWP: Annual Workplan Sites

Source: California Environmental Protection Agency
Telephone: 916-323-3400

Known Hazardous Waste Sites. California DTSC's Annual Workplan (AWP), formerly BEP, identifies known hazardous substance sites targeted for cleanup.

Date of Government Version: 11/08/00
Date Made Active at EDR: 03/02/01
Database Release Frequency: Annually

Date of Data Arrival at EDR: 01/31/01
Elapsed ASTM days: 30
Date of Last EDR Contact: 04/12/02

CAL-SITES: Calsites Database

Source: Department of Toxic Substance Control
Telephone: 916-323-3400

The Calsites database contains potential or confirmed hazardous substance release properties. In 1996, California EPA reevaluated and significantly reduced the number of sites in the Calsites database.

Date of Government Version: 10/01/00
Date Made Active at EDR: 11/22/00
Database Release Frequency: Quarterly

Date of Data Arrival at EDR: 10/30/00
Elapsed ASTM days: 23
Date of Last EDR Contact: 04/12/02

CHMIRS: California Hazardous Material Incident Report System

Source: Office of Emergency Services
Telephone: 916-845-8400

California Hazardous Material Incident Reporting System. CHMIRS contains information on reported hazardous material incidents (accidental releases or spills).

Date of Government Version: 12/31/94
Date Made Active at EDR: 04/24/95
Database Release Frequency: No Update Planned

Date of Data Arrival at EDR: 03/13/95
Elapsed ASTM days: 42
Date of Last EDR Contact: 03/01/02

CORTESE: "Cortese" Hazardous Waste & Substances Sites List

Source: CAL EPA/Office of Emergency Information
Telephone: 916-445-6532

The sites for the list are designated by the State Water Resource Control Board (LUST), the Integrated Waste Board (SWF/LS), and the Department of Toxic Substances Control (Cal-Sites).

Date of Government Version: 04/01/01
Date Made Active at EDR: 07/26/01
Database Release Frequency: Varies

Date of Data Arrival at EDR: 05/29/01
Elapsed ASTM days: 58
Date of Last EDR Contact: 04/30/02

NOTIFY 65: Proposition 65 Records

Source: State Water Resources Control Board
Telephone: 916-445-3846

Proposition 65 Notification Records. NOTIFY 65 contains facility notifications about any release which could impact drinking water and thereby expose the public to a potential health risk.

Date of Government Version: 10/21/93
Date Made Active at EDR: 11/19/93
Database Release Frequency: No Update Planned

Date of Data Arrival at EDR: 11/01/93
Elapsed ASTM days: 18
Date of Last EDR Contact: 04/22/02

TOXIC PITS: Toxic Pits Cleanup Act Sites

Source: State Water Resources Control Board
Telephone: 916-227-4364

Toxic PITS Cleanup Act Sites. TOXIC PITS identifies sites suspected of containing hazardous substances where cleanup has not yet been completed.

Date of Government Version: 07/01/95
Date Made Active at EDR: 09/26/95
Database Release Frequency: No Update Planned

Date of Data Arrival at EDR: 08/30/95
Elapsed ASTM days: 27
Date of Last EDR Contact: 05/06/02

GOVERNMENT RECORDS SEARCHED / DATA CURRENCY TRACKING

SWF/LF (SWIS): Solid Waste Information System

Source: Integrated Waste Management Board

Telephone: 916-341-6320

Active, Closed and Inactive Landfills. SWF/LF records typically contain an inventory of solid waste disposal facilities or landfills. These may be active or inactive facilities or open dumps that failed to meet RCRA Section 4004 criteria for solid waste landfills or disposal sites.

Date of Government Version: 03/15/02

Date Made Active at EDR: 04/16/02

Database Release Frequency: Quarterly

Date of Data Arrival at EDR: 03/18/02

Elapsed ASTM days: 29

Date of Last EDR Contact: 03/18/02

WMUDS/SWAT: Waste Management Unit Database

Source: State Water Resources Control Board

Telephone: 916-227-4448

Waste Management Unit Database System. WMUDS is used by the State Water Resources Control Board staff and the Regional Water Quality Control Boards for program tracking and inventory of waste management units. WMUDS is composed of the following databases: Facility Information, Scheduled Inspections Information, Waste Management Unit Information, SWAT Program Information, SWAT Report Summary Information, SWAT Report Summary Data, Chapter 15 (formerly Subchapter 15) Information, Chapter 15 Monitoring Parameters, TPCA Program Information, RCRA Program Information, Closure Information, and Interested Parties Information.

Date of Government Version: 04/01/00

Date Made Active at EDR: 05/10/00

Database Release Frequency: Quarterly

Date of Data Arrival at EDR: 04/10/00

Elapsed ASTM days: 30

Date of Last EDR Contact: 03/12/02

LUST: Leaking Underground Storage Tank Information System

Source: State Water Resources Control Board

Telephone: 916-341-5740

Leaking Underground Storage Tank Incident Reports. LUST records contain an inventory of reported leaking underground storage tank incidents. Not all states maintain these records, and the information stored varies by state.

Date of Government Version: 01/17/02

Date Made Active at EDR: 02/12/02

Database Release Frequency: Quarterly

Date of Data Arrival at EDR: 01/21/02

Elapsed ASTM days: 22

Date of Last EDR Contact: 04/12/02

CA BOND EXP. PLAN: Bond Expenditure Plan

Source: Department of Health Services

Telephone: 916-255-2118

Department of Health Services developed a site-specific expenditure plan as the basis for an appropriation of Hazardous Substance Cleanup Bond Act funds. It is not updated.

Date of Government Version: 01/01/89

Date Made Active at EDR: 08/02/94

Database Release Frequency: No Update Planned

Date of Data Arrival at EDR: 07/27/94

Elapsed ASTM days: 6

Date of Last EDR Contact: 05/31/94

CA UST:

UST: Active UST Facilities

Source: SWRCB

Telephone: 916-341-5700

Active UST facilities gathered from the local regulatory agencies

Date of Government Version: 01/17/02

Date Made Active at EDR: 02/12/02

Database Release Frequency: Semi-Annually

Date of Data Arrival at EDR: 01/21/02

Elapsed ASTM days: 22

Date of Last EDR Contact: 04/16/02

CA FID UST: Facility Inventory Database

Source: California Environmental Protection Agency

Telephone: 916-445-6532

The Facility Inventory Database (FID) contains a historical listing of active and inactive underground storage tank locations from the State Water Resource Control Board. Refer to local/county source for current data.

GOVERNMENT RECORDS SEARCHED / DATA CURRENCY TRACKING

Date of Government Version: 10/31/94
Date Made Active at EDR: 09/29/95
Database Release Frequency: No Update Planned

Date of Data Arrival at EDR: 09/05/95
Elapsed ASTM days: 24
Date of Last EDR Contact: 12/28/98

HIST UST: Hazardous Substance Storage Container Database

Source: State Water Resources Control Board
Telephone: 916-341-5700

The Hazardous Substance Storage Container Database is a historical listing of UST sites. Refer to local/county source for current data.

Date of Government Version: 10/15/90
Date Made Active at EDR: 02/12/91
Database Release Frequency: No Update Planned

Date of Data Arrival at EDR: 01/25/91
Elapsed ASTM days: 18
Date of Last EDR Contact: 07/26/01

STATE OF CALIFORNIA ASTM SUPPLEMENTAL RECORDS

AST: Aboveground Petroleum Storage Tank Facilities

Source: State Water Resources Control Board
Telephone: 916-227-4382

Registered Aboveground Storage Tanks.

Date of Government Version: 02/27/02
Database Release Frequency: Quarterly

Date of Last EDR Contact: 05/06/02
Date of Next Scheduled EDR Contact: 08/05/02

CLEANERS: Cleaner Facilities

Source: Department of Toxic Substance Control
Telephone: 916-225-0873

A list of drycleaner related facilities that have EPA ID numbers. These are facilities with certain SIC codes: power laundries, family and commercial; garment pressing and cleaner's agents; linen supply; coin-operated laundries and cleaning; drycleaning plants, except rugs; carpet and upholster cleaning; industrial launderers; laundry and garment services.

Date of Government Version: 03/18/02
Database Release Frequency: Annually

Date of Last EDR Contact: 04/08/02
Date of Next Scheduled EDR Contact: 07/08/02

CA WDS: Waste Discharge System

Source: State Water Resources Control Board
Telephone: 916-657-1571

Sites which have been issued waste discharge requirements.

Date of Government Version: 03/18/02
Database Release Frequency: Quarterly

Date of Last EDR Contact: 03/19/02
Date of Next Scheduled EDR Contact: 06/24/02

DEED: List of Deed Restrictions

Source: Department of Toxic Substances Control
Telephone: 916-323-3400

The use of recorded land use restrictions is one of the methods the DTSC uses to protect the public from unsafe exposures to hazardous substances and wastes.

Date of Government Version: 02/11/02
Database Release Frequency: Semi-Annually

Date of Last EDR Contact: 04/11/02
Date of Next Scheduled EDR Contact: 07/08/02

HAZNET: Hazardous Waste Information System

Source: California Environmental Protection Agency
Telephone: 916-255-1136

Facility and Manifest Data. The data is extracted from the copies of hazardous waste manifests received each year by the DTSC. The annual volume of manifests is typically 700,000 - 1,000,000 annually, representing approximately 350,000 - 500,000 shipments. Data are from the manifests submitted without correction, and therefore many contain some invalid values for data elements such as generator ID, TSD ID, waste category, and disposal method.

GOVERNMENT RECORDS SEARCHED / DATA CURRENCY TRACKING

Date of Government Version: 12/31/00
Database Release Frequency: Annually

Date of Last EDR Contact: 05/16/02
Date of Next Scheduled EDR Contact: 08/12/02

LOCAL RECORDS

ALAMEDA COUNTY:

Local Oversight Program Listing of UGT Cleanup Sites
Source: Alameda County Environmental Health Services
Telephone: 510-567-6700

Date of Government Version: 07/01/01
Database Release Frequency: Semi-Annually

Date of Last EDR Contact: 05/01/02
Date of Next Scheduled EDR Contact: 07/29/02

Underground Tanks

Source: Alameda County Environmental Health Services
Telephone: 510-567-6700

Date of Government Version: 12/01/00
Database Release Frequency: Semi-Annually

Date of Last EDR Contact: 05/01/02
Date of Next Scheduled EDR Contact: 07/29/02

CONTRA COSTA COUNTY:

Site List

Source: Contra Costa Health Services Department
Telephone: 925-646-2286

List includes sites from the underground tank, hazardous waste generator and business plan/2185 programs.

Date of Government Version: 09/01/00
Database Release Frequency: Semi-Annually

Date of Last EDR Contact: 03/04/02
Date of Next Scheduled EDR Contact: 06/03/02

FRESNO COUNTY:

CUPA Resources List

Source: Dept. of Community Health
Telephone: 559-445-3271

Certified Unified Program Agency. CUPA's are responsible for implementing a unified hazardous materials and hazardous waste management regulatory program. The agency provides oversight of businesses that deal with hazardous materials, operate underground storage tanks or aboveground storage tanks.

Date of Government Version: 01/02/02
Database Release Frequency: Semi-Annually

Date of Last EDR Contact: 04/30/02
Date of Next Scheduled EDR Contact: 08/12/02

KERN COUNTY:

Underground Storage Tank Sites & Tanks Listing

Source: Kern County Environment Health Services Department
Telephone: 661-862-8700

Kern County Sites and Tanks Listing.

Date of Government Version: 03/01/02
Database Release Frequency: Quarterly

Date of Last EDR Contact: 03/04/02
Date of Next Scheduled EDR Contact: 06/03/02

GOVERNMENT RECORDS SEARCHED / DATA CURRENCY TRACKING

LOS ANGELES COUNTY:

List of Solid Waste Facilities

Source: La County Department of Public Works
Telephone: 818-458-5185

Date of Government Version: 11/09/99
Database Release Frequency: Varies

Date of Last EDR Contact: 05/20/02
Date of Next Scheduled EDR Contact: 08/19/02

City of El Segundo Underground Storage Tank

Source: City of El Segundo Fire Department
Telephone: 310-607-2239

Date of Government Version: 03/01/02
Database Release Frequency: Semi-Annually

Date of Last EDR Contact: 05/20/02
Date of Next Scheduled EDR Contact: 08/19/02

City of Long Beach Underground Storage Tank

Source: City of Long Beach Fire Department
Telephone: 562-570-2543

Date of Government Version: 10/01/99
Database Release Frequency: Annually

Date of Last EDR Contact: 02/25/02
Date of Next Scheduled EDR Contact: 05/27/02

City of Torrance Underground Storage Tank

Source: City of Torrance Fire Department
Telephone: 310-618-2973

Date of Government Version: 04/01/02
Database Release Frequency: Semi-Annually

Date of Last EDR Contact: 05/20/02
Date of Next Scheduled EDR Contact: 08/19/02

City of Los Angeles Landfills

Source: Engineering & Construction Division
Telephone: 213-473-7869

Date of Government Version: 03/01/02
Database Release Frequency: Varies

Date of Last EDR Contact: 03/18/02
Date of Next Scheduled EDR Contact: 06/17/02

HMS: Street Number List

Source: Department of Public Works
Telephone: 626-458-3517
Industrial Waste and Underground Storage Tank Sites.

Date of Government Version: 11/29/01
Database Release Frequency: Semi-Annually

Date of Last EDR Contact: 05/20/02
Date of Next Scheduled EDR Contact: 08/19/02

Site Mitigation List

Source: Community Health Services
Telephone: 323-890-7806
Industrial sites that have had some sort of spill or complaint.

Date of Government Version: 02/28/02
Database Release Frequency: Annually

Date of Last EDR Contact: 05/20/02
Date of Next Scheduled EDR Contact: 08/19/02

San Gabriel Valley Areas of Concern

Source: EPA Region 9
Telephone: 415-744-2407
San Gabriel Valley areas where VOC contamination is at or above the MCL as designated by region 9 EPA office.

Date of Government Version: 12/31/98
Database Release Frequency: No Update Planned

Date of Last EDR Contact: 06/29/99
Date of Next Scheduled EDR Contact: N/A

GOVERNMENT RECORDS SEARCHED / DATA CURRENCY TRACKING

MARIN COUNTY:

Underground Storage Tank Sites

Source: Public Works Department Waste Management
Telephone: 415-499-6647
Currently permitted USTs in Marin County.

Date of Government Version: 03/06/02
Database Release Frequency: Semi-Annually

Date of Last EDR Contact: 05/06/02
Date of Next Scheduled EDR Contact: 08/05/02

NAPA COUNTY:

Sites With Reported Contamination

Source: Napa County Department of Environmental Management
Telephone: 707-253-4269

Date of Government Version: 04/01/02
Database Release Frequency: Semi-Annually

Date of Last EDR Contact: 04/01/02
Date of Next Scheduled EDR Contact: 07/01/02

Closed and Operating Underground Storage Tank Sites

Source: Napa County Department of Environmental Management
Telephone: 707-253-4269

Date of Government Version: 04/01/02
Database Release Frequency: Annually

Date of Last EDR Contact: 04/01/02
Date of Next Scheduled EDR Contact: 07/01/02

ORANGE COUNTY:

List of Underground Storage Tank Cleanups

Source: Health Care Agency
Telephone: 714-834-3446
Orange County Underground Storage Tank Cleanups (LUST).

Date of Government Version: 11/27/01
Database Release Frequency: Quarterly

Date of Last EDR Contact: 03/12/02
Date of Next Scheduled EDR Contact: 06/10/02

List of Underground Storage Tank Facilities

Source: Health Care Agency
Telephone: 714-834-3446
Orange County Underground Storage Tank Facilities (UST).

Date of Government Version: 11/27/01
Database Release Frequency: Quarterly

Date of Last EDR Contact: 03/12/02
Date of Next Scheduled EDR Contact: 06/10/02

List of Industrial Site Cleanups

Source: Health Care Agency
Telephone: 714-834-3446
Petroleum and non-petroleum spills.

Date of Government Version: 10/24/00
Database Release Frequency: Annually

Date of Last EDR Contact: 03/12/02
Date of Next Scheduled EDR Contact: 06/10/02

PLACER COUNTY:

Master List of Facilities

Source: Placer County Health and Human Services
Telephone: 530-889-7312
List includes aboveground tanks, underground tanks and cleanup sites.

GOVERNMENT RECORDS SEARCHED / DATA CURRENCY TRACKING

Date of Government Version: 01/31/02
Database Release Frequency: Semi-Annually

Date of Last EDR Contact: 03/25/02
Date of Next Scheduled EDR Contact: 06/24/02

RIVERSIDE COUNTY:

Listing of Underground Tank Cleanup Sites

Source: Department of Public Health
Telephone: 909-358-5055
Riverside County Underground Storage Tank Cleanup Sites (LUST).

Date of Government Version: 09/05/01
Database Release Frequency: Quarterly

Date of Last EDR Contact: 04/22/02
Date of Next Scheduled EDR Contact: 07/22/02

Underground Storage Tank Tank List

Source: Health Services Agency
Telephone: 909-358-5055

Date of Government Version: 03/01/02
Database Release Frequency: Quarterly

Date of Last EDR Contact: 04/22/02
Date of Next Scheduled EDR Contact: 07/22/02

SACRAMENTO COUNTY:

CS - Contaminated Sites

Source: Sacramento County Environmental Management
Telephone: 916-875-8406

Date of Government Version: 01/15/02
Database Release Frequency: Quarterly

Date of Last EDR Contact: 05/06/02
Date of Next Scheduled EDR Contact: 08/05/02

ML - Regulatory Compliance Master List

Source: Sacramento County Environmental Management
Telephone: 916-875-8406

Any business that has hazardous materials on site - hazardous material storage sites, underground storage tanks, waste generators.

Date of Government Version: 01/15/02
Database Release Frequency: Quarterly

Date of Last EDR Contact: 05/06/02
Date of Next Scheduled EDR Contact: 08/05/02

SAN BERNARDINO COUNTY:

Hazardous Material Permits

Source: San Bernardino County Fire Department Hazardous Materials Division
Telephone: 909-387-3041

This listing includes underground storage tanks, medical waste handlers/generators, hazardous materials handlers, hazardous waste generators, and waste oil generators/handlers.

Date of Government Version: 04/03/02
Database Release Frequency: Quarterly

Date of Last EDR Contact: 03/12/02
Date of Next Scheduled EDR Contact: 06/10/02

SAN DIEGO COUNTY:

Solid Waste Facilities

Source: Department of Health Services
Telephone: 619-338-2209
San Diego County Solid Waste Facilities.

GOVERNMENT RECORDS SEARCHED / DATA CURRENCY TRACKING

Date of Government Version: 08/01/00
Database Release Frequency: Varies

Date of Last EDR Contact: 02/25/02
Date of Next Scheduled EDR Contact: 05/27/02

Hazardous Materials Management Division Database

Source: Hazardous Materials Management Division
Telephone: 619-338-2268

The database includes: HE58 - This report contains the business name, site address, business phone number, establishment 'H' permit number, type of permit, and the business status. HE17 - In addition to providing the same information provided in the HE58 listing, HE17 provides inspection dates, violations received by the establishment, hazardous waste generated, the quantity, method of storage, treatment/disposal of waste and the hauler, and information on underground storage tanks. Unauthorized Release List - Includes a summary of environmental contamination cases in San Diego County (underground tank cases, non-tank cases, groundwater contamination, and soil contamination are included.)

Date of Government Version: 03/31/02
Database Release Frequency: Quarterly

Date of Last EDR Contact: 04/09/02
Date of Next Scheduled EDR Contact: 07/08/02

SAN FRANCISCO COUNTY:

Local Oversight Facilities

Source: Department Of Public Health San Francisco County
Telephone: 415-252-3920

Date of Government Version: 03/01/02
Database Release Frequency: Quarterly

Date of Last EDR Contact: 03/12/02
Date of Next Scheduled EDR Contact: 06/10/02

Underground Storage Tank Information

Source: Department of Public Health
Telephone: 415-252-3920

Date of Government Version: 03/01/02
Database Release Frequency: Quarterly

Date of Last EDR Contact: 03/12/02
Date of Next Scheduled EDR Contact: 06/10/02

SAN MATEO COUNTY:

Fuel Leak List

Source: San Mateo County Environmental Health Services Division
Telephone: 650-363-1921

Date of Government Version: 12/06/01
Database Release Frequency: Semi-Annually

Date of Last EDR Contact: 04/29/02
Date of Next Scheduled EDR Contact: 07/29/02

Business Inventory

Source: San Mateo County Environmental Health Services Division
Telephone: 650-363-1921
List includes Hazardous Materials Business Plan, hazardous waste generators, and underground storage tanks.

Date of Government Version: 05/15/01
Database Release Frequency: Annually

Date of Last EDR Contact: 04/15/02
Date of Next Scheduled EDR Contact: 07/15/02

SANTA CLARA COUNTY:

Fuel Leak Site Activity Report

Source: Santa Clara Valley Water District
Telephone: 408-265-2600

GOVERNMENT RECORDS SEARCHED / DATA CURRENCY TRACKING

Date of Government Version: 01/03/02
Database Release Frequency: Semi-Annually

Date of Last EDR Contact: 04/01/02
Date of Next Scheduled EDR Contact: 07/01/02

Hazardous Material Facilities

Source: City of San Jose Fire Department
Telephone: 408-277-4659

Date of Government Version: 06/13/00
Database Release Frequency: Annually

Date of Last EDR Contact: 03/12/02
Date of Next Scheduled EDR Contact: 06/10/02

SOLANO COUNTY:

Leaking Underground Storage Tanks

Source: Solano County Department of Environmental Management
Telephone: 707-421-6770

Date of Government Version: 01/02/02
Database Release Frequency: Quarterly

Date of Last EDR Contact: 03/18/02
Date of Next Scheduled EDR Contact: 06/17/02

Underground Storage Tanks

Source: Solano County Department of Environmental Management
Telephone: 707-421-6770

Date of Government Version: 01/02/02
Database Release Frequency: Quarterly

Date of Last EDR Contact: 03/18/02
Date of Next Scheduled EDR Contact: 06/17/02

SONOMA COUNTY:

Leaking Underground Storage Tank Sites

Source: Department of Health Services
Telephone: 707-565-6565

Date of Government Version: 11/29/01
Database Release Frequency: Quarterly

Date of Last EDR Contact: 04/29/02
Date of Next Scheduled EDR Contact: 07/29/02

SUTTER COUNTY:

Underground Storage Tanks

Source: Sutter County Department of Agriculture
Telephone: 530-822-7500

Date of Government Version: 07/01/01
Database Release Frequency: Semi-Annually

Date of Last EDR Contact: 04/08/02
Date of Next Scheduled EDR Contact: 07/08/02

VENTURA COUNTY:

Inventory of Illegal Abandoned and Inactive Sites

Source: Environmental Health Division
Telephone: 805-654-2813
Ventura County Inventory of Closed, Illegal Abandoned, and Inactive Sites.

Date of Government Version: 04/02/01
Database Release Frequency: Annually

Date of Last EDR Contact: 02/25/02
Date of Next Scheduled EDR Contact: 05/27/02

Listing of Underground Tank Cleanup Sites

Source: Environmental Health Division
Telephone: 805-654-2813
Ventura County Underground Storage Tank Cleanup Sites (LUST).

GOVERNMENT RECORDS SEARCHED / DATA CURRENCY TRACKING

Date of Government Version: 03/12/02
Database Release Frequency: Quarterly

Date of Last EDR Contact: 03/18/02
Date of Next Scheduled EDR Contact: 06/17/02

Underground Tank Closed Sites List

Source: Environmental Health Division
Telephone: 805-654-2813

Ventura County Operating Underground Storage Tank Sites (UST)/Underground Tank Closed Sites List.

Date of Government Version: 05/24/01
Database Release Frequency: Quarterly

Date of Last EDR Contact: 04/15/02
Date of Next Scheduled EDR Contact: 07/15/02

Business Plan, Hazardous Waste Producers, and Operating Underground Tanks

Source: Ventura County Environmental Health Division
Telephone: 805-654-2813

The BWT list indicates by site address whether the Environmental Health Division has Business Plan (B), Waste Producer (W), and/or Underground Tank (T) information.

Date of Government Version: 02/19/02
Database Release Frequency: Quarterly

Date of Last EDR Contact: 03/18/02
Date of Next Scheduled EDR Contact: 06/17/02

YOLO COUNTY:

Underground Storage Tank Comprehensive Facility Report

Source: Yolo County Department of Health
Telephone: 530-666-8646

Date of Government Version: 03/01/02
Database Release Frequency: Annually

Date of Last EDR Contact: 04/22/02
Date of Next Scheduled EDR Contact: 07/22/02

California Regional Water Quality Control Board (RWQCB) LUST Records

LUST REG 1: Active Toxic Site Investigation

Source: California Regional Water Quality Control Board North Coast (1)
Telephone: 707-576-2220

Del Norte, Humboldt, Lake, Mendocino, Modoc, Siskiyou, Sonoma, Trinity counties. For more current information, please refer to the State Water Resources Control Board's LUST database.

Date of Government Version: 02/01/01
Database Release Frequency: No Update Planned

Date of Last EDR Contact: 02/25/02
Date of Next Scheduled EDR Contact: 05/27/02

LUST REG 2: Fuel Leak List

Source: California Regional Water Quality Control Board San Francisco Bay Region (2)
Telephone: 510-286-0457

Date of Government Version: 12/01/01
Database Release Frequency: Quarterly

Date of Last EDR Contact: 04/16/02
Date of Next Scheduled EDR Contact: 07/15/02

LUST REG 3: Leaking Underground Storage Tank Database

Source: California Regional Water Quality Control Board Central Coast Region (3)
Telephone: 805-549-3147

Date of Government Version: 11/19/01
Database Release Frequency: Quarterly

Date of Last EDR Contact: 05/20/02
Date of Next Scheduled EDR Contact: 08/19/02

LUST REG 4: Underground Storage Tank Leak List

Source: California Regional Water Quality Control Board Los Angeles Region (4)
Telephone: 213-266-6600

Los Angeles, Ventura counties. For more current information, please refer to the State Water Resources Control Board's LUST database.

GOVERNMENT RECORDS SEARCHED / DATA CURRENCY TRACKING

Date of Government Version: 08/09/01
Database Release Frequency: No Update Planned

Date of Last EDR Contact: 04/01/02
Date of Next Scheduled EDR Contact: 07/01/02

LUST REG 5: Leaking Underground Storage Tank Database
Source: California Regional Water Quality Control Board Central Valley Region (5)
Telephone: 916-255-3125

Date of Government Version: 01/02/02
Database Release Frequency: Quarterly

Date of Last EDR Contact: 04/12/02
Date of Next Scheduled EDR Contact: 07/08/02

LUST REG 6L: Leaking Underground Storage Tank Case Listing
Source: California Regional Water Quality Control Board Lahontan Region (6)
Telephone: 916-542-5424

For more current information, please refer to the State Water Resources Control Board's LUST database.

Date of Government Version: 01/02/02
Database Release Frequency: No Update Planned

Date of Last EDR Contact: 04/22/02
Date of Next Scheduled EDR Contact: 07/08/02

LUST REG 6V: Leaking Underground Storage Tank Case Listing
Source: California Regional Water Quality Control Board Victorville Branch Office (6)
Telephone: 760-346-7491

Date of Government Version: 01/02/02
Database Release Frequency: Quarterly

Date of Last EDR Contact: 04/08/02
Date of Next Scheduled EDR Contact: 07/08/02

LUST REG 7: Leaking Underground Storage Tank Case Listing
Source: California Regional Water Quality Control Board Colorado River Basin Region (7)
Telephone: 760-346-7491

Date of Government Version: 01/23/02
Database Release Frequency: Semi-Annually

Date of Last EDR Contact: 04/01/02
Date of Next Scheduled EDR Contact: 07/01/02

LUST REG 8: Leaking Underground Storage Tanks
Source: California Regional Water Quality Control Board Santa Ana Region (8)
Telephone: 909-782-4498

California Regional Water Quality Control Board Santa Ana Region (8). For more current information, please refer to the State Water Resources Control Board's LUST database.

Date of Government Version: 07/23/01
Database Release Frequency: No Update Planned

Date of Last EDR Contact: 05/13/02
Date of Next Scheduled EDR Contact: 08/12/02

LUST REG 9: Leaking Underground Storage Tank Report
Source: California Regional Water Quality Control Board San Diego Region (9)
Telephone: 858-467-2980

Orange, Riverside, San Diego counties. For more current information, please refer to the State Water Resources Control Board's LUST database.

Date of Government Version: 03/01/01
Database Release Frequency: No Update Planned

Date of Last EDR Contact: 04/22/02
Date of Next Scheduled EDR Contact: 07/22/02

California Regional Water Quality Control Board (RWQCB) SLIC Records

SLIC REG 1: Active Toxic Site Investigations
Source: California Regional Water Quality Control Board, North Coast Region (1)
Telephone: 707-576-2220

Date of Government Version: 02/01/01
Database Release Frequency: Semi-Annually

Date of Last EDR Contact: 03/01/02
Date of Next Scheduled EDR Contact: 05/27/02

GOVERNMENT RECORDS SEARCHED / DATA CURRENCY TRACKING

SLIC REG 2: Spills, Leaks, Investigation & Cleanup Cost Recovery Listing

Source: Regional Water Quality Control Board San Francisco Bay Region (2)

Telephone: 510-286-0457

Any contaminated site that impacts groundwater or has the potential to impact groundwater.

Date of Government Version: 12/01/01

Database Release Frequency: Quarterly

Date of Last EDR Contact: 04/16/02

Date of Next Scheduled EDR Contact: 07/15/02

SLIC REG 3: Spills, Leaks, Investigation & Cleanup Cost Recovery Listing

Source: California Regional Water Quality Control Board Central Coast Region (3)

Telephone: 805-549-3147

Any contaminated site that impacts groundwater or has the potential to impact groundwater.

Date of Government Version: 02/19/02

Database Release Frequency: Semi-Annually

Date of Last EDR Contact: 05/20/02

Date of Next Scheduled EDR Contact: 08/19/02

SLIC REG 4: Spills, Leaks, Investigation & Cleanup Cost Recovery Listing

Source: Region Water Quality Control Board Los Angeles Region (4)

Telephone: 213-576-6600

Any contaminated site that impacts groundwater or has the potential to impact groundwater.

Date of Government Version: 09/13/01

Database Release Frequency: Quarterly

Date of Last EDR Contact: 05/01/02

Date of Next Scheduled EDR Contact: 07/29/02

SLIC REG 5: Spills, Leaks, Investigation & Cleanup Cost Recovery Listing

Source: Regional Water Quality Control Board Central Valley Region (5)

Telephone: 916-855-3075

Unregulated sites that impact groundwater or have the potential to impact groundwater.

Date of Government Version: 03/31/02

Database Release Frequency: Semi-Annually

Date of Last EDR Contact: 04/12/02

Date of Next Scheduled EDR Contact: 07/08/02

SLIC REG 6V: Spills, Leaks, Investigation & Cleanup Cost Recovery Listing

Source: Regional Water Quality Control Board, Victorville Branch

Telephone: 619-241-6583

Date of Government Version: 07/19/01

Database Release Frequency: Semi-Annually

Date of Last EDR Contact: 04/08/02

Date of Next Scheduled EDR Contact: 07/08/02

SLIC REG 8: Spills, Leaks, Investigation & Cleanup Cost Recovery Listing

Source: California Region Water Quality Control Board Santa Ana Region (8)

Telephone: 909-782-3298

Date of Government Version: 07/31/01

Database Release Frequency: Semi-Annually

Date of Last EDR Contact: 04/10/02

Date of Next Scheduled EDR Contact: 07/08/02

SLIC REG 9: Spills, Leaks, Investigation & Cleanup Cost Recovery Listing

Source: California Regional Water Quality Control Board San Diego Region (9)

Telephone: 858-467-2980

Date of Government Version: 03/01/02

Database Release Frequency: Annually

Date of Last EDR Contact: 03/04/02

Date of Next Scheduled EDR Contact: 06/03/02

EDR PROPRIETARY HISTORICAL DATABASES

Former Manufactured Gas (Coal Gas) Sites: The existence and location of Coal Gas sites is provided exclusively to EDR by Real Property Scan, Inc. ©Copyright 1993 Real Property Scan, Inc. For a technical description of the types of hazards which may be found at such sites, contact your EDR customer service representative.

Disclaimer Provided by Real Property Scan, Inc.

The information contained in this report has predominantly been obtained from publicly available sources produced by entities other than Real Property Scan. While reasonable steps have been taken to insure the accuracy of this report, Real Property Scan does not guarantee the accuracy of this report. Any liability on the part of Real Property Scan is strictly limited to a refund of the amount paid. No claim is made for the actual existence of toxins at any site. This report does not constitute a legal opinion.

GOVERNMENT RECORDS SEARCHED / DATA CURRENCY TRACKING

OTHER DATABASE(S)

Depending on the geographic area covered by this report, the data provided in these specialty databases may or may not be complete. For example, the existence of wetlands information data in a specific report does not mean that all wetlands in the area covered by the report are included. Moreover, the absence of any reported wetlands information does not necessarily mean that wetlands do not exist in the area covered by the report.

Oil/Gas Pipelines/Electrical Transmission Lines: This data was obtained by EDR from the USGS in 1994. It is referred to by USGS as GeoData Digital Line Graphs from 1:100,000-Scale Maps. It was extracted from the transportation category including some oil, but primarily gas pipelines and electrical transmission lines.

Sensitive Receptors: There are individuals deemed sensitive receptors due to their fragile immune systems and special sensitivity to environmental discharges. These sensitive receptors typically include the elderly, the sick, and children. While the location of all sensitive receptors cannot be determined, EDR indicates those buildings and facilities - schools, daycares, hospitals, medical centers, and nursing homes - where individuals who are sensitive receptors are likely to be located.

Flood Zone Data: This data, available in select counties across the country, was obtained by EDR in 1999 from the Federal Emergency Management Agency (FEMA). Data depicts 100-year and 500-year flood zones as defined by FEMA.

NWI: National Wetlands Inventory. This data, available in select counties across the country, was obtained by EDR in 1999 from the U.S. Fish and Wildlife Service.

STREET AND ADDRESS INFORMATION

© 2001 Geographic Data Technology, Inc., Rel. 07/2001. This product contains proprietary and confidential property of Geographic Data Technology, Inc. Unauthorized use, including copying for other than testing and standard backup procedures, of this product is expressly prohibited.

Thank you for your business.
Please contact EDR at 1-800-352-0050
with any questions or comments.

Disclaimer

This Report contains information obtained from a variety of public sources and EDR makes no representation or warranty regarding the accuracy, reliability, quality, or completeness of said information or the information contained in this report. The customer shall assume full responsibility for the use of this report.

No warranty of merchantability or of fitness for a particular purpose, expressed or implied, shall apply and EDR specifically disclaims the making of such warranties. In no event shall EDR be liable to anyone for special, incidental, consequential or exemplary damages.